

Southern Gateway Project



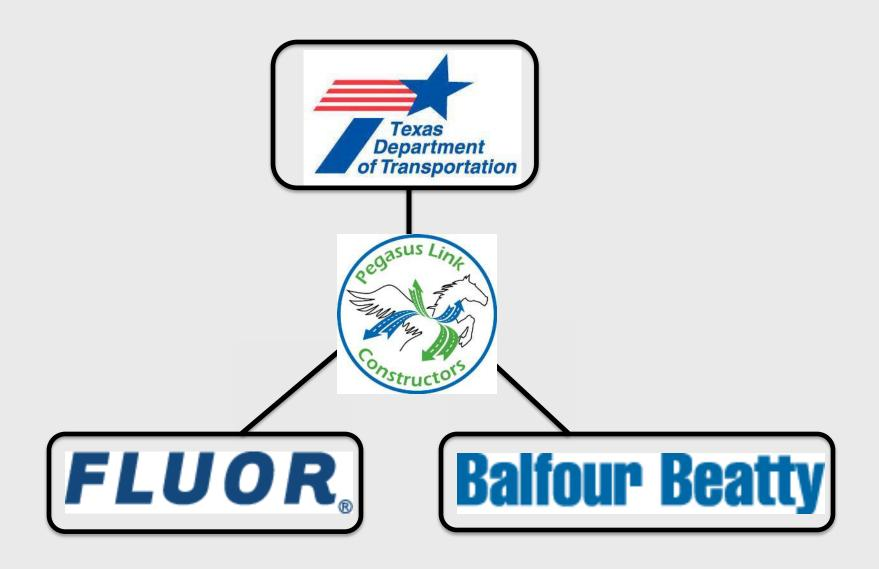
Community Meeting

THE SOUTHERN GATEWAY PROJECT

Tuesday, April 3, 2018
Yvonne A. Ewell Townview Magnet High School

Today's Presentation

- 1 Project Team (WHO)
- Purpose & Background (WHY)
- Project Overview (WHAT)
- 4 Roadway Improvements
- 5 Project Schedule (WHEN)
- 6 Communications Tools (HOW to stay informed)
- 7 Open Floor / Questions to Project Staff



Third Party Coordination

- City of Dallas
- Dallas County
- Utility Companies
- Dallas Area Rapid Transit
- Area Businesses
- Area Residents
- Community Organizations
- Local Government Entities



Need for Roadway Improvements



- Highways & bridge structures were built in the 50's
- Aging Pavement



Need for Roadway Improvements



- Growing congestion due to increasing populations and usage
- Approx. 218,000 vehicles per day

The Southern Gateway Project Objectives / Purpose

- Address major issues along roadway
- Congestion relief
- Increase traffic capacity
- Replace aging pavement
- Widen roadways
- Improve safety, access and traffic flow



Project Overview

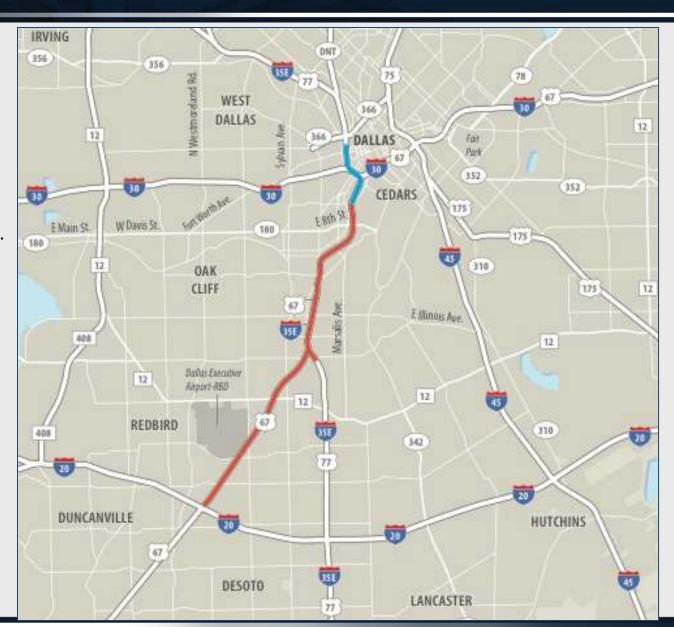
- Project Cost: \$666M
- Design-Build (Method to Deliver Construction)
- Timeframe for Construction: 2018-2021
- Non-tolled





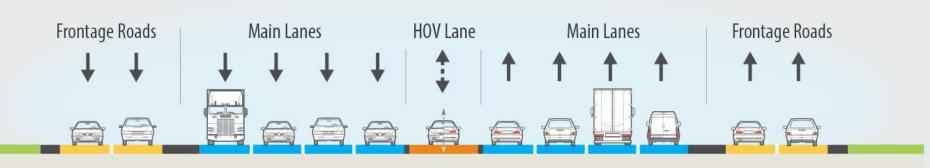
Project Limits

- Total Project Length: 11-miles
- Project is broken up into two segments
- Segment 1 limits:
 I-35E from Colorado Blvd.
 to the I-35E/U.S. 67 Split
- Segment 2 limits:U.S. 67 from the I-35E/U.S. 67 Split to I-20

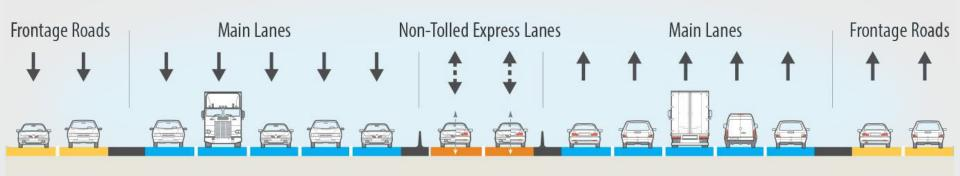


Segment 1 – Existing Lanes vs. Proposed Lanes

EXISTING I-35E: US 67 TO COLORADO BLVD.



PROPOSED I-35E: US 67 TO COLORADO BLVD.

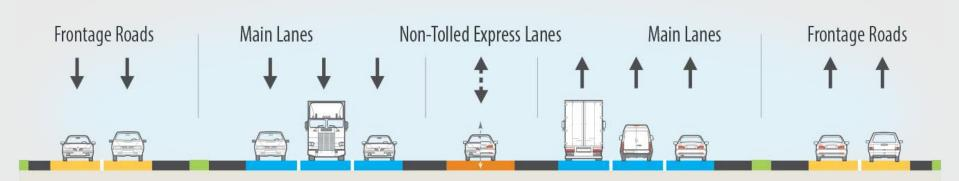


Segment 2 – Existing Lanes vs. Proposed Lanes

EXISTING US 67: I-20 TO I-35E



PROPOSED US 67: I-20 TO I-35E



HOV Lanes Construction

- Long-Term Closure: Started March 30
- Lasts entire project duration (will re-open late 2021)

Existing: "HOV Lanes"

- Serves only high-occupancy vehicles
- Along I-35E only 1 Lane
- Along U.S. 67 only 1 Direction
- 3 Access locations:
 - ➤ Reunion Boulevard (I-35E)
 - ➤ Ledbetter Dr. (U.S. 67)
 - > Kiest Blvd. (I-35E)

Proposed: "Non-Tolled Managed Express Lanes"

- Will serve all vehicles
- Managed Express Lanes Operation
- Reversible
- Along I-35E Express Lanes will have
 2 lanes and reversible
- Along U.S. 67 Express Lane will have
 1 lane and reversible
- New entrance and exit points

- Moving Barriers
- Add reversible gates
- Build new entrance & exit locations
- Repave lanes
- Add additional lane on I-35E HOV
- New signage / striping

Other Construction

- Utility relocations
- I-35E main lane reconstruction and repaving
- Building new lanes along both I-35E & U.S. 67
- Reconstruction of Overpasses
- Local enhancements Deck Plaza structure (managed by City of Dallas)
- Add Bike and Pedestrian Access on cross streets
- Soundwall Construction





Project Timeline

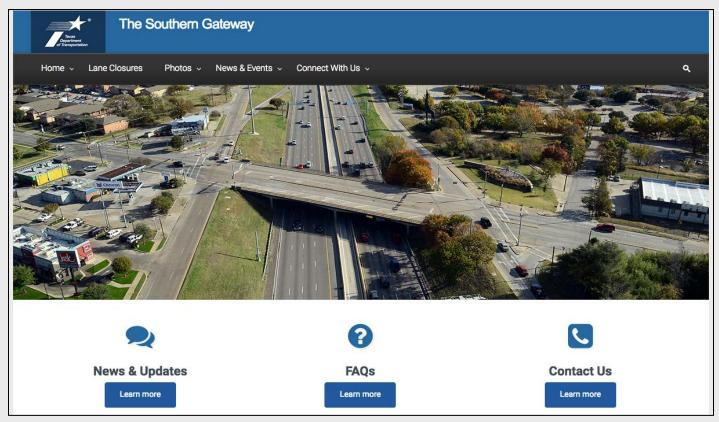
- Fall 2017 Project Design Commenced
- Winter 2018 Project Groundbreaking
- Spring 2018 Long Term Closure of HOV
- Summer 2018 Reconstruction of overpasses along the corridor
- Fall 2018-2020 Series of traffic shifts along I-35E and US
 67
- Late 2021 Full project completion

Connect with Us!

Project Website: www.thesoutherngateway.org



Email: info@thesoutherngateway.org



Connect with Us!



Sign up to receive Text Alerts

Text "The Southern Gateway" to 31996



Like Us on Facebook

Search for our page name: The Southern Gateway



Follow Us on Twitter

@DriveTSG



Call our Hotline

(214) 349-6493



Visit our Project Storefront

160 Continental Ave. Dallas, TX 75207



Presentation Information Dianne Tordillo

Public Involvement Manager

Email: dtordillo@kstrategies.com

OPEN FLOOR & QUESTIONS FOR PROJECT STAFF