

Texas Freight Advisory Committee Meeting Texas Properties of Transportation of Transportation

AllianceTexas- Circle T Ranch

Agenda

Time	Торіс	Speaker							
8:00 – 8:15 a.m.	m. Welcome and Introductions								
	Judge Ed Emmett The	Commissioner Caroline Mays							



Judge Ed Emmett Fellow in Energy & Transportation Policy, Rice University's Baker Institute for Public Policy, TxFAC Chair



Honorable
Jill Dutton
Texas House of
Representatives,
District 2



Commissioner Alvin New Texas Transportation Commission



Caroline Mays, AICP Director of Planning and Modal Programs, TXDOT

8:15 – 8:40 a.m.	Host's Welcome and Updates from Hillwood	Russell Laughlin, Executive Vice President of Strategic Development and Innovation, Hillwood			
8:40 – 9:20 a.m.	Amazon and the Transportation Network, Scaling and Sustainability	Jeff Cleland , Senior Manager, Public Policy, State and Loca Transportation, Amazon			
9:20 – 9:40 a.m.	Updates from the South Dallas Inland Port	Laura C. Freeland, Executive Director, South Dallas Inland Port			
9:40 – 10:00 a.m.	Railway and Road Grade Separation Funding	Lindsay Mullins, BNSF			
10:00 – 10:15 a.m.	Break & Networking				
10:15 – 10:50 a.m.	10-Year Truck Parking Plan	Brent Johnson, Roadside Facilities Section Director, TxDOT			
10:50 – 11:20 a.m.	Southeast and Far West Truck Parking Action Plans	Kale Driemeier, Freight Planner, TxDOT Jeremy Upchurch, HNTB			
11:20 – 11:50 a.m.	Roundtable Updates from TxFAC Members	TxFAC members			
11:50 – 12:00 noon	Final Remarks	Judge Ed Emmett			
12:00 noon	Adjourn				



#EndTheStreakTX

End the streak of daily deaths on Texas roadways.











Safety Minute: Driving During Severe Weather

- **Listen to information about road conditions**: Listen to local weather radio during travel to stay informed of any area road closures or accidents.
- Stay in the middle lane: Flooding is less likely in the middle lane.
- Slow down and avoid hard braking and sharp or quick turns: Driving slower and lightly braking can help you avoid hydroplaning.
- **Increase following distance**: Leave space between your car and the one in front of you in case you need to come to a sudden stop or the rain impacts your braking ability.
- Avoid flooded areas: Turn around and don't drive through high water or deep puddles.
- **Be aware of windy spots**: Pay attention to large trucks that are especially prone to veering in windy conditions. You should also beware of spots where winds are typically strongest, like bridges, overpasses, and wide-open areas.
- Watch out for debris: Wind gusts can blow debris onto the road or your vehicle.
- **Pull over if needed**: Never drive beyond the limits of visibility and find a safe spot off the road to pull over as needed.
- **Plan ahead**: Check the weather reports and share your route plans with someone.





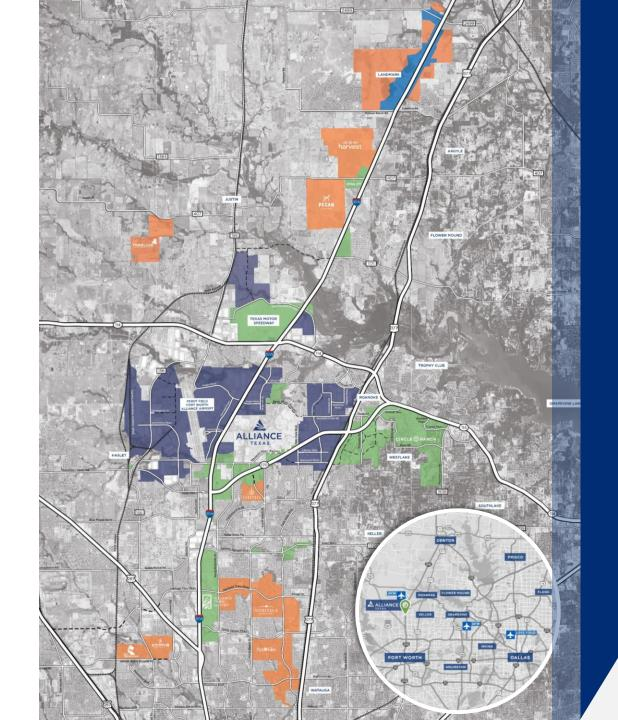


27,000-acre master-planned, mixed-use development

\$120 billion economic impact \$15 billion invested 58 million SF developed

575 corporate residents 85 top-ranked companies 66,000+ direct jobs generated

Population of over 2 million within 20 miles of AllianceTexas



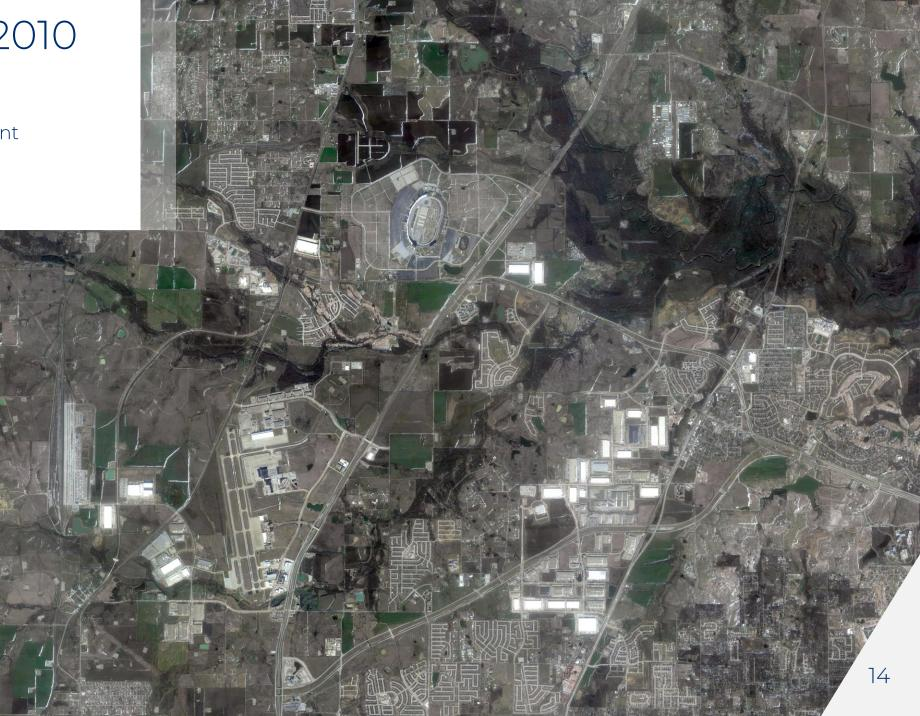
Corporate Residents /

AllianceTexas has attracted some of the world's most globally recognized brands, across an array of industries, with its pioneering spirit and entrepreneurial mindset.

MANUFACTURING/ ASSEMBLY	AUTOMOTIVE	AEROSPACE/ AVIATION	FINANCIAL SERVICES	LOGISTICS	E-COMMERCE/ TECHNOLOGY	PHARMACEUTICAL/ HEALTHCARE	CONSUMER GOODS/SERVICES
BEHR	AMERICAN TIRE DISTRIBUTORS*	amazon	<i>charles</i> schwab	BNSF	amazon	American Specialty Health	IIIBRINKS
BMSC	B RIDGESTONE	ASPIRE MRO	Deloitte.	CEVA		M AmerisourceBergen	Callaway
CAROLINA SEMERACE CROUNTED	Ford	ATAC A Teatron Company		CLEVON	S AT&T		Cargill
Campainte	<u>GM</u>	AIRCRATT COMPANY	Fidelity	DB SCHENKER	Foolsy	Cardinal Health	Coca Cola
HERITAGE ANORDE BANG			Mercedes-Benz	EXEL	Feces Supply Chain	CookChildren's. Health Care System	Seneral Mills
ⓑ LG Electronics	HYUNDAI	WISTEN .	Financial Services	Fed Ex.	∞ Meta	en⊘vis	®Kiewit
MP MATERIALS		Fed Ex. Gulfstream		≉ Gatik		♣ GALDERMA	KRAFT
Premium Waters, Inc. bottled water solutions		GRIDIRON AIR		□ ConGlobal	⊙ TARGET	✓HENRY SCHEIN®	Nestle samsung
RECARO		ΜΛΝΝΛ		NFI	Jia	Medical City Alliance	Southwire
S & B Industries		MTU Acro Engines OAI->>		Ryder Logistics & Transportation Solutions Worldwide	TEXAS INSTRUMENTS	Texas Health Harris Methodist Hospital*	StanleyBlack&Decker
SCHLUTER		Omni 14i International		ups	Walmart >	Walgreens	

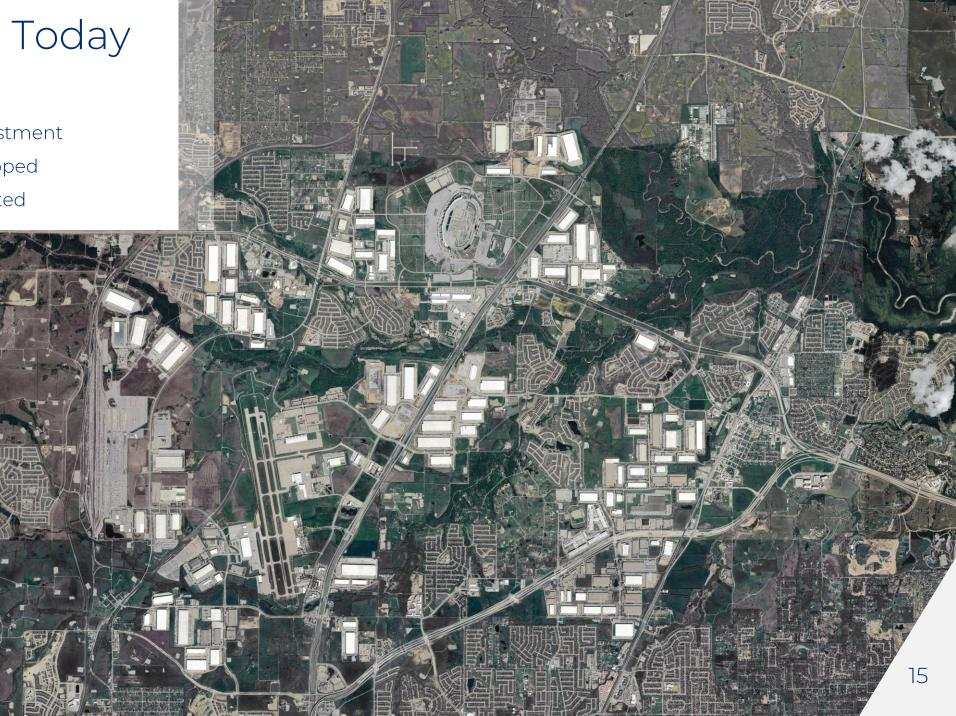
AllianceTexas 2010

- \$38.5B Economic Impact
- \$7.3B Total Capital Investment
- 31M Square Feet Developed
- 28,300 Direct Jobs Created



AllianceTexas Today

- \$120B Economic Impact
- \$15.3B Total Capital Investment
- 58M Square Feet Developed
- 66,000 Direct Jobs Created



Strategic Location



Seaport



Highway

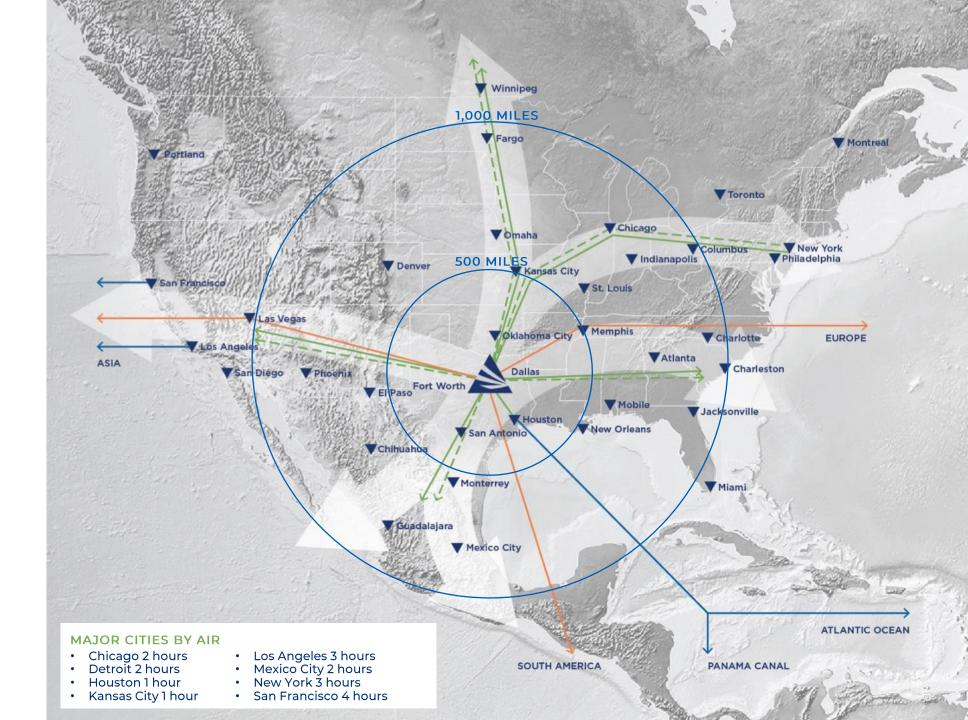


Railway



Air





Perot Field Fort Worth Alliance Airport

- World's first industrial airport
- FAA Part 139, Class IV
- #19 Cargo Airport in U.S., moving 2.5B lbs of cargo in 2022
- Two parallel 11,000 ft, instrument runways with ILS CAT III approach
- FAA Air Traffic Control Tower 24/7/365
- Award-winning operating service team,
 Alliance Aviation Services





AllianceTexas MOBILITY INNOVATION ZONE

Innovation from the ground up

AllianceTexas is home to the Mobility Innovation Zone (MIZ), an unparalleled **ecosystem** with comprehensive **supply chain capabilities**.

The MIZ environment provides mobility innovators with the infrastructure and strategic partnerships to **scale and commercialize** new technologies and propel transformational mobility solutions.

That combination works to connect people, places and ideas that push innovation in surface and air mobility forward.



Powerful Partnerships Pushing Mobility Forward

Convening the world's top visionaries focused on the commercialization of advanced mobility technology throughout the supply chain, the MIZ offers a premier ecosystem to form partnerships, implement innovations, and work directly with policymakers on informed regulation for emerging mobility solutions.



CLEVON

































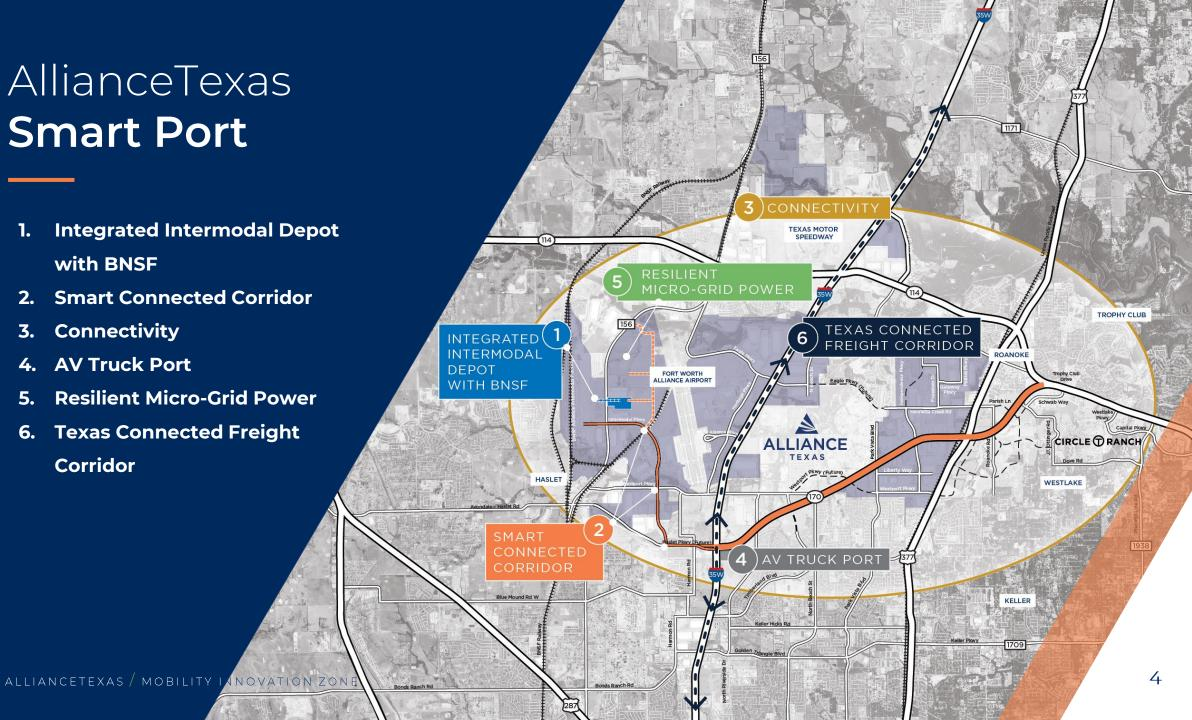




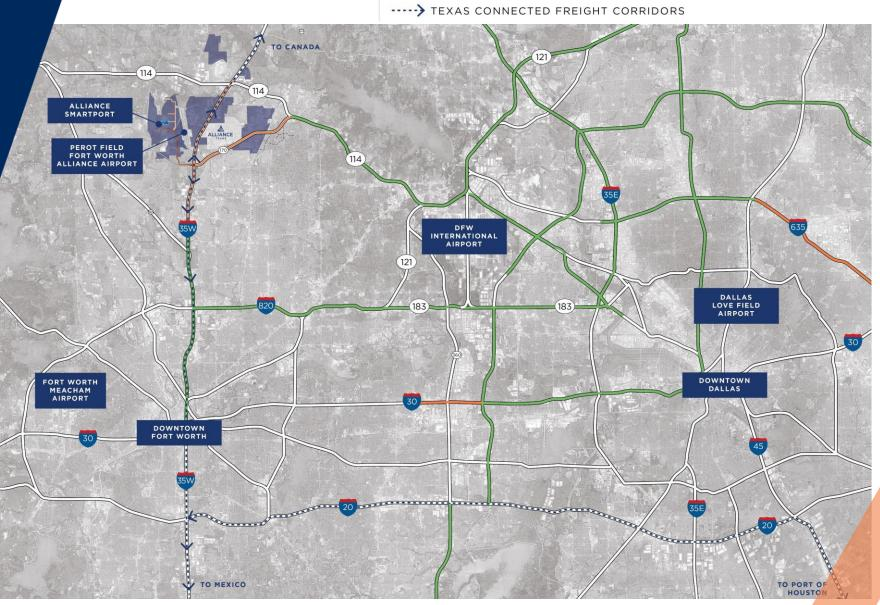


Integrated Intermodal Depot with BNSF

- 2. Smart Connected Corridor
- Connectivity
- 4. AV Truck Port
- **Resilient Micro-Grid Power**
- **Texas Connected Freight** Corridor



DFW
Technology
Corridor
Network



LEGEND

EXISTING TECHNOLOGY ENABLED CORRIDOR

FUTURE TECHNOLOGY ENABLED CORRIDOR - UNDER CONSTRUCTION





TODAY'S DISCUSSION:

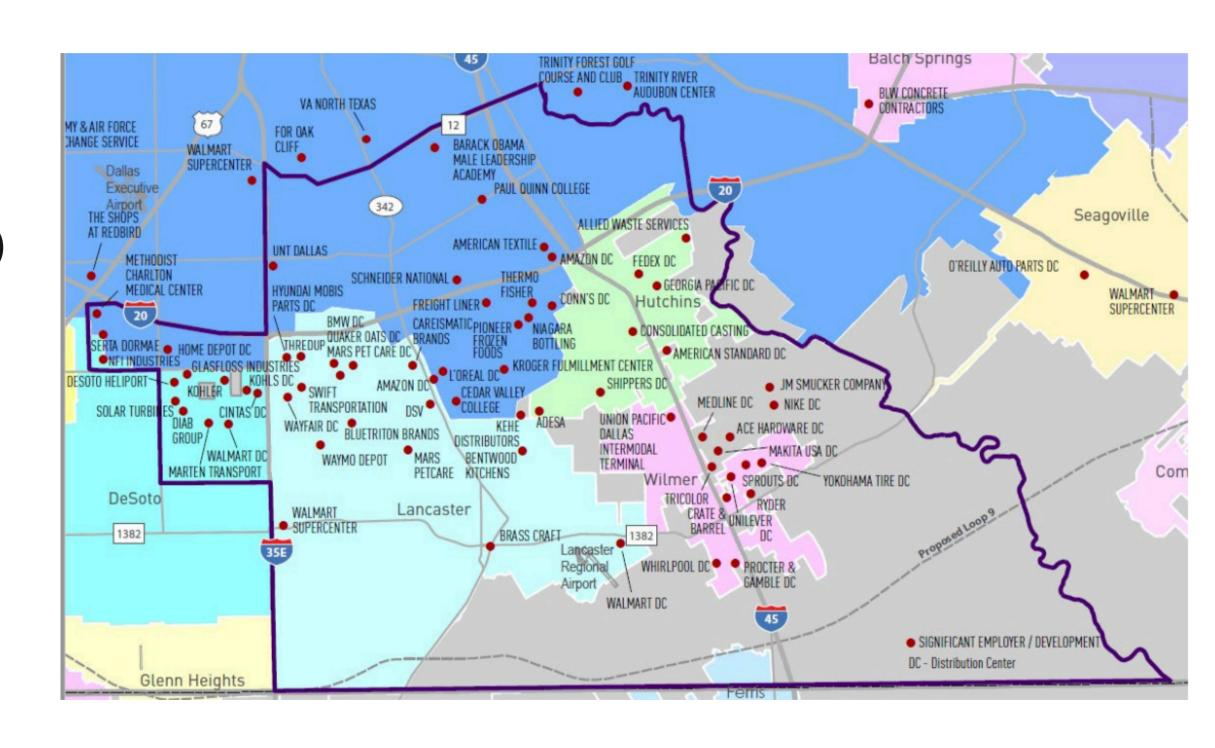
INNOVATIONS, DEVELOPMENT & IMPACT

IN THE DALLAS COUNTY INLAND PORT REGION AND NATION



WHAT MAKES THIS AN INLAND, PORT?

- Three Interstates 1-20, 1-45, 1-35
- Union Pacific Intermodal Terminal





Dallas-Fort Worth Region's National and International Truck Freight Connectivity



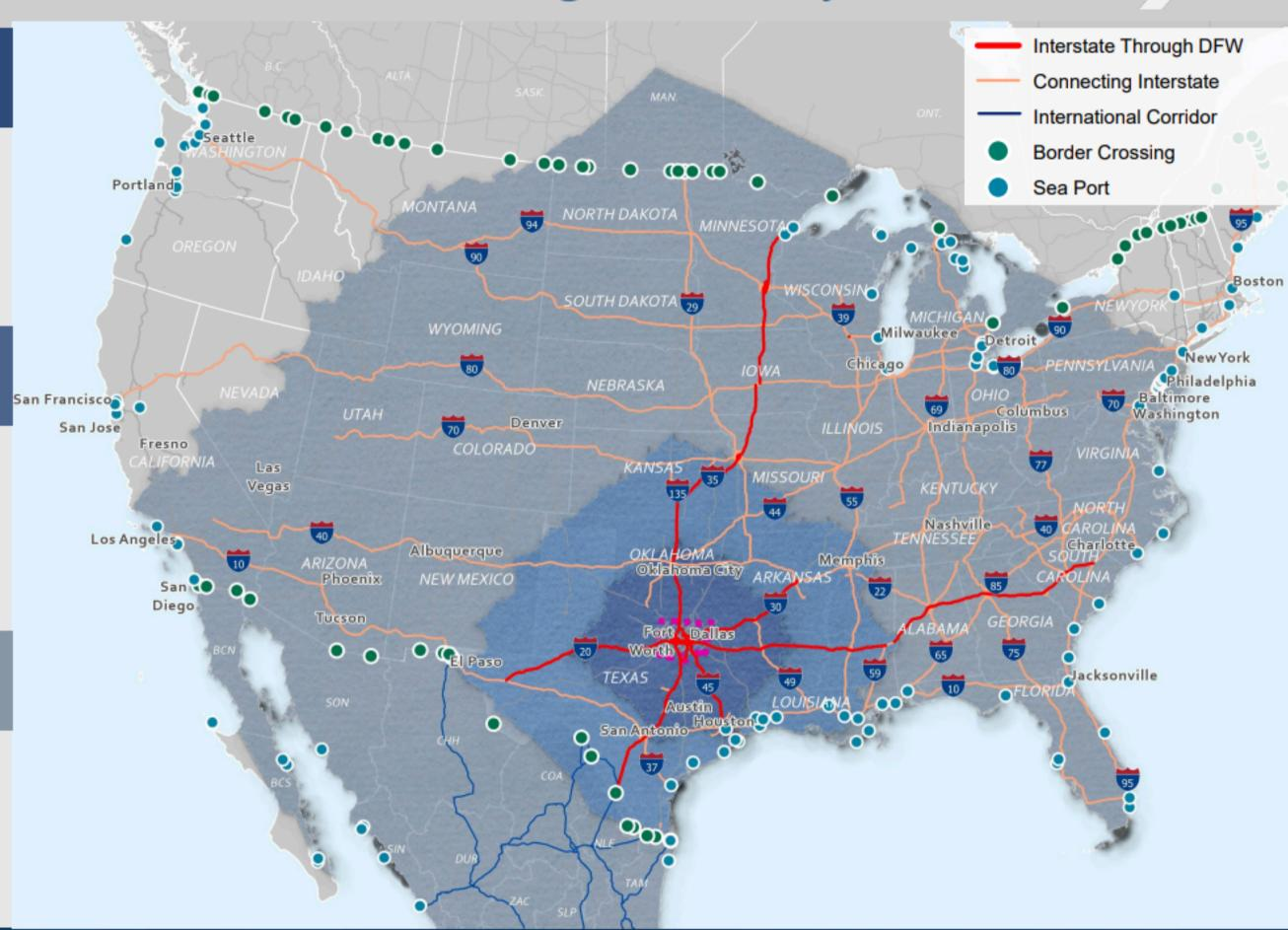
5 major metro areas 4 states



Metro areas in 5 states 12 truck border crossings 16 container port terminals



77% of US Urbanized Areas29 Mexican States3 Canadian Provinces





I'm excited about the future of the Inland Port because of the potential growth factor that will occur. People being connected to communities and exploring economic development while not having to worry about how to get to their job.

Betty Gooden-Davis, Mayor Pro Tem, City of Lancaster







In 2021, businesses and industries in the Inland Port area generated:









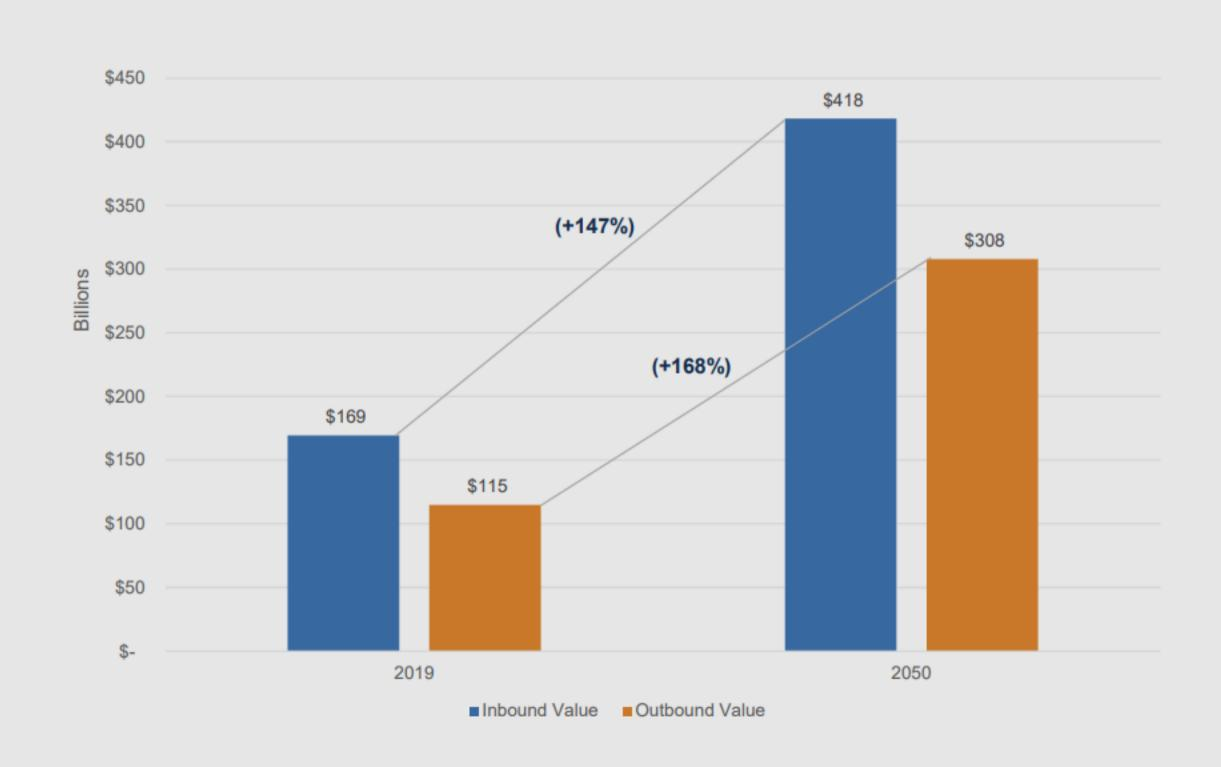
Growth Potential of the Southern Dallas Inland Port Area



The Inland Port area employs over **30,000**

30% of employers are in manufacturing and 52% in distribution

The value of Dallas
County inbound and
outbound commodity
flows is expected to grow
by \$248B and \$193B,
respectively







Pathways to **Properity**



Higher Wage Jobs



Partnerships



Overall Tax Base Increases

DALLAS COUNTY INLAND PORT

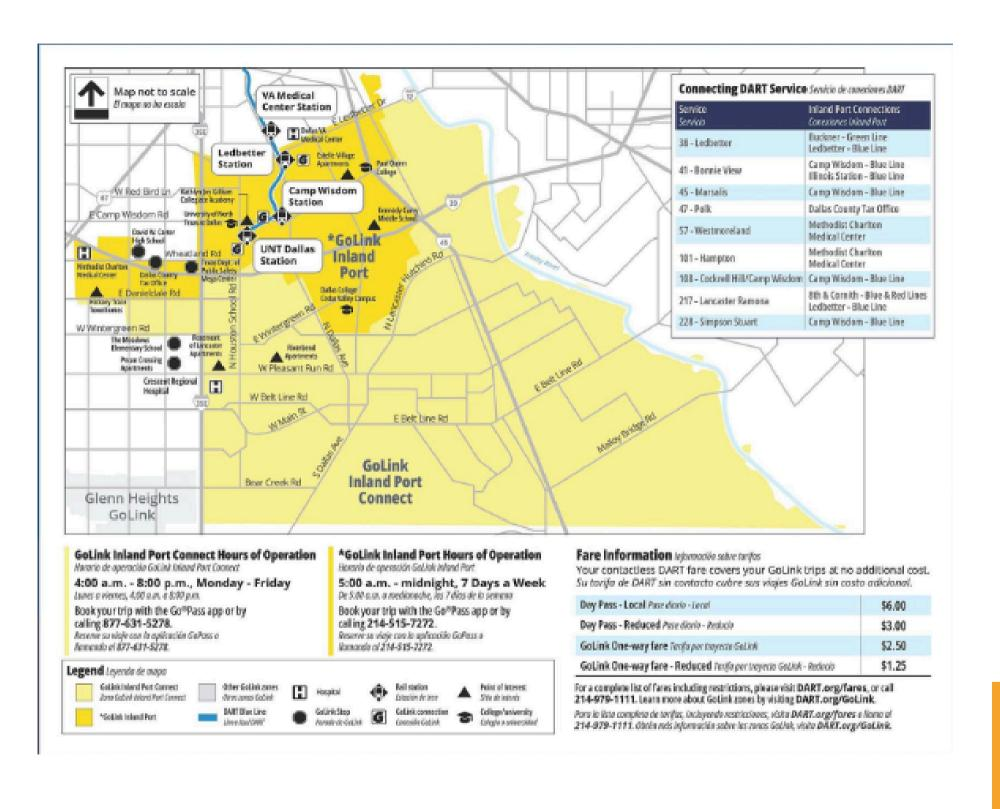
UNIQUE QUALITES

















CURRENT INFASTRUCTURE PROJECTS

- 2012 Southern Dallas County Infrastructure Analysis
- 2021 \$12.8M RAISE grant
- 2024 \$25M RAISE grant for road expansion
- DCIP Flood Protection Planning Study
- Loop 9





Regionwide Entity Advocating for the Development of the Inland Port

Coordinate Marketing, Infrastructure Development and General Welfare of the Port as a Region

IDENTIFYING INVESTMENT OPPORTUNITIES

ATTRACTING PARTNERS TO INVEST IN THE INLAND PORT

- Urban Air Mobility (UAM),
 e.g., eVertiSKY
- Clean fuel vendors, e.g., electric/hydrogen trucks, electric charging grids
- Universities and Community Partners: SMU, UNT, Child Poverty Action Lab, Environmental Defense Fund

REGIONAL GRANT AWARDS THAT IMPACT THE INLAND PORT

- NSF planning grant awarded, next phase is to apply for Stage 2 grant
- NCTCOG received \$70M
 to build Texas Triangle
 network of hydrogen
 fueling stations, including
 Inland Port location

GRANT APPLICATIONS SPECIFIC TO THE REGION

- SMART Grant to implement UAM
- Clean Ports grant to monitor truck emissions and engage with community



HOWWILLYOU BE INVOLVED?







Break



10-Year Truck Parking Plan





Table of Contents

- | Background and Context
- | Safety Rest Area Information
- | Initial 10-Year Implementation Plan
- | Crash Data Analysis
- | Aging Facilities
- | Initial 10-Year Implementation Plan
- | Evolved 10-Year Implementation Plan
- | Statewide Truck Parking Safety Rest Area Solution
- | Statewide Truck Parking Truck Parking Only Solution

- | Statewide Truck Parking Truck Parking Only Solution
- | Statewide Truck Parking Truck Parking Expansion Solution
- 14 | Parking Space Analysis
- 15 | Captions
- | Questions

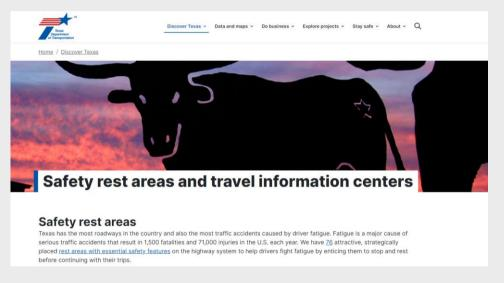


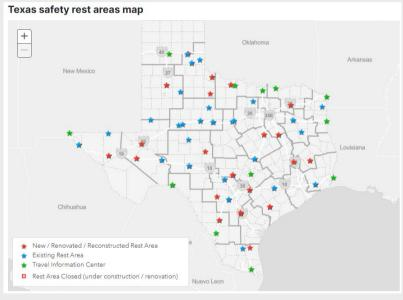
Background and Context

- The State of Texas has 76 Safety Rest Areas providing a SAFE place to stop for the traveling public.
- Safety Rest Areas are found in 24 of the 25 TxDOT Districts.
- The Safety Rest Area program has and continues to prioritize preventing fatigued-related accidents and fatalities.
- Recently starting in FY24, the Safety Rest Area program was allotted a yearly budget to support this effort.



Safety Rest Area Information





www.TxDOT.gov

https://www.txdot.gov/discover/rest-areas-travel-information-centers.html

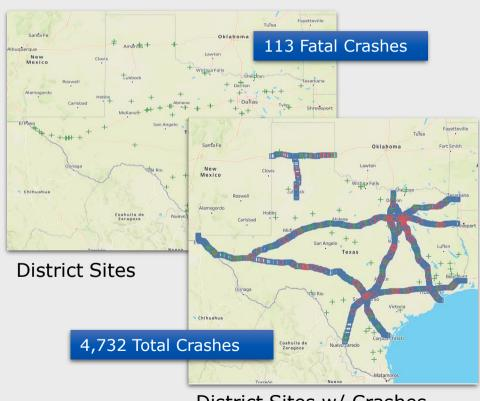


Initial 10-Year Implementation Plan

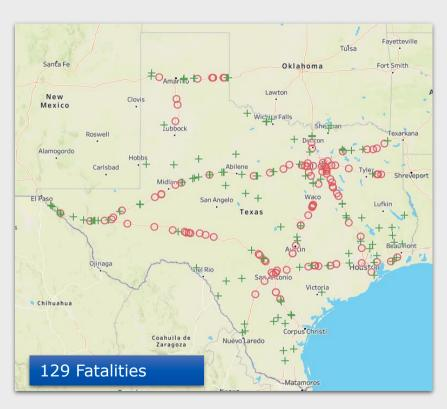
- The initial 10-Year Implementation Plan was based around improving the current Safety Rest Area program.
- Our group continuously reviews specific metrics to determine where SRAs should be located:
 - Fatigued-related accident and fatality data
 - Average Annual Daily Traffic
 - Distance to/from large cities
 - Distance between SRAs
 - Age of existing facilities
- We anticipated providing an increase of approximately 700 new parking spaces.



Crash Data Analysis



District Sites w/ Crashes



District Sites w/ Fatigued Related **Fatalities**



Aging Facilities



El Paso 1966

Wise 1970

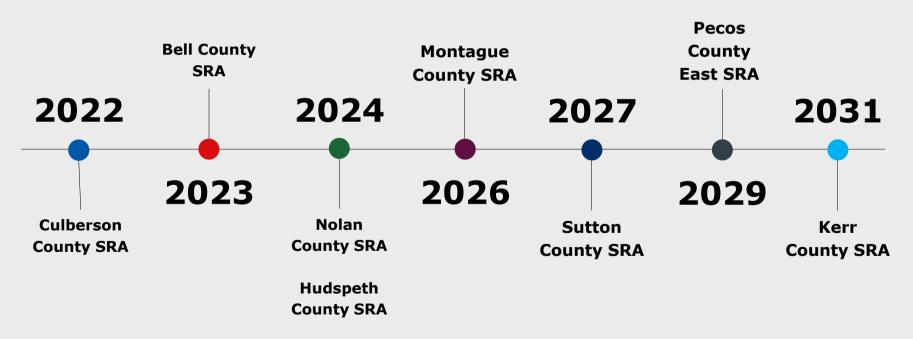


Sutton 1979

11/12/2014 11:12



Initial 10-Year Implementation Plan





Evolved 10-Year Implementation Plan

- 2020 Statewide Truck Parking Study
- 4-Year District Pavement Plans
- Identifying all available funding sources and allocating systematically
- Continuing evolution
- This new implementation plan estimates adding approximately 2,400 parking spaces.
- Project types include Safety Rest Areas, Truck Parking Only, & Truck Parking Expansion



Statewide Truck Parking – Safety Rest Area Solution

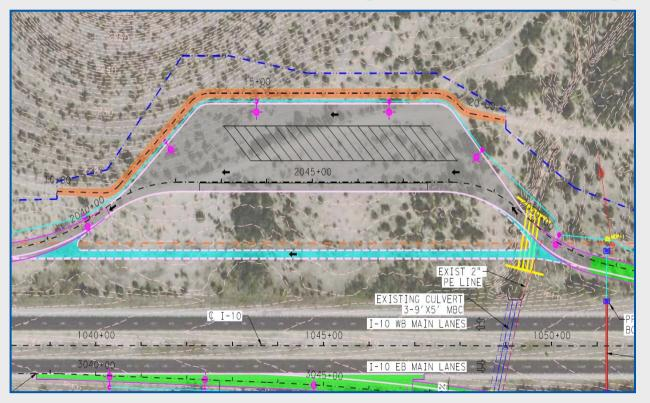


Nolan County SRA

- Abilene District -
- 50 truck parking spots per direction



Statewide Truck Parking – Truck Parking Only Solution



Crockett County

- San Angelo District– IH10
- 20 truck parking spots per direction
- Provide for future SRA




Statewide Truck Parking – Truck Parking Only Solution





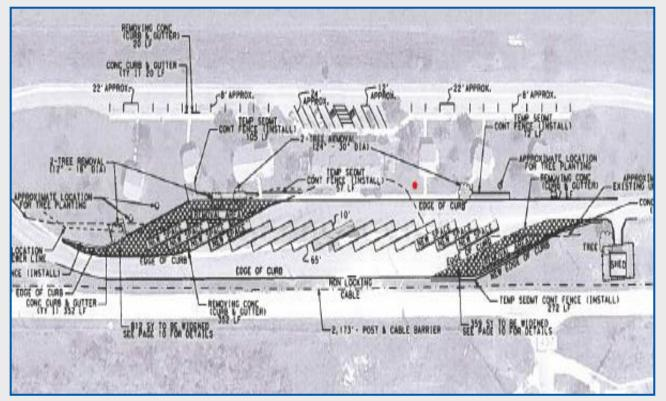
US 69 - Hunt County



IH 30 & US 67 – Hopkins County



Statewide Truck Parking - Truck Parking Expansion Solution



Live Oak County SRA

- Corpus Christi
 District IH37
- 12 truck parking spots added total



Truck Parking Analysis

Current Available Truck Parking Spaces – 1,409

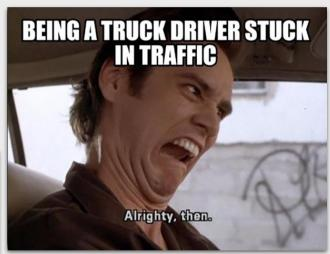


Expected Available Truck Parking Spaces – 3,892











Questions?

Brent Johnson, P.E.

TxDOT MNT Division
Roadside Facilities Section Director
Brent.Johnson@txdot.gov
Phone: (512) 751-0072

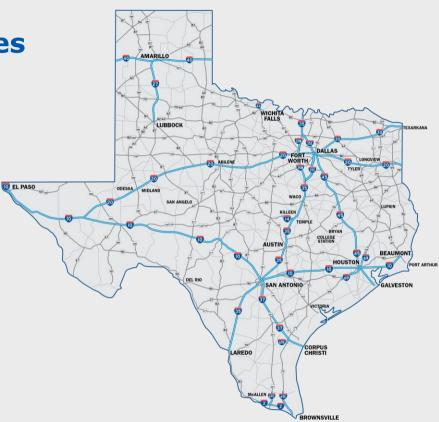


Member Updates





Individual Member Updates





Future Meetings and **Final Remarks**



