

Words Matter: Getting the Most from GIS Contract Deliverables

2023 PEPS Conference

Jenn Lash, PMP



Presentation Topics



- How does GIS impact TxDOT?
- Engineering Contracts & Category 1.9.1 Overview
- Vision for Statewide GIS Standards
- Why Words Matter
- Ensuring Quality
 - Conclusion

How Does GIS Impact TxDOT

And why do we care about standards?

Geographic Information Systems & Data

- TxDOT has many systems that share information in a geographic location
- All work that we do at the agency happens "at a location"
- Hundreds of contracts include GIS components
 - Surveys
 - ➤ Asset Inventory Collections
- We are lacking standard deliverables structures and enforcement



Engineering Contracts

Overview of Category 1.9.1

PEPS Category 1.9.1 Geographic Information System (GIS) and Data Analysis



This category includes:

- Services in the creation of cartographic product and visualizations
- Geospatial analysis and geoprocessing, data analysis, metadata/documentation
- Geospatial database creation, organization, and maintenance
- Production of cartographic elements and data to be used in various reports and presentations

Databases and visualizations produced under this category must meet TxDOT and industry standards and be organized in a manner that can be easily utilized and understood.

TxDOT GIS Deliverable Standard

• The firm must employ one individual with a <u>minimum of five years of experience in Geographic Information Systems</u> with demonstrated experience using Geographic Information System software to gather, manage, and analyze data and relate it to spatial locations.

Vision for TxDOT

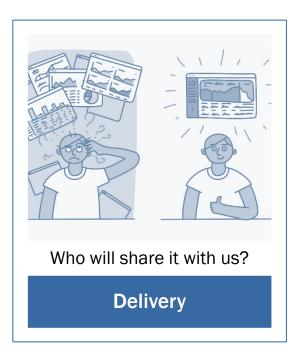
Standard GIS Deliverables

Standard GIS Deliverables









Standards GIS Deliverables: Schema



 The collected information that will assure our data can come together for integration into our existing data systems



Important Geographic Components in Schema

- ✓ Coordinate Systems (NAD83, State Plane)
- ✓ Field Names (Interstate Highway 35, IH35, I-35)
- ✓ Measurement Units (Feet vs Meter)
- ✓ Application Files (GIS, CAD, Imagery Files)

Standards GIS Deliverables: Format



How our contracted requests are put together as deliverable products

Types of Deliverable Reviews & File Types Preferred



- District & Division Leadership
 - PDF: Map and Supporting Design Info
 - Excel Spreadsheet: Quantity Estimates
 - KML Google Earth File: Survey Stationing Points



- District/Division Databases & Analyst
 - CAD Bentley Design Files DGN, TIN, Land XML
 - GIS Esri ArcPro Project Files
 - Esri File Geodatabases
 - Trimble Job XML Files

Standards GIS Deliverables: Delivery

11

 The method our final deliverable document is transitioned from our vendor to TxDOT



Ways to Deliver Products to TxDOT

- Traditional Document Sharing
 - Physical Dropoff with External Storage
 - USB/External Hard Drive Where do they go?
 - What if someone retires?
 - Docushare
- Digital Deliverable
 - Esri ArcGIS Online Map & Web Applications
 - > Esri Field Applications
 - Esri Feature Services
 - > TxDOT SharePoint

Why Words Matter

Contract Language & Defined Requirements

Contract Language for Better Deliverables





Attachment C

- GIS Deliverables intended to be loaded into enterprise datasets (e.g., ROWIS, RULIS) should be in the standard format and schema for those systems.
 - This needs to be very clear in the contract and all work authorizations that result in a GIS deliverable.
- Contracts resulting in unique or custom GIS deliverables should define the expectation of the schema and structure and include the GIS Deliverables Guideline <u>as a Service Provided by the</u> <u>State</u>.
- Geographic Information Management Section Support
 - The Statewide Data and Applications team can assist with language and requirements for custom deliverables.




13

Ensuring Quality

Project Managers Call to Action

Ensuring Quality – It Takes a Team

- Awareness Create an awareness for geospatial data deliverables and what is needed and why
- 2. Know Your Team Reach out and often for assistance in deciphering the geospatial world
- 3. Adopt a Process Add a stop and review step into your deliverables process with your vendor

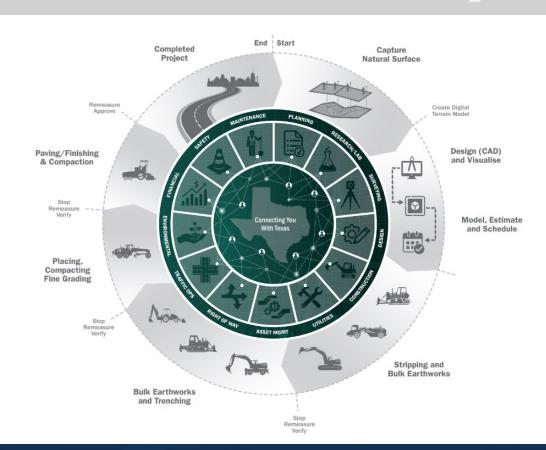


Conclusion

Looking Ahead to an Integrated TxDOT

Connecting You With Texas

- TxDOT is an inherently spatial organization
- A new GIS category was created to guide TxDOT contractors and consultants
- Quality spatial deliverables provide an opportunity for larger data integration initiatives
- Project Managers hold the keys to ensuring deliverable standards are met
- When in doubt ask! We are here to help



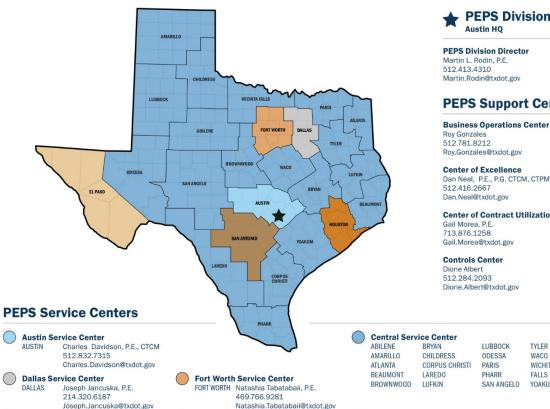
El Paso Service Center

Jaime Perales, P.F., CFM

Jaime.Perales@txdot.gov

915.790.4231

PEPS PROFESSIONAL ENGINEERING PROCUREMENT SERVICES



Houston Service Center

HOUSTON

Kimlinh Nguyen, P.E.

Kimlinh.Nguyen@txdot.gov

713.802.5799

PEPS Division

Lucio Vasquez, P.F. 512,925,9578 Lucio.Vasquez@txdot.gov

Deputy Division Director

PEPS Support Centers

Dan Neal, P.E., P.G. CTCM, CTPM

Center of Contract Utilization

Invoice Center

Tira Dobrozensky, CTCM 512.317.8511 Tira.Dobrozensky@txdot.gov

DRIVE Program

Caleb Bryant, P.E., PMP 281,224,8484 Caleb.Bryant@txdot.gov

Negotiations Center Rebecca Pinto, P.F.

915.790.4344 Rebecca.Pinto@txdot.gov

Support Services Center

Tina Farias, CTCM, CTCD 432,202,2144 Tina.Farias@txdot.gov

TYLER WACO WICHITA FALLS YOAKUM

Jaime A. Vela, P.E. 512.416.2007 or 956.712.7730 Jaime.A.Vela@txdot.gov

San Antonio Service Center

SAN ANTONIO Clara Carbajal-Sanchez, P.E. 210.209.7885 Clara.CarbajalSanchez@txdot.gov



Service Center for Divisions

Kori Rodriguez, P.E. 210.284.5048 Kori.Rodriguez@txdot.gov

Questions and Discussion

