TEXAS DEPARTMENT OF TRANSPORTATION TECHNICAL PROVISIONS

FOR

SH 99 GRAND PARKWAY SEGMENTS H, I-1 AND I-2

ATTACHMENT 11-1

CROSS STREET DESIGN CRITERIA MATRIX

ADDENDUM #3

SEPTEMBER 18, 2015

SH 99 GRAND PARKWAY ATTACHMENT 11-1 Cross Street Design Criteria Matrix Segment H

reet								N	IORTHBOUN	D					S	OUTHBOUN	ND	
Intersecting Street	Ultimate Typical Section	Jurisdiction	Roadway Classification	Design Speed (mph)	Position (over/under)	Design Vehicle	U-Turn (each)	Clear Zone for Cross Street Thru Lanes	Sidewalk and Min. Usable Width (LF)	Curb and Gutter	Through Lanes	Turn Lanes	Median	Through Lanes	Curb and Gutter	Sidewalk and Min. Usable Width (LF)	Clear Zone for Cross Stet Thru Lanes	U-Turn (each)
Future Road 2G	А	Montgomery Co.	Urban Local	45	Under SH 99	WB-50	1	6'	5'	Υ	2 (12')	2 (12')	4' Curbed	2 (12')	Υ	5'	6'	1
IH69/US59 Northbound Frontage Road	J	TxDOT	Urban Collector	45	Under SH 99	WB-50	1	6'	5'	Υ	2 (12')	1 (12')	0	N/A	N/A	N/A	N/A	N/A
IH69/US59 Mainlanes	N/A	TxDOT	Rural Freeway	70	Under SH 99	N/A	0	30'			Match Ex	isting Main	lanes and S	tructures			30'	0
IH69/US59 Southbound Frontage Road	J	TxDOT	Urban Collector	45	Under SH 99	WB-50	N/A	N/A	N/A	N/A	N/A	1 (12')	0	2 (12')	Υ	5'	6'	1
Loop 494	С	TxDOT	Rural Collector	45	Under SH 99	WB-50	0	16'	N/A	N	1 (12')	2 (12')	0	1 (12')	N	N/A	16'	0
Future Thoroughfare #1	А	Montgomery Co.	Urban Local	45	Under SH 99	WB-50	0	6'	5'	Υ	1 (12') 1 (14')	2 (12')	2	1 (12') 1 (14')	Υ	5'	6'	0
Baptist Encampment Road	В	Montgomery Co.	Rural Local	45	Under SH 99	WB-50	0	10'	N/A	N	2 (12')	N	0	2 (12')	N	N/A	10'	0
FM1485	G	TxDOT	Rural Collector	45	Under SH 99	WB-50	1	10'	N/A	N	1 (12')	2 (12')	0	1 (12')	N	N/A	10'	0
Wilderness Road	н	Montgomery Co.	Rural Local	45	Under SH 99	WB-50	1	10'	N/A	N	1 (12')	N	0	1 (12')	N	N/A	10'	0
Galaxy Blvd.	А	Montgomery Co.	Urban Local	45	Under SH 99	WB-50	0	6'	5'	Υ	1 (12') 1 (14')	2 (12')	2	1 (12') 1 (14')	Υ	5'	6'	0
FM1485 EB (Westbound Frontage Rd)	ı	TxDOT	Rural Collector	45	Under SH 99	WB-50	1	N/A	N/A	N/A	N/A	N	0	2 (12')	N	N/A	16'	0
Cypress Hollow/ Roots Down Rd.	Н	Harris Co.	Rural Local	45	Under SH 99	WB-50	0	10'	N/A	N	1 (12')	N	0	1 (12')	N	N/A	10'	0
Huffman - Cleveland Road	А	Harris Co.	Urban Local	45	Under SH 99	WB-50	0	6'	5'	Υ	1 (12') 1 (14')	2 (12')	26	1 (12') 1 (14')	Υ	5'	6'	0

Assumptions:

Urban - Curb and gutter with minimum 5' sidewalk on all urban roadways. Pedestrian accommodations only on Urban Facilities.

Rural - No curb and gutter, minimum 6' shoulders, minimum 10' clear zone (unless otherwise shown).

SH 99 GRAND PARKWAY ATTACHMENT 11-1 Cross Street Design Criteria Matrix Segment H

reet									EASTBOUND)					V	VESTBOUN	D	
Intersecting Street	Ultimate Typical Section	Jurisdiction	Roadway Classification	Design Speed (mph)	Position (over/under)	Design Vehicle	U-Turn (each)	Clear Zone for Cross Street Thru Lanes	Sidewalk and Min. Usable Width (LF)	Curb and Gutter	Through Lanes	Turn Lanes	Median	Through Lanes	Curb and Gutter	Sidewalk and Min. Usable Width (LF)	Clear Zone for Cross Stet Thru Lanes	U-Turn (each)
Future Thoroughfare #2 (Miller Wilson)	А	Liberty Co.	Urban Local	45	Under SH 99	WB-50	0	6'	5'	Υ	1 (12') 1 (14')	2 (12')	26	1 (12') 1 (14')	Υ	5'	6'	0
Future Thoroughfare #3 (Community)	А	Liberty Co.	Urban Local	45	Under SH 99	WB-50	0	6'	5'	Υ	1 (12') 1 (14')	2 (12')	26	1 (12') 1 (14')	Υ	5'	6'	0
Future Thoroughfare #3A* (Wolf Trot)	А	Liberty Co.	Urban Local	45	Under SH 99	WB-50	0	6'	5'	Υ	1 (12') 1 (14')	2 (12')	26	1 (12') 1 (14')	Y	5'	6'	0
Future Thoroughfare #4 (Kingwood)	А	Liberty Co.	Urban Collector	45	Under SH 99	WB-50	0	6'	5'	Υ	1 (12') 1 (14')	2 (12')	2	1 (12') 1 (14')	Y	5'	6'	0
CR622	В	Liberty Co.	Rural Local	45	Under SH 99	WB-50	0	10'	N/A	N	2 (12')	N	0	2 (12')	N	N/A	10'	0
FM686	D	TxDOT	Rural Collector	45	Under SH 99	WB-50	0	16'	N/A	N	2 (12')	2 (12')	0	2 (12')	N	N/A	16'	0
CR621	В	Liberty Co.	Rural Local	45	Under SH 99	WB-50	0	10'	N/A	N	2 (12')	N	0	2 (12')	N	N/A	10'	0
FM1960	D	TxDOT	Rural Arterial	45	Under SH 99	WB-50	0	16'	N/A	N	2 (12')	2 (12')	0	2 (12')	N	N/A	16'	0
CR605	В	Liberty Co.	Rural Local	45	Under SH 99	WB-50	0	10'	N/A	N	2 (12')	N	0	2 (12')	N	N/A	10'	0
CR603	В	Liberty Co.	Rural Local	45	Under SH 99	WB-50	0	10'	N/A	N	2 (12')	N	0	2 (12')	N	N/A	10'	0
CR602	В	Liberty Co.	Rural Local	45	Under SH 99	WB-50	0	10'	N/A	N	2 (12')	N	0	2 (12')	N	N/A	10'	0

Assumptions:

Urban - Curb and gutter with minimum 5' sidewalk on all urban roadways. Pedestrian accommodations only on Urban Facilities.

Rural - No curb and gutter, minimum 6' shoulders, minimum 10' clear zone (unless otherwise shown).

*NOTE: Crossing includes 14' wide Luce Bayou Canal access road south of roadway; see Sheet 7 of Attachment 19-2.

SH 99 GRAND PARKWAY ATTACHMENT 11-1 Cross Street Design Criteria Matrix Segment I-1

	-								EASTBOUND)					\	WESTBOUN	D	
Intersecting Street	Ultimate Typical Section	Jurisdiction	Roadway Classification	Design Speed (mph)	Position (over/under)	Design Vehicle	U-Turn (each)	Clear Zone for Cross Street Thru Lanes	Sidewalk and Min. Usable Width (LF)	Curb and Gutter	Through Lanes	Turn Lanes	Median	Through Lanes	Curb and Gutter	Sidewalk and Min. Usable Width (LF)	Clear Zone for Cross Stet Thru Lanes	U-Turn (each)
US90	E	TxDOT	Rural Arterial	45	Under SH 99	WB-50	0	30'	N/A	N	2 (12')	N/A	0	2 (12')	N	N/A	30'	0
CR491	Н	Liberty Co.	Rural Local	30	N/A	WB-50	0	10'	N/A	N	1 (10')	N	0	1 (10')	N	N/A	10'	0
FM1413	D	TxDOT	Rural Collector	45	Under SH 99	WB-50	0	16'	N/A	N	2 (12')	2 (12')	0	2 (12')	N	N/A	16'	0
Future Thoroughfare #5A	D	Liberty Co.	Rural Local	45	Under SH 99	WB-50	0	16'	N/A	N	2 (12')	2 (12')	0	2 (12')	N	N/A	16'	0
Future Thoroughfare #5B (Sta 2549+95)	Н	Liberty Co.	Rural Local	45	Under SH 99	WB-50	0	10'	N/A	N	1 (12')	N	0	1 (12')	N	N/A	10'	0
Future Thoroughfare #5B (Sta 2551+25)	В	Liberty Co.	Rural Local	45	Under SH 99	WB-50	0	10'	N/A	N	2 (12')	N	0	2 (12')	N	N/A	10'	0
Future Thoroughfare #5C	D	Liberty Co.	Rural Local	45	Under SH 99	WB-50	0	16'	N/A	N	2 (12')	2 (12')	0	2 (12')	N	N/A	16'	0
SH146	D	TxDOT	Rural Arterial	45	Under SH 99	WB-50	0	16'	N/A	N	2 (12')	2 (12')	0	2 (12')	N	N/A	16'	0
FM565* (North Crossing)	D	TxDOT	Rural Collector	45	Under SH 99	WB-50	1	10'	N/A	N	2 (12')	2 (12')	0	2 (12')	N	N/A	10'	0
Future Thoroughfare #6	А	Chambers Co.	Urban Local	45	Under SH 99	WB-50	1	6'	5'	Υ	1 (12') 1 (14')	2 (12')	4	1 (12') 1 (14')	Y	5'	6'	1
IH10 Eastbound Frontage Road	J	TxDOT	Urban Collector	45	Under SH 99	WB-50	N/A	N/A	N/A	N/A	N/A	1 (12')	0	2 (12')	Y	5'	6'	1
IH10 Mainlanes	N/A	TxDOT	Rural Freeway	70	Under SH 99	N/A	0	30'			Match Ex	kisting Main	lanes and S	tructures			30'	0
IH10 Westbound Frontage Road	J	TxDOT	Urban Collector	45	Under SH 99	WB-50	1	6'	5'	Υ	2 (12')	1 (12')	0	N/A	N/A	N/A	N/A	N/A
Future Thoroughfare #7	А	Chambers Co.	Urban Local	45	Under SH 99	WB-50	0	6'	5'	Υ	1 (12') 1 (14')	2 (12')	2	1 (12') 1 (14')	Υ	5'	6'	0
Kilgore Road	А	Chambers Co.	Urban Local	45	Under SH 99	WB-50	0	6'	5'	Υ	1 (12') 1 (14')	2 (12')	2	1 (12') 1 (14')	Υ	5'	6'	0

Assumptions:

Urban - Curb and gutter with minimum 5' sidewalk on all urban roadways. Pedestrian accommodations only on Urban Facilities.

Rural - No curb and gutter, minimum 6' shoulders, minimum 10' clear zone (unless otherwise shown).

*NOTE: Crossing includes 14' wide Barbers Hill Canal access road south of roadway; see Sheet 18 of Attachment 19-2.

SH 99 GRAND PARKWAY ATTACHMENT 11-1 Cross Street Design Criteria Matrix Segment I-2

Street	Le .			ydw)				N	ORTHBOUN	ID					S	OUTHBOUN	ID	
Intersecting Str	Ultimate Typical Section	Jurisdiction	Roadway Classification	Design Speed (Position (over/under)	Design Vehicle	U-Turn (each)	Clear Zone for Cross Street Thru Lanes	Sidewalk and Min. Usable Width (LF)	Curb and Gutter	Through Lanes	Turn Lanes	Median	Through Lanes	Curb and Gutter	Sidewalk and Min. Usable Width (LF)	Clear Zone for Cross Stet Thru Lanes	U-Turn (each)
Wyoming	F	City of Baytown	Urban Local	45	Under SH 99	WB-50	1	6'	5'	Υ	1 (14')	2 (12')	0	1 (14')	Υ	5'	6'	1
Lee Drive	Α	City of Baytown	Urban Local	45	Under SH 99	WB-50	1	6'	5'	Υ	1 (12') 1 (14')	2 (12')	2	1 (12') 1 (14')	у	5'	6'	1
Wismer Road	Α	City of Baytown	Urban Local	45	Under SH 99	WB-50	1	6'	5'	Υ	1 (12') 1 (14')	2 (12')	2	1 (12') 1 (14')	Y	5'	6'	1
BS146	Α	TxDOT	Urban Arterial	45	Under SH 99	WB-50	1	6'	5'	Υ	2 (12')	2 (12')	12	2 (12')	Y	5'	6'	1
Tri-Cities Beach Road	G	Harris Co.	Rural Local	45	Under SH 99	WB-50	0	10'	N/A	N	1 (12')	2 (12')	0	1 (12')	N	N/A	10'	1
FM1405	А	TxDOT	Rural Collector	45	Under SH 99	WB-50	1	6'	5'	Y	2 (12')	2 (12')	4	2 (12')	Y	5'	6'	1
Fisher Road	А	Chambers County	Urban Local	45	Under SH 99	WB-50	1	6'	5'	Υ	2 (12')	2 (12')	14	2 (12')	Y	5'	6'	0

Assumptions:

Urban - Curb and gutter with minimum 5' sidewalk on all urban roadways. Pedestrian accommodations only on Urban Facilities.

Rural - No curb and gutter, minimum 6' shoulders, minimum 10' clear zone (unless otherwise shown).

TEXAS DEPARTMENT OF TRANSPORTATION TECHNICAL PROVISIONS

FOR

SH 99 GRAND PARKWAY SEGMENTS H, I-1 AND I-2

ATTACHMENT 19-1

PERFORMANCE AND MEASUREMENT TABLE
DURING CONSTRUCTION

ADDENDUM #3

SEPTEMBER 18, 2015

ELEMENT CATEGORY	REF	ELEMENT	PERFORMANCE REQUIREMENT	DEFEC PERIO	T REME	DY	INSPECTION AND MEASUREMENT METHOD	MEASUREMENT RECORD	TARGET
				Cat 1	Cat 1	Cat 2			
				Hazard Mitiga- tion		Perma- nent Repair			
1) PAVEMEN	NT						l		
							Unless stated otherwise, measurer procedures, techniques, and meas TxDOT's Pavement Management Manual. Unless otherwise stated, measurement records relate to 0.1 Pavement Management Information	uring equipment consistent with Information System Rater's pavement performancemile sections as described in the	
	1.1	Ruts	All roadways are free from surface depressions in wheel path.	24 hrs	28 days	6 months	Visual inspection at travel speed		N/A
							10 ft straight edge used to measure rut depth for localized areas.	Depth of rut at any location greater than 0.5"	Nil
	1.2	Ride quality	All roadways have a smooth surface course (including bridge decks, covers, gratings, frames and boxes).	24 hrs	28 days	6 months	Ride quality will not be measured.		N/A
	1.3	Failures	All roadways are free from failures.	2 hrs	28 days	N/A	Instances of failures exceeding the failure criteria set forth in the TxDOT PMIS Rater's Manual, including potholes, base failures, punchouts and jointed concrete pavement failures	Occurrence of any failure	Nil

ELEMENT CATEGORY		ELEMENT	PERFORMANCE REQUIREMENT	DEFEC' PERIOI	T REME		INSPECTION AND MEASUREMENT METHOD	MEASUREMENT RECORD	TARGE
				Cat 1 Hazard Mitiga- tion		Cat 2 Permanent Repair			
	1.4	Edge drop-offs	All roadways are free from edge drop- offs	24 hrs	28 days		Physical measurement of edge drop-off level compared to adjacent surface	Instances of edge drop-off greater than 2"	Nil
	1.5	Skid resistance	All roadways have adequate skid resistance Road Users warned of potential skidding hazards	24 hrs	28 days	6 months	Skid resistance will not be measured	Instances where road Users warned of potential skidding hazard	N/A 100%
	1.6	Crossovers and other paved areas	Crossovers and other paved areas are free of defects based on visual survey	2 hrs	28 days	N/A	Instances of failures exceeding the failure criteria set forth in the TxDOT PMIS Rater's Manual, including potholes, base failures, punchouts and jointed concrete pavement failures	Occurrence of any failure	Nil
	1.7	Joints in concrete	Joints in concrete paving are sealed and watertight	24 hrs	28 days	6 months	Visual inspection of joints	Length unsealed joints greater than 1/4"	Nil
			Longitudinal joint separation				Measurement of joint width and level difference of two sides of joints	Joint width more than 1" or faulting more than ¼"	Nil

ELEMENT CATEGORY		ELEMENT	PERFORMANCE REQUIREMENT	DEFEC' PERIOI	T REME	DY	INSPECTION AND MEASUREMENT METHOD	MEASUREMENT RECORD	TARGE
				Cat 1 Hazard Mitiga- tion		Cat 2 Permanent Repair			
2) DRAINAG	E			•	•	•			•
	2.1	Pipes, ditches, and channels	Each element of the drainage system is maintained in its proper function by cleaning, clearing and/or emptying as appropriate including any vegetation, debris and silt from the point at which water drains from the travel way to the outfall or drainage way.	24 hrs	28 days	6 months	Visual inspection following heavy rain	Identify areas of water back-up	Nil
	2.2	Drainage treatment devices	Drainage treatment and balancing systems, flow and spillage control devices function correctly and their location and means of operation is recorded adequately to permit their correct operation in Emergency.	24 hrs	28 days	6 months	Visual inspection	Devices functioning correctly with means of operation displayed	100%
	2.3	Travel way	The travel way is free from water to the extent that such water would represent a hazard by virtue of its position and depth.	24 hrs	28 days	6 months	Visual inspection of water on surface	Instances of hazardous water build- up	Nil
	2.4	Discharge systems	Surface water discharge systems perform their proper function and discharge to groundwater and waterways complies with the relevant legislation and permits.	24 hrs	28 days	6 months	Visual inspection and records	Non-compliances with legislation	Nil
	2.5	Protected species	Named species and habitats are protected.	24 hrs	28 days	6 months	Visual inspection	Compliance with the requirement	100%
	2.6	Erosion	Address erosion greater than 12" deep along ditches, swales, ponds, and channels	24 hrs	28 days	3 months	Visual inspection and records	Compliance with the requirement	100%

ELEMENT CATEGORY		ELEMENT	PERFORMANCE REQUIREMENT	DEFEC PERIO	T REME	DY	INSPECTION AND MEASUREMENT METHOD	MEASUREMENT RECORD	TARGE
				Cat 1 Hazard Mitiga- tion	Cat 1 Permanent Remedy	Cat 2 Permanent Repair			
	2.7	Channels and ditches – Permanent Erosion Control Measures	Where permanent erosion control measures such as rock or concrete riprap are utilized: repair undermined or damaged erosion control measures	24 hrs	28 days	3 months	Visual inspection	Inspection records showing compliance	100%
3) STRUCTU	JRES		<u>I</u>	<u> </u>			<u>I</u>	1	
	3.1	Structure components (Structures having an opening measured along the center of the roadway of more than 20 feet between undercopings of abutments or springlines of arches or extreme ends of openings or multiple boxes)	(i) Substructures and superstructures are free of: • undesirable vegetation • debris and bird droppings • blocked drains, weep pipes manholes and chambers • blocked drainage holes in structural components • defects in joint sealants • defects in pedestrian protection measure • scour damage • corrosion of rebar • paint system failures • impact damage (ii) Expansion joints free of: • dirt, debris and vegetation • defects in drainage systems • loose nuts and bolts • defects in gaskets (iii) The deck drainage system is free of all debris and operates as intended. (iv) Parapets free of:	24 hrs	28 days		Inspection and assessment in accordance with the requirements of federal National Bridge Inspection Standards (NBIS) of the Code of Federal Regulations, 23 Highways – Part 650, the TxDOT Bridge Inspection Manual, and the Federal Highway Administration's Bridge Inspector's Reference Manual.	Records as required in the TxDOT Bridge Inspection Manual Occurrences of condition rating below seven (7) for any deck, superstructure or substructure	100% Nil

ELEMENT CATEGORY		ELEMENT	PERFORMANCE REQUIREMENT	DEFEC PERIO	T REME		INSPECTION AND MEASUREMENT METHOD	MEASUREMENT RECORD	TARGET
				Cat 1 Hazard Mitiga- tion	Cat 1 Permanent Remedy	nent			
	3.1 cont.		loose nuts and bolts blockages of hollow section drain holes graffiti vegetation accident damage (v) Bearings and bearing shelves are clean. (vi) Sliding and roller surfaces are clean and greased to ensure satisfactory performance. Additional advice contained in bearing manufacturers' instructions in the Structure Maintenance Manual is followed. (vii) Special finishes are clean and perform to the appropriate standards. (viii) All non-structural items such as hoists and electrical fixings, operate correctly, are clean and lubricated as appropriate, in accordance with the manufacturer's recommendations and certification of lifting devices is maintained.	24 hrs	28 days	6 months			
	3.2	Non-bridge class culverts	Non-bridge-class culverts are free of: • vegetation and debris and silt • defects in sealant to movement joints • scour damage	24 hrs	28 days	6 months	Visual inspection	Number with vegetation, debris and silt Number with defects in sealant and movement joints Number with scour damage	Nil Nil Nil

ELEMENT CATEGORY	REF	ELEMENT	PERFORMANCE REQUIREMENT	DEFEC' PERIOI	T REME	DY	INSPECTION AND MEASUREMENT METHOD	MEASUREMENT RECORD	TARGET
				Hazard Mitiga-		Cat 2 Permanent Repair			
	3.3	Load ratings	All structures maintain the design load capacity.	24 hrs	28 days	6 months	Load rating calculations in accordance with the Manual for Bridge Evaluation and the TxDOT Bridge Inspection Manual. Load restriction requirements as per the TxDOT Bridge Inspection Manual	Number of load restrictions for Texas legal loads (including legally permitted vehicles)	Nil
	3.4	Gantries and high masts	Sign signal gantries, high masts are structurally sound and free of: • loose nuts and bolts • defects in surface protection systems	24 hrs	28 days	6 months	Visual inspection	Number with loose assemblies Number with defects in surface protection	Nil Nil
	3.5	Access points	All hatches and points of access have fully operational and lockable entryways.	24 hrs	28 days	6 months	Visual inspection	Number of Defects in locks or entryways	Nil
	3.6	Mechanically stabilized earth and retaining walls	Mechanically stabilized earth and retaining walls free of: • blocked weep holes • undesirable vegetation • defects in joint sealants • defects in pedestrian protection • scour damage • corrosion of reinforcing bars • paint system failure • concrete spalling • impact damage Parapets free of:	24 hrs	28 days	6 months	Perform inspection and assessment using Good Industry Practice of all mechanically stabilized earth and retaining walls	Mechanically stabilized earth and retaining walls are 95% free of blocked weep holes, undesirable vegetation, defects in joint sealants, defects in pedestrian protection, scour damage, corrosion of reinforcing bars, paint system failure, concrete spalls and impact damage Number of parapet areas with loose nuts & bolts, blockage, undesirable vegetation, impact damage or concrete spalling in the Performance Section.	100% Nil

ELEMENT CATEGORY	REF	ELEMENT	PERFORMANCE REQUIREMENT	DEFEC' PERIOI		DY	INSPECTION AND MEASUREMENT METHOD	MEASUREMENT RECORD	TARGET
				Cat 1 Hazard Mitiga- tion		Cat 2 Permanent Repair			
	3.6 cont.		 blockage of drain holes undesirable vegetation impact damage concrete spalling 	24 hrs	28 days	6 months			
4) PAVEMEN	T MA	RKINGS, OBJEC	T MARKERS, BARRIER MARKERS	S AND D	ELINEA'	TORS			•
		Pavement markings	Pavement markings are: • clean and visible during the day and at night • whole and complete and of the	24 hrs	28 days	6 months	a) Markings - General Visual inspection at 300 ft with low beams as per earlier TxDOT practice	Length found defective	Nil
			correct color, type, width and length • placed to meet the TMUTCD and TxDOT's Pavement Marking Standard Sheets				Physical measurement	Length with more than 5% loss of area of material at any point Length with spread more than 10% of specified dimensions.	Nil Nil
							b) Profile Markings Visual inspection	Length performing its intended function and compliant with relevant regulations	100%
	4.2	Raised reflective markers	Raised reflective pavement markers are: • clean and clearly visible • of the correct color and type • reflective or retroreflective as	24 hrs	28 days	6 months	Visual inspection	Number of markers associated with road markings that are ineffective in any 10 consecutive markers. (Ineffective includes missing, damaged, settled or sunk)	Nil
			per TxDOT standard • correctly located, aligned and at the correct level					A minimum of four markers should be visible at 80' spacing when viewed under low beam headlights	100%
			 are firmly fixed are in a condition that will ensure that they remain at the correct level. 					Uniformity (replacement raised reflective pavement markers have equivalent physical and performance characteristics to adjacent markers).	100%

ELEMENT CATEGORY		ELEMENT	PERFORMANCE REQUIREMENT	DEFEC' PERIOI	T REME	DY	INSPECTION AND MEASUREMENT METHOD	MEASUREMENT RECORD	TARGE
				Cat 1 Hazard Mitiga- tion		Cat 2 Permanent Repair			
	4.3	Delineators & markers	Object markers, mail box markers and delineators are: • clean and visible • of the correct color and type • legible and reflective • straight and vertical	24 hrs	28 days	6 months	Visual inspection	Less than 5% of object markers or delineators defective or missing	100%
5) CURBS, G	UARD	RAILS, SAFETY I	BARRIERS AND IMPACT ATTENU	ATORS					
	5.1	Curbs	Curbs are free of cracks, chips and separation and are in good alignment.	24 hrs	28 days	6 months	Visual inspection	Continuous curb lengths where more than 10% of the length has defects such as cracks and chips	Nil
							Physical measurement	Continuous curb lengths where more than 5% of the length has a separation exceeding 0.25" between curb face and adjacent roadway surface	Nil
							10 feet straight edge will be used to measure each curb alignment	Deviation from original alignment greater than 1"	Nil
	5.2	Guard rails and safety barriers	All guardrails, safety barriers, and concrete barriers are maintained free	24 hrs	28 days	6 months	Visual inspection	Length of road restraint systems correctly installed	100%
			of Defects. They are appropriately placed and correctly installed at the correct height and distance from roadway or obstacles. Installation and repairs shall be carried out in					Length free from defects Length at correct height	100%
			accordance with the requirements of NCHRP 350 standards.					Length at correct distance from roadway and obstacle	100%
	5.3	Impact attenuators	All impact attenuators are appropriately placed, correctly installed, and free of damage.	24 hrs	7 days	6 months	Visual inspection	Number correctly placed and installed	100%

ELEMENT CATEGORY		ELEMENT	PERFORMANCE REQUIREMENT	DEFEC' PERIOI	T REME	DY	INSPECTION AND MEASUREMENT METHOD	MEASUREMENT RECORD	TARGET
6) TRAFFIC	SIGNS	3		Cat 1 Hazard Mitiga- tion		Cat 2 Permanent Repair			
	6.1	General – All signs	(i) Signs are clean, correctly located, clearly visible, legible, reflective, at the correct height and free from structural and electrical defects (ii) Identification markers are provided, correctly located, visible, clean and legible (iii) Sign mounting posts are vertical, structurally sound and rust free (iv) All break-away sign mounts are clear of silt or other debris that could impede break-away features and shall have correct stub heights (v) Obsolete and redundant signs are removed or replaced as appropriate (vi) Visibility distances meet the stated requirements (vii) Sign information is of the correct size, location, type and wording to meet its intended purpose and any statutory requirements (viii)All structures and elements of the signing system are kept clean and free from debris and have clear access provided.	24 hrs	28 days	6 months	a) Retroreflectivity Visual inspection at 300 ft with low beams as per earlier TxDOT practice b) Face damage Visual inspection c) Placement Visual inspection d) Sign Information Visual inspection	Number of signs found nonreflective Number of signs with face damage greater than 5% of area Signs are placed in accordance with TxDOT's Sign Crew Field Book including not twisted or leaning Sign information is of the correct size, location, type and wording to meet its intended purpose	Nil Nil 100%

ELEMENT CATEGORY	REF	ELEMENT	PERFORMANCE REQUIREMENT	DEFEC PERIO	T REME	DY	INSPECTION AND MEASUREMENT METHOD	MEASUREMENT RECORD	TARGET
				Cat 1 Hazard Mitiga- tion		Cat 2 Permanent Repair			
	6.1 cont.		(ix) All replacement and repair materials and equipment are in accordance with the requirements of the TMUTCD	24 hrs	28 days	6 months			
	6.2	General - Safety critical signs	Requirements as 6.1, Plus: "Stop," "Yield," "Do Not Enter," "One Way" and "Wrong Way" signs are clean legible and undamaged.	2 hrs	7 days	N/A	Visual inspection	Number of damaged safety critical signs	Nil
7) TRAFFIC	SIGNA	ALS							
	7.1	General	 (i) Traffic Signals and their associated equipment are: • clean and visible • correctly aligned and operational • free from damage caused by accident or vandalism (ii) Signal timing and operation is correct (iii) Contingency plans are in place to rectify Category 1 defects not immediately repairable to assure alternative traffic control is provided during a period of 	2 hrs	24 hrs	6 months	a) General condition Visual inspection b) Damage Visual inspection c) Signal timing Timed measurements d) Contingency plans Records review	Signals are clean and visible Signals are undamaged Installations have correct signal timings Full contingency plans are in place	100% 100% 100%
	7.2	Soundness	failure Traffic signals are structurally and electrically sound	24 hrs	28 days	6 months	a) Structural soundness Visual inspection b) Electrical soundness Testing to meet NEC regulations	Inspection records showing safe installation and maintenance	100%

ELEMENT CATEGORY	REF	ELEMENT	PERFORMANCE REQUIREMENT	DEFEC PERIO	T REME		INSPECTION AND MEASUREMENT METHOD	MEASUREMENT RECORD	TARGE
				Cat 1 Hazard Mitiga- tion	Cat 1 Perma- nent Remedy	Cat 2 Permanent Repair			
	7.3	Identification marking	Signals have identification markers and the telephone number for reporting faults are correctly located, clearly visible, clean and legible	N/A	28 days	6 months	Visual inspection	Inspection records showing identification markers and other information are easily readable	100%
	7.4	Pedestrian elements and vehicle detectors	All pedestrian elements and vehicle detectors are correctly positioned and fully functional at all times	24 hrs	28 days	6 months	Visual Inspection	Inspection records showing compliance	100%
8) LIGHTING	j								
	8.1	Roadway lighting – General	 (i) All lighting is free from defects and provides acceptable uniform lighting quality (ii) Lanterns are clean and correctly positioned (iii) Lighting units are free from accidental damage or vandalism (iv) Columns are upright, correctly founded, visually acceptable and structurally sound 	24 hrs	28 days		a) Mainlane lights operable Night time inspection or automated logs b) Mainlane lights out of action Night time inspection or automated logs	Performance Sections with less than 90% of lights functioning correctly at all times Instances of more than two consecutive lights not functioning	Nil
	8.2	Sign lighting	Sign lighting is fully operational	24 hrs	28 days		Night time inspection or automated logs	Instances of more than one bulb per sign not working	Nil
	8.3	Electrical supply	Electricity supply, feeder pillars, cabinets, switches and fittings are electrically, mechanically and structurally sound and functioning	24 hrs	7 days	28 days	Testing to meet NEC regulations, visual inspection	Inspection records showing safe installation and maintenance	100%
	8.4	Access panels	All access panels in place at all times.	24 hrs	7 days	28 days	Visual inspection	Instances of missing access panels	Nil

ELEMENT CATEGORY		ELEMENT		DEFEC PERIO	T REME	DY	INSPECTION AND MEASUREMENT METHOD	MEASUREMENT RECORD	TARGET
					Cat 1 Permanent Remedy	Cat 2 Permanent Repair			
9) FENCES,	8.5	High mast lighting	functioning on each pole (ii) All obstruction lights are present and working (if required) (iii) Compartment door is secure with all bolts in place (iv) All winch and safety equipment are correctly functioning and maintained without rusting or corrosion (for structural requirements refer to Element Category 3)	24 hrs	7 days	28 days	Night time inspections or automated logs	Instances of two or more lamps not working per high mast pole Identification of other defects	Nil
<u></u>	9.1	Design and location	Fences and walls act as designed and serve the purpose for which they were intended	24 hrs	28 days	6 months	Visual inspection	Inspection records showing compliance in each Performance Section	100%
	9.2	Construction - fences	Integrity and structural condition of the fence is maintained	24 hrs	28 days	6 months	Structural assessment if visual inspection warrants	Inspection records showing compliance in each Performance Section	100%
	9.3	Construction - walls	Integrity and structural condition of the walls are maintained	24 hrs	28 days	6 months	Structural assessment if visual inspection warrants	Inspection records showing compliance in each Performance Section	100%
	9.4	Operation	Fences, Walls, and Sound Abatement elements free of: • blocked weep holes • undesirable vegetation • defects in joint sealants • defects in pedestrian protection	24 hrs	28 days	6 months	Structural assessment if visual inspection warrants	Inspection records showing compliance in each Performance Section	100%

ELEMENT CATEGORY	REF	ELEMENT	PERFORMANCE REQUIREMENT	DEFEC' PERIOI	T REME O	DY	INSPECTION AND MEASUREMENT METHOD	MEASUREMENT RECORD	TARGET
				Cat 1 Hazard Mitiga- tion		Cat 2 Permanent Repair			
	9.4 cont.		 scour damage corrosion of reinforcing bars paint system failure concrete spalling impact damage 	24 hrs	28 days	6 months			
10) ROADSII	DE MA	NAGEMENT							
	10.1	Vegetated areas – Except landscaped areas – General	Vegetation is maintained so that: (i) Height of grass and weeds is kept within the limits described for rural areas. Mowing begins before vegetation reaches the maximum height. (ii) Spot mowing at intersections, ramps or other areas maintains visibility of appurtenances and sight distance. (iii) Grass or vegetation does not encroach into or on paved shoulders, mainlanes, sidewalks,	24 hrs	7 days	28 days	a) Rural areas Physical measurement of height of grass and weeds b) Encroachment Visual inspection of instances of encroachment of vegetation c) Wildflowers Visual inspection with audit of process.	Individual measurement areas to have 95% of height of grass and weeds between 5" and 30" Occurrences of vegetation encroachment in each Performance Section Adherence to vegetation management manuals	100% Nil 100%
			islands, riprap, traffic barrier or curbs. (iv) A herbicide program is undertaken in accordance with the TxDOT Herbicide Manual to control noxious weeds and to eliminate grass in pavement or concrete. (v) A full width mowing cycle is completed after the first frost (vi) Wildflowers are preserved utilizing the guidelines in the				d) Sight lines Visual inspection	Instances of impairment of sight lines or sight distance to signs	Nil

ELEMENT CATEGORY		ELEMENT	PERFORMANCE REQUIREMENT	DEFEC' PERIOI	T REME	DY	INSPECTION AND MEASUREMENT METHOD	MEASUREMENT RECORD	TARGE
				Hazard Mitiga-		Cat 2 Permanent Repair			
	10.1 cont.		mowing specifications and TxDOT Roadside Vegetation Manual.	24 hrs	7 days	28 days			
	10.2	Landscaped areas	 (i) All landscaped areas are maintained to their originally constructed condition. Landscaped areas are as designated in the Plans. (ii) Mowing, litter pickup, irrigation system maintenance and operation, plant maintenance, pruning, insect, disease and pest control, fertilization, mulching, bed maintenance, watering is undertaken as per MMP. (iii) The height of grass and weeds is kept between 2" and 8". Mowing begins before vegetation reaches 8". (iv) Damaged or dead vegetation is replaced. 	24 hrs	7 days	28 days	Visual inspection	Inspection records showing compliance	100%
	10.3	Fire hazards	Fire hazards are controlled	24 hrs	7 days	28 days	Visual inspection	Instances of dry brush or vegetation forming fire hazard	Nil
	10.4	Trees, brush and ornamentals	(i) Trees, brush and ornamentals on the right of way, except in established no mow areas, are trimmed in accordance with TxDOT standards.	24 hrs	7 days	28 days	Visual inspection	Inspection records showing compliance	100%

ELEMENT CATEGORY	REF	ELEMENT	PERFORMANCE REQUIREMENT	DEFEC' PERIOI	T REME	DY	INSPECTION AND MEASUREMENT METHOD	MEASUREMENT RECORD	TARGET
				Cat 1 Hazard Mitiga- tion		Cat 2 Permanent Repair			
	10.4 cont.		(ii) Trees, brush and ornamentals are trimmed to insure they do not interfere with vehicles or sight distance, or inhibit the visibility of signs.	24 hrs	7 days	28 days			
			(iii) Dead trees, brush, ornamentals and branches are removed. Potentially dangerous trees or limbs are removed.						
			(iv) All undesirable trees and vegetation are removed. Diseased trees or limbs are treated or removed by licensed contractors.						
	10.5	Wetlands	Wetlands are managed in accordance with the permit requirements	24 hrs	7 days	28 days	Visual inspection, assessment of permit issuers	Instances of permit requirements not met	Nil
	10.6	Sidewalks and pedestrian curb ramps	Maintain at a standard to be free of defects as follows: (i) unsealed cracks or joints (ii) broken sections (iii) vertical displacement or misalignment	24 hrs	7 days	28 days	Visual inspection	Inspection records showing compliance with TxDOT Design Standards and Americans with Disabilities Act (ADA) requirements.	100%
		ND PICNIC ARE							
12) EARTHW	VORKS	S, EMBANKMEN	ITS AND CUTTINGS						
	12.1	Slope failure	All structural or natural failures of the embankment and cut slopes of the Project are repaired	24 hrs	28 days	6 months	Visual inspection by geotechnical specialist and further tests as recommended by the specialist	Recorded instances of slope failure	Nil

ELEMENT CATEGORY		ELEMENT	PERFORMANCE REQUIREMENT	DEFEC' PERIOI	T REME	DY	INSPECTION AND MEASUREMENT METHOD	MEASUREMENT RECORD	TARGE
				Cat 1 Hazard Mitiga- tion		Cat 2 Permanent Repair			
	12.2	Slopes - General	Slopes are maintained in general conformance to the original graded cross-sections, the replacement of landscaping materials, reseeding and re-vegetation for erosion control purposes and removal and disposal of all eroded materials from the roadway and shoulders	24 hrs	28 days	6 months	Visual inspection	Inspection records showing compliance	100%
	12.3	Slopes – Erosion	Slopes are maintained to prevent erosion leading to further deterioration	24 hrs	28 days	3 months	Visual inspection	Length of erosion greater than six inches (> 6") deep	Nil
	12.4	Slopes - Permanent Erosion Control Measures	Where permanent erosion control measures such as rock or concrete riprap are utilized: repair undermined or damaged erosion control measures	24 hrs	28 days	3 months	Visual inspection	Inspection records showing compliance	100%
13) ITS EQU	IPMEN	NT		l		1			
	13.1	ITS Equipment	All ITS equipment is fully functional and housing is functioning and free of defects. (i) All equipment and cabinet identification numbers are visible, sites are well drained and access is clear	24 hrs	14 days	28 days	Visual inspection	Inspection records showing compliance with requirements for maintenance of ITS equipment in each Performance Section.	100%
			(ii) Steps, handrails and accesses are kept in a good condition(iii) Access to all communication hubs, ground boxes, cabinets						

ELEMENT CATEGORY		ELEMENT		DEFEC' PERIOI	T REME	DY	INSPECTION AND MEASUREMENT METHOD	MEASUREMENT RECORD	TARGET
				Hazard Mitiga-		Cat 2 Permanent Repair			
	13.1 cont.		and sites is clear (iv) All drainage is operational and all external fixtures and fittings are in a satisfactory condition (v) All communication cable markers, cable joint markers and duct markers are visible and missing markers are replaced (vi) Backup power supply system is available at all times	24 hrs	14 days	28 days			
	13.2	Dynamic message sign equipment	Dynamic message signs are free from faults such as: (i) Any signal displaying a message which is deemed to be a safety hazard (ii) Failure of system to clear sign settings when appropriate. (iii) 2 or more contiguous sign failures that prevent control office setting strategic diversions (iv) Signs displaying an incorrect message.	2 hrs	24 hrs	14 days	Defect measurement dependent on equipment	Inspection records showing compliance	100%
	13.3	CCTV equipment	CCTV Systems are free from faults that limit the availability of the operators to monitor the area network,	2 hrs	24 hrs	14 days	Defect measurement dependent on equipment	Inspection records showing compliance	100%

ELEMENT CATEGORY		ELEMENT		DEFECT PERIOR	T REME	DY	INSPECTION AND MEASUREMENT METHOD	MEASUREMENT RECORD	TARGET
				Hazard Mitiga-	Cat 1 Perma- nent Remedy	nent			
	13.3 cont		such as: (i) Failure of CCTV Systems to provide control offices with access and control of CCTV images (ii) Failure of a CCTV camera or its video transmission system. (iii) Failure of a pan / tilt unit or its control system. (iv) Moisture ingress onto CCTV camera lens (v) Faults that result in significant degradation of CCTV images	2 hrs	24 hrs	14 days			
	13.4	Vehicle detection equipment	All equipment free of defects and operational problems such as; (i) Inoperable loops. (ii) Malfunctioning camera controllers.	2 hrs	24 hrs	28 days	Defect measurement dependent on equipment Traffic detector loops: Loop circuit's inductance to be > 50 and < 1,000 micro henries. Insulation resistance to be > 50 meg ohms.	Inspection records showing compliance Instances of loops out of compliance	100% Nil

ELEMENT CATEGORY	REF	ELEMENT	PERFORMANCE REQUIREMENT	DEFEC PERIO	T REME	DY	INSPECTION AND MEASUREMENT METHOD	MEASUREMENT RECORD	TARGE
				Cat 1	Cat 1	Cat 2			
				Hazard Mitiga- tion	Perma- nent Remedy	Perma- nent Repair			
15) AMENIT	Y					l.	1		l.
	15.1	Graffiti	Graffiti is removed in a manner and using materials that restore the surface to a like appearance similar to adjoining surfaces	4 hrs	7 days	N/A	All graffiti is considered a Category 1 defect.	Inspection records showing compliance	100%
	15.2	Animals	All dead or injured animals are removed	2 hrs	N/A	N/A	Visual inspection	No dead or injured animals are present	100%
	15.3	Abandoned vehicles and equipment	All abandoned vehicles and equipment are removed	1 hr	3 days	N/A	Visual inspection	No abandoned vehicles or equipment present	100%
16) SNOW AN	ND ICI	E CONTROL		•	•	1			•
	16.1	Travel lanes	Maintain travel way free from snow and ice	1 hr or 2 hrs as noted.	N/A	N/A	Maximum 1 hr response time to complete manning and loading of spreading vehicles Maximum 2 hrs from departure from loading point to complete treatment and return to loading point	Inspection records showing compliance	100%
							Maximum 1 hr response time for snow and ice clearance vehicles to depart from base		
	16.2	Weather forecasting	Weather forecast information is obtained and assessed and appropriate precautionary treatment is carried out to prevent ice forming on the travel way	2 hrs	N/A	N/A	MMP details the process and procedures in place and followed	Inspection records showing compliance	100%

ELEMENT CATEGORY		ELEMENT	PERFORMANCE REQUIREMENT	DEFEC' PERIOI	T REME	DY	INSPECTION AND MEASUREMENT METHOD	MEASUREMENT RECORD	TARGE
				Cat 1 Hazard Mitiga- tion		Cat 2 Permanent Repair			
	16.3	Snow and ice control	Operate snow and ice clearance plans to maintain traffic flows during and after precipitation resulting in snowfall or ice and restore the travel way to a clear condition as soon as possible.	2 hrs	N/A	N/A	MMP details the process and procedures in place and followed	Inspection records showing compliance	100%
17) INCIDEN	T RES	SPONSE		•	•	•		•	•
	17.1	General	Respond to Incidents in accordance with the MMP.	1 hr	N/A	N/A	Response times met for 98% of Incidents measured on a 1 year rolling basis.	Inspection records showing compliance	100%
							No complaints from Emergency Services.		
	17.2	Hazardous Materials	For any Hazardous Materials spills, comply with the requirements of the MMP.	1 hr	N/A	N/A	MMP details the process and procedures in place and followed.	Inspection records showing compliance	100%
	17.3	Structural assessment	Evaluate structural damage to structures and liaise with Emergency Services to ensure safe working in clearing the Incident	1 hr	N/A	N/A	Inspections and surveys as required by Incident	Inspection reports showing compliance	100%
	17.4	Temporary and permanent remedy	Propose and implement temporary measures and permanent remedies or repairs to Defects arising from the Incident.	24 hrs	28 days	N/A	Review and inspection of the Incident site	Performance Section inspection records showing compliance	100%
			Ensure the structural safety of any structures affected by the Incident						

ELEMENT CATEGORY		ELEMENT	REQUIREMENT	DEFECT REMEDY PERIOD			INSPECTION AND MEASUREMENT METHOD	MEASUREMENT RECORD	TARGET
				Cat 1	Cat 1	Cat 2			
				Hazard Mitiga- tion		Perma- nent Repair			
18) CUSTOM	IER RI	ESPONSE				<u> </u>			
	18.1	Response to inquiries	Timely and effective response to customer inquiries and complaints.	48 hrs	14 days	N/A	Contact the customer within 48 hours following initial customer inquiry.	Number of responses within specified times	100%
							All work resulting from customer requests is scheduled within 48 hours of customer contact.		
							Follow-up contact with the customer within 72 hours of initial inquiry.		
							All customer concerns/requests are resolved to TxDOT's satisfaction within 2 weeks of the initial inquiry.		
	18.2	Customer contact line	Telephone line manned during business hours and 24 hour availability of messaging system. Faults to telephone line or message system rectified	24 hrs	N/A	N/A	Instances of line out of action or unmanned	Operations records showing non availability including complaints from public.	Nil
19) SWEEPIN	NG AN	D CLEANING		•	•	•			· ·
	19.1	Obstructions and debris	Roadway and clear zone free from obstructions and debris including at a minimum objects, luminaire poles, and tires.	2 hrs	N/A	N/A	Visual Inspection	Number of obstructions and debris	Nil

ELEMENT CATEGORY		ELEMENT	REQUIREMENT	DEFECT REMEDY PERIOD			INSPECTION AND MEASUREMENT METHOD	MEASUREMENT RECORD	TARGET
				Hazard Mitiga-		Cat 2 Permanent Repair			
	19.2	Sweeping	 (i) Keep all channels, hard shoulders, gore areas, ramps, intersections, islands and frontage roads swept clean, (ii) Clear and remove debris from traffic lanes, hard shoulders, verges and central reservations, footways and cycle ways (iii) Remove all sweepings without stockpiling in the right of way and dispose of at approved tip. 	24 hrs	3 days	N/A	Buildup of dirt, ice rock, debris, etc. on roadways and bridges not to accumulate greater than 24" wide or 1/2" deep	Inspection records showing compliance	100%
	19.3	Litter	 (i) Keep the Project in a neat condition, remove litter regularly (ii) Pick up large litter items before mowing operations. (iii) Dispose of all litter and debris collected at an approved solid waste site. 	24 hrs	3 days	N/A	No more than 20 pieces of litter per roadside mile shall be visible when traveling at highway speed.	Inspection records showing compliance	100%

NOTES FOR PERFORMANCE AND MEASUREMENT TABLE DURING CONSTRUCTION

¹ "Cat 1 Hazard Mitigation" shall be an action taken by DB Contractor to mitigate a hazard to Users or imminent risk of damage or deterioration to property or the environment.

² "Cat 1 Permanent Remedy" shall be an action taken by DB Contractor to restore the condition of an Element following "Cat 1 Hazard Mitigation" of a Category 1 Defect: (a) to the standard required for new construction; or (b) to a condition such that the Target is achieved for each "Measurement Record".

³ "Cat 2 Permanent Repair" shall be an action taken by DB Contractor to restore the condition of an Element for which a Category 2 Defect has been recorded: (a) to the standard required for new construction; or (b) to a condition such that the Target is achieved for each "Measurement Record".

TEXAS DEPARTMENT OF TRANSPORTATION TECHNICAL PROVISIONS

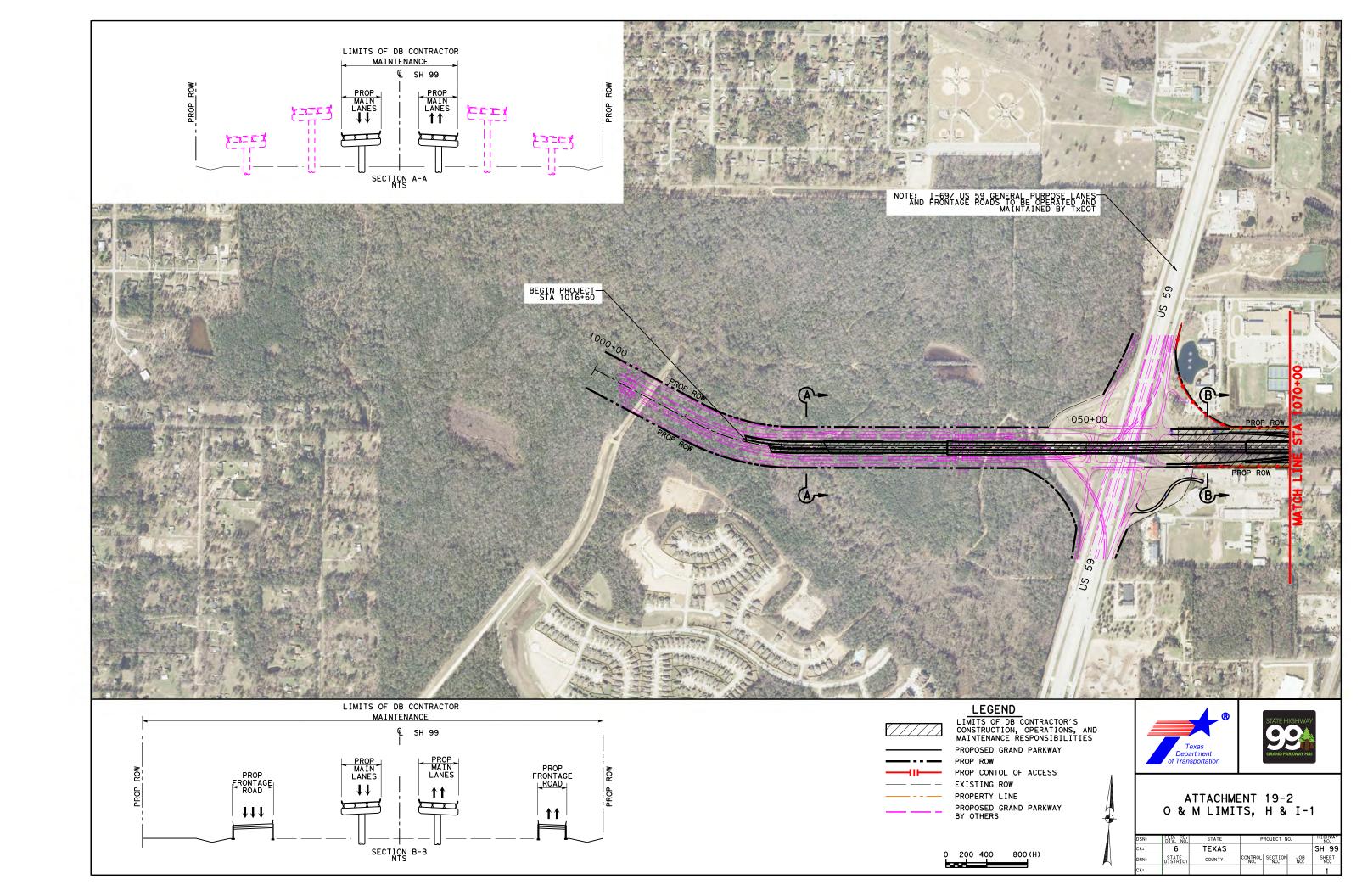
FOR

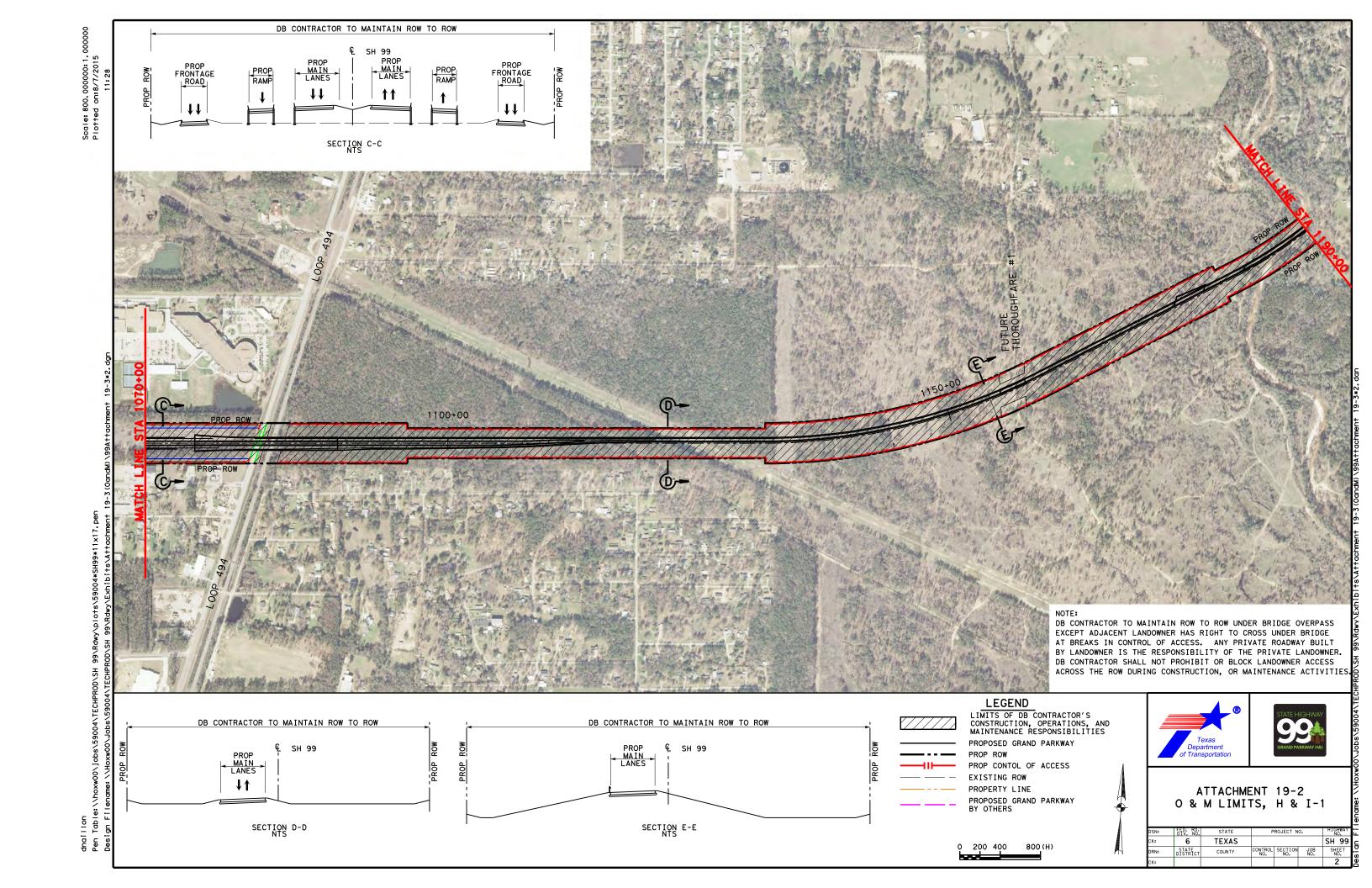
SH 99 GRAND PARKWAY SEGMENTS H, I-1 AND I-2

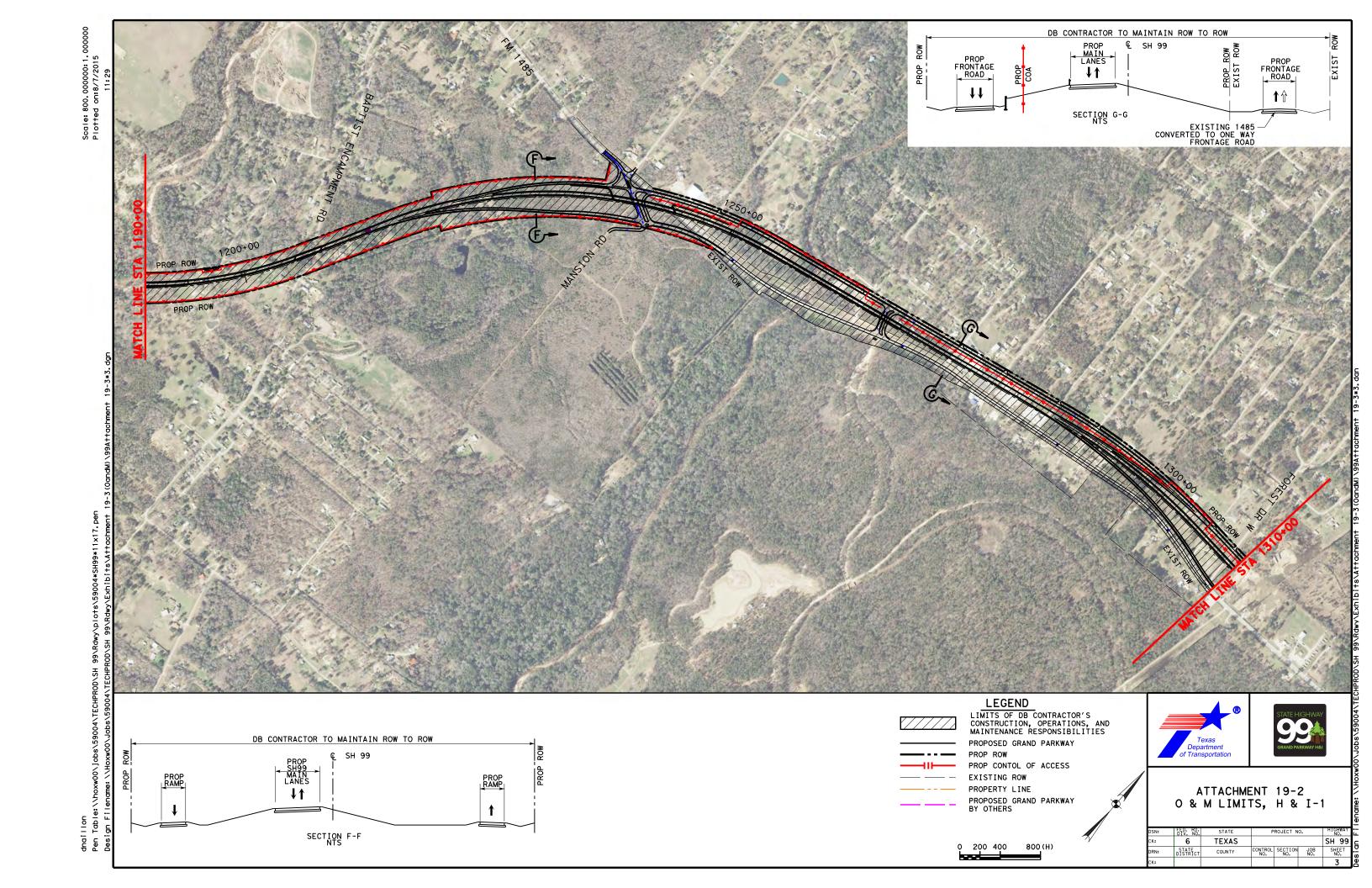
ATTACHMENT 19-2
O&M LIMITS

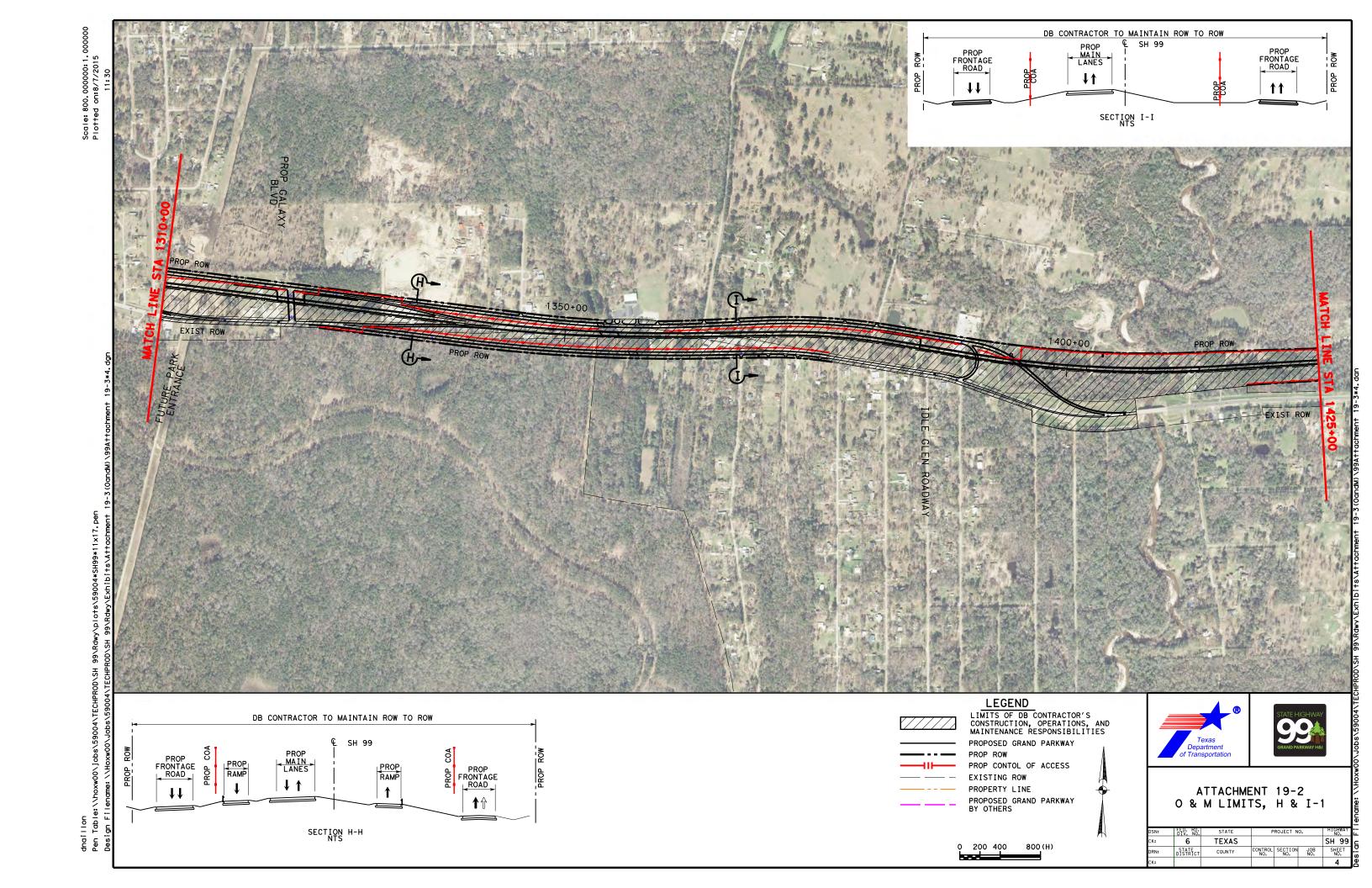
ADDENDUM #3

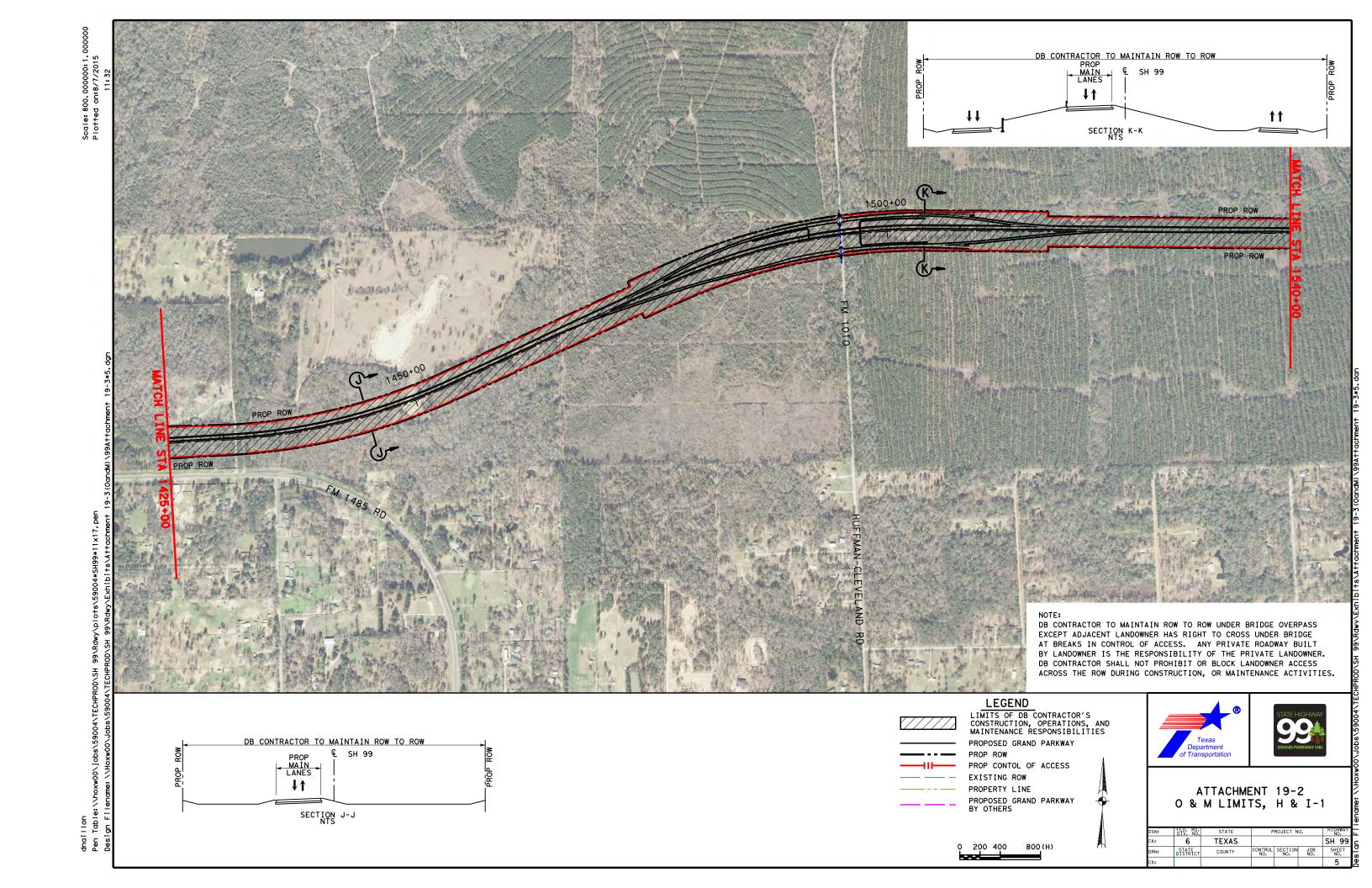
SEPTEMBER 18, 2015

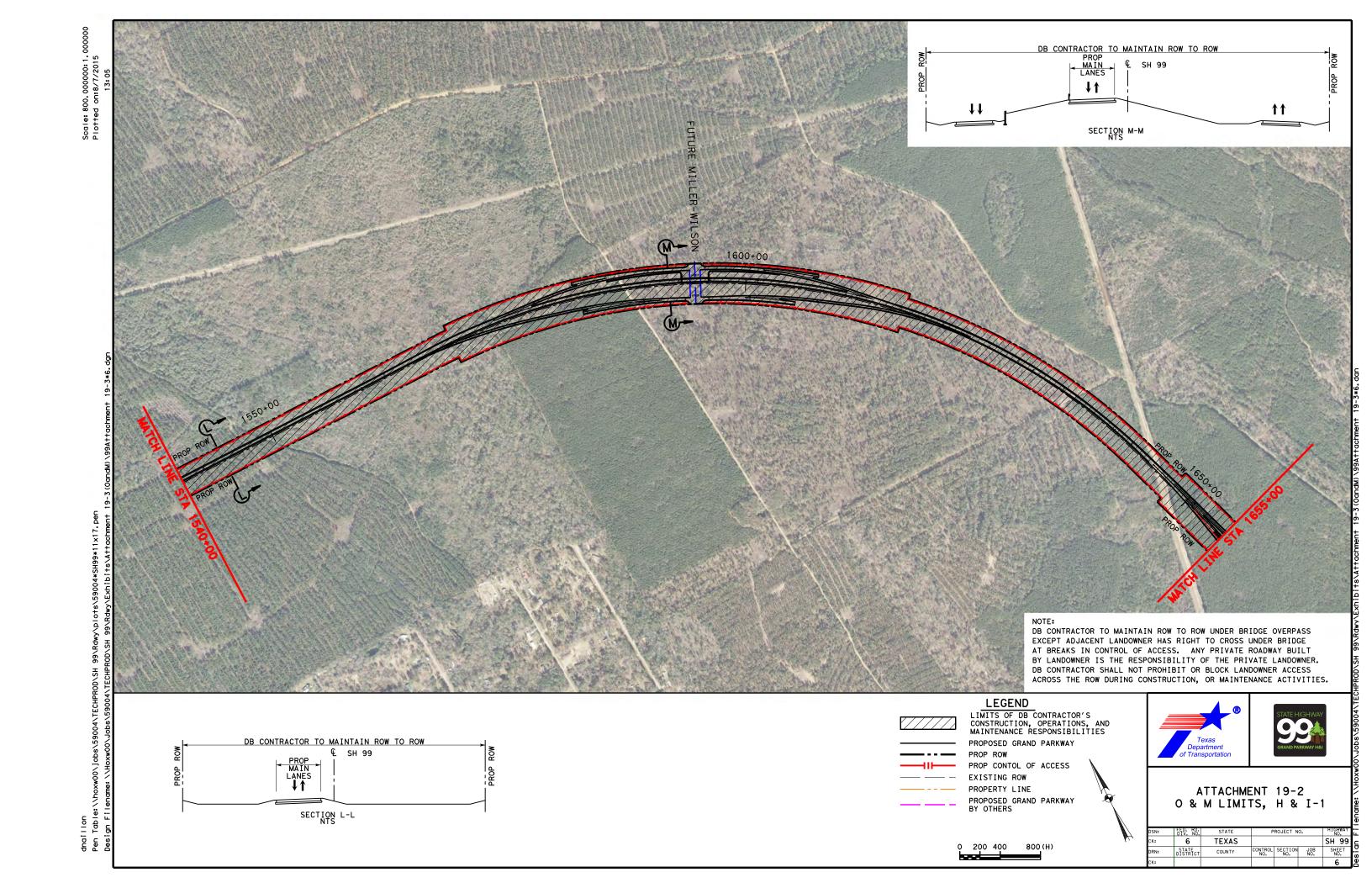


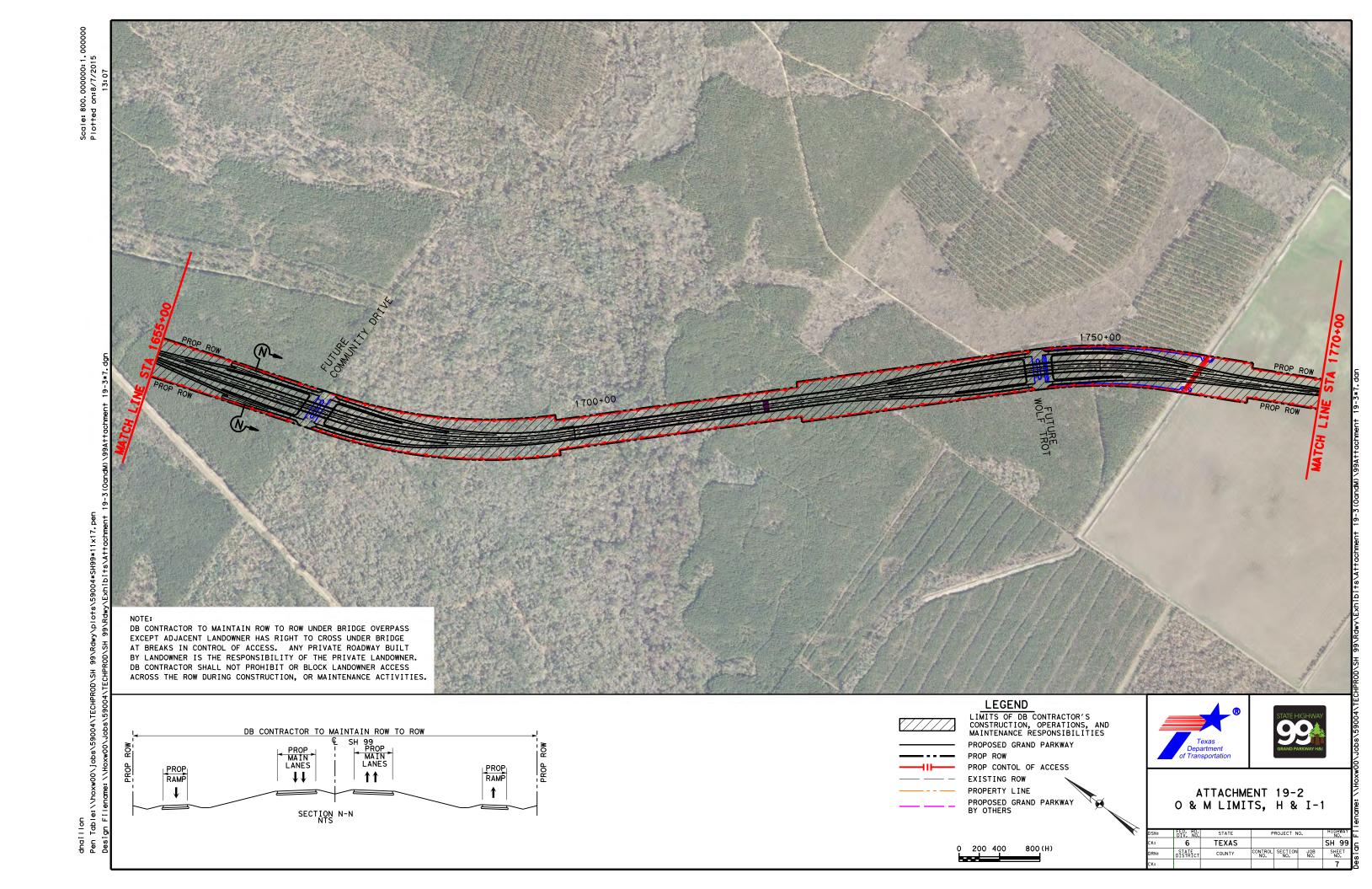


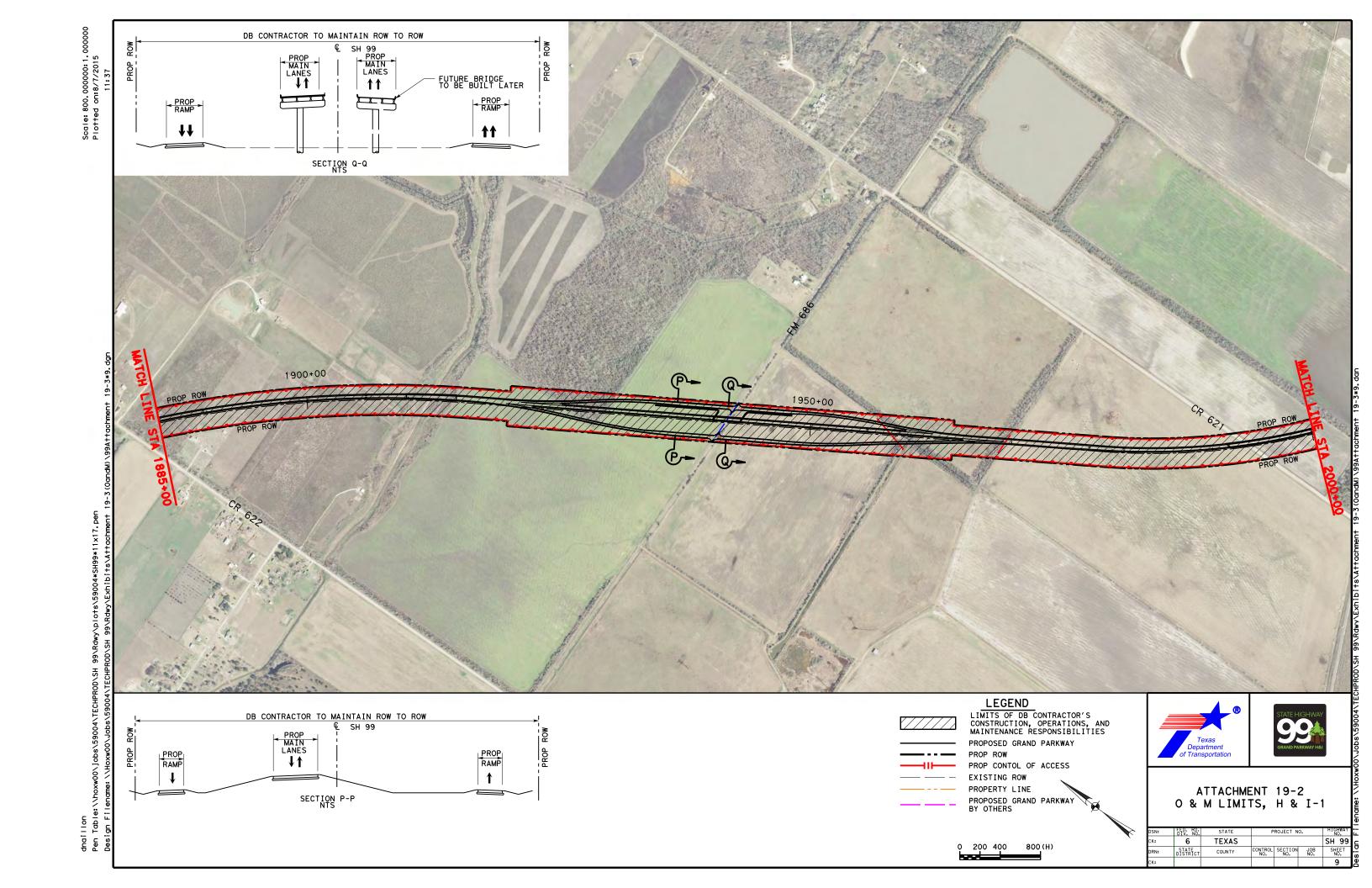


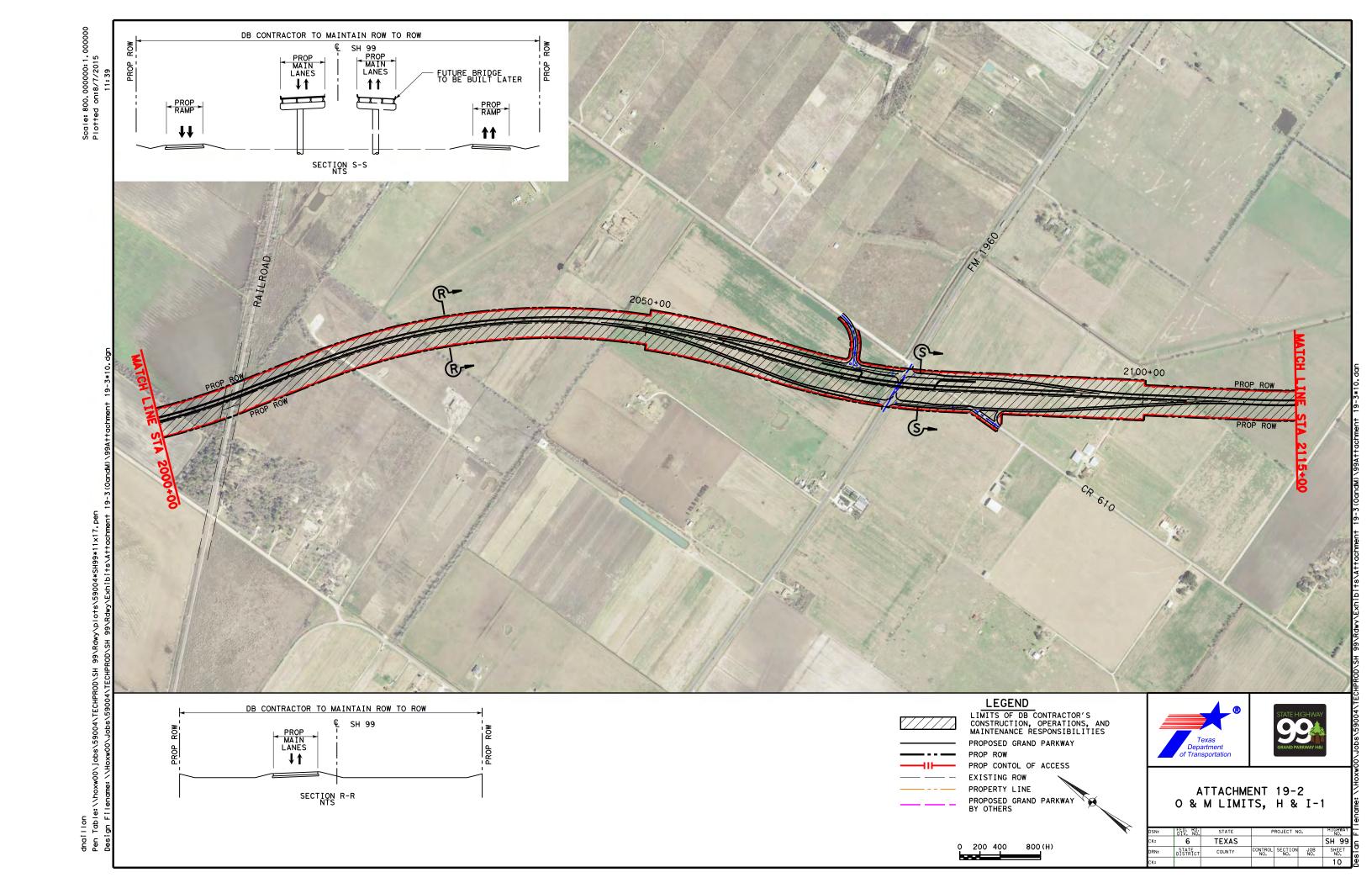


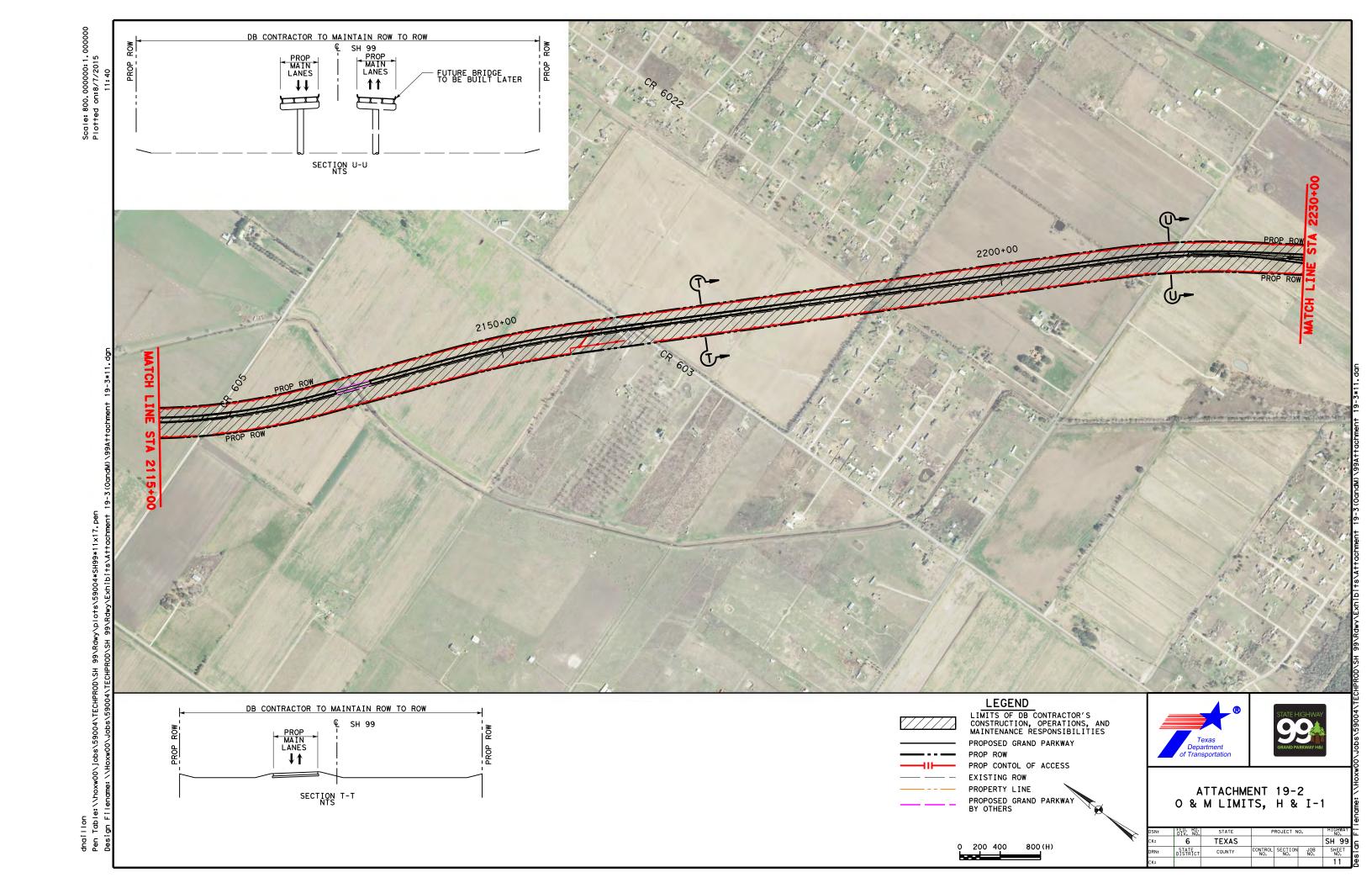






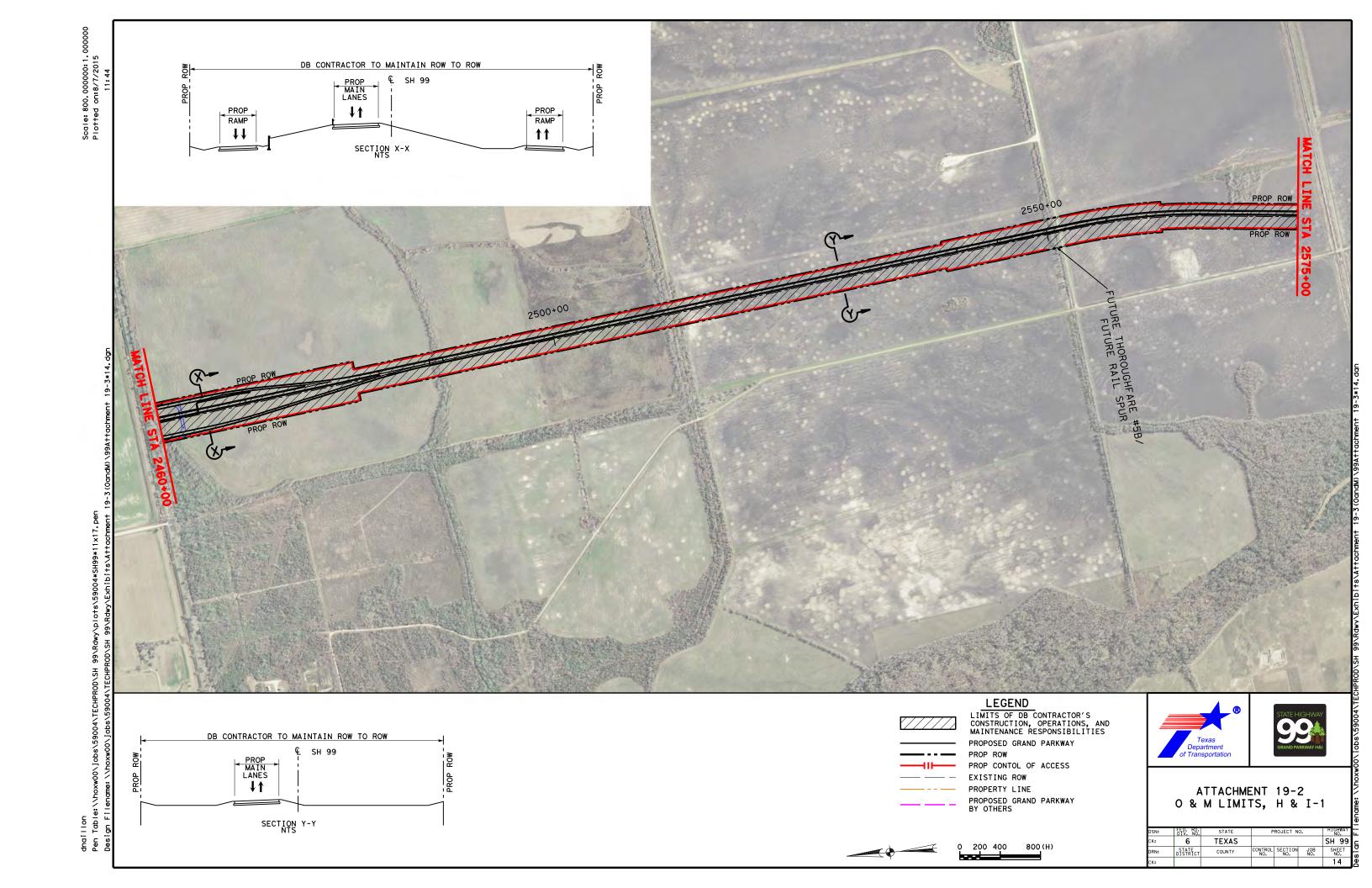




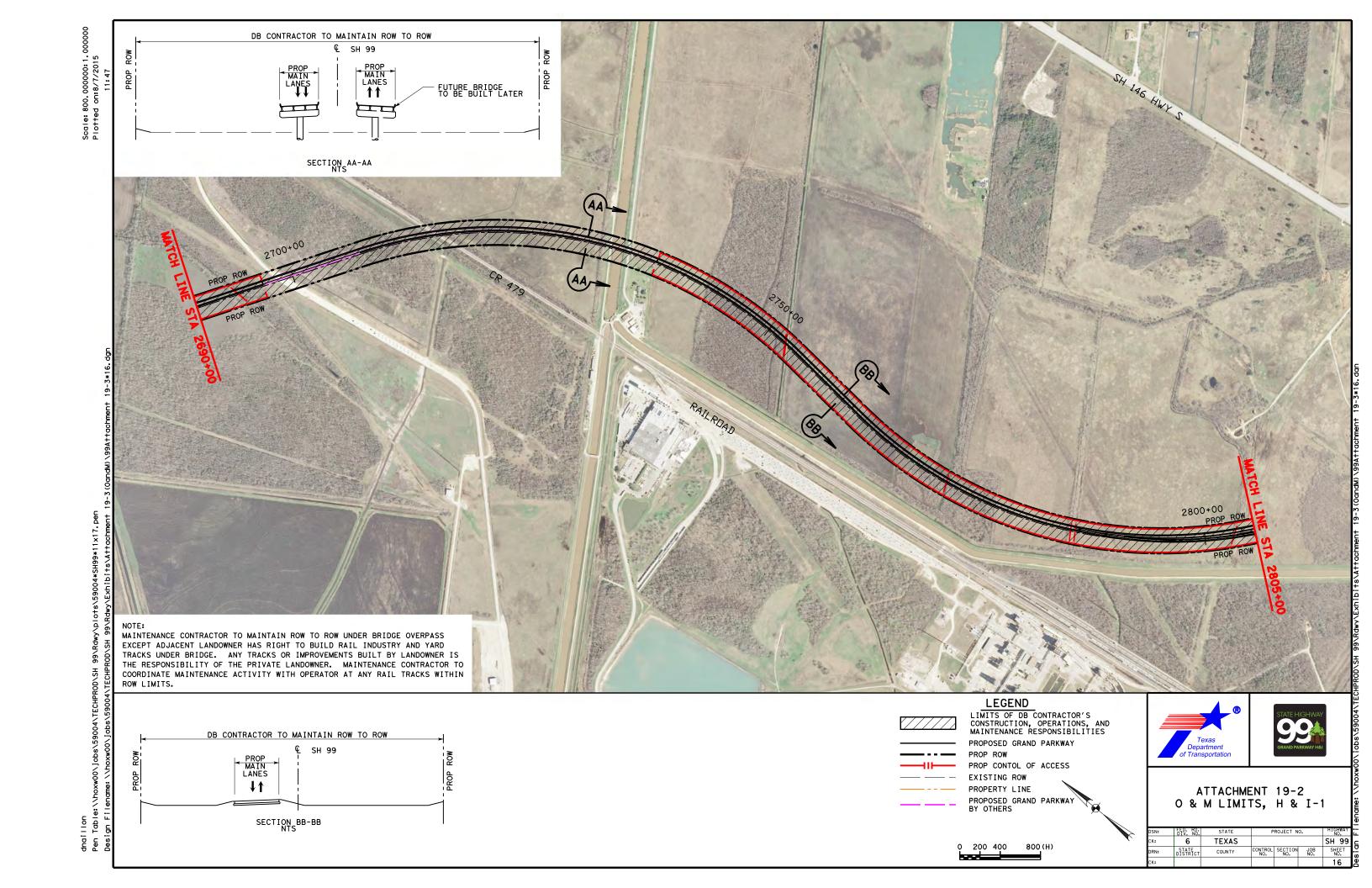


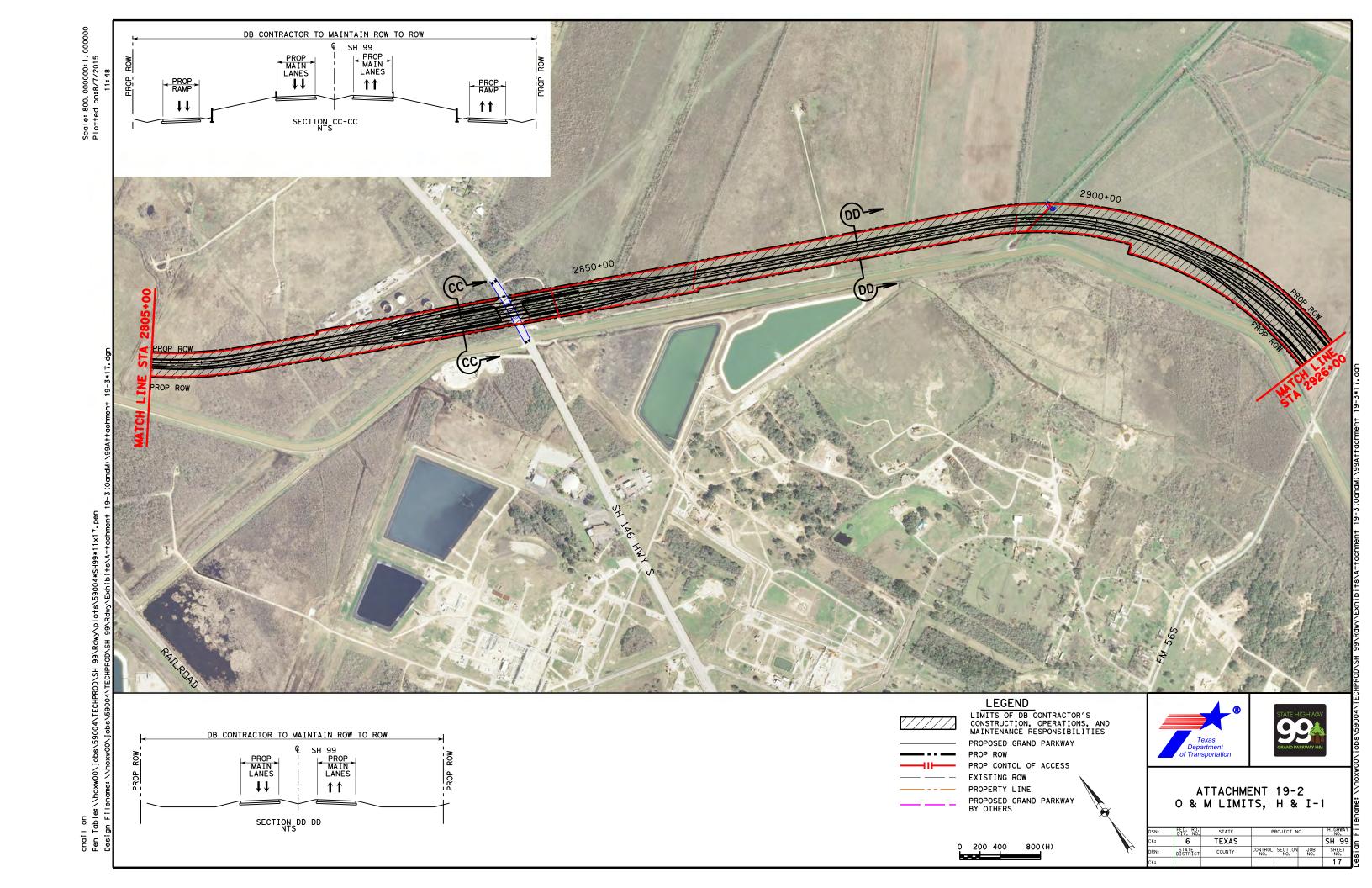
Scale: 800.000000: 1.000000 Plotted on: 8/7/2015 11:43 FUTURE THOROUGHFARE # 2350+00 PROP_RO CR 491 LEGEND
LIMITS OF DB CONTRACTOR'S
CONSTRUCTION, OPERATIONS, AND
MAINTENANCE RESPONSIBILITIES DB CONTRACTOR TO MAINTAIN ROW TO ROW PROPOSED GRAND PARKWAY PROP MAIN LANES PROP CONTOL OF ACCESS EXISTING ROW **↓**↑ ATTACHMENT 19-2 O & M LIMITS, H & I-1 PROPERTY LINE PROPOSED GRAND PARKWAY BY OTHERS SECTION W-W FED. RD.
DIV. NO.

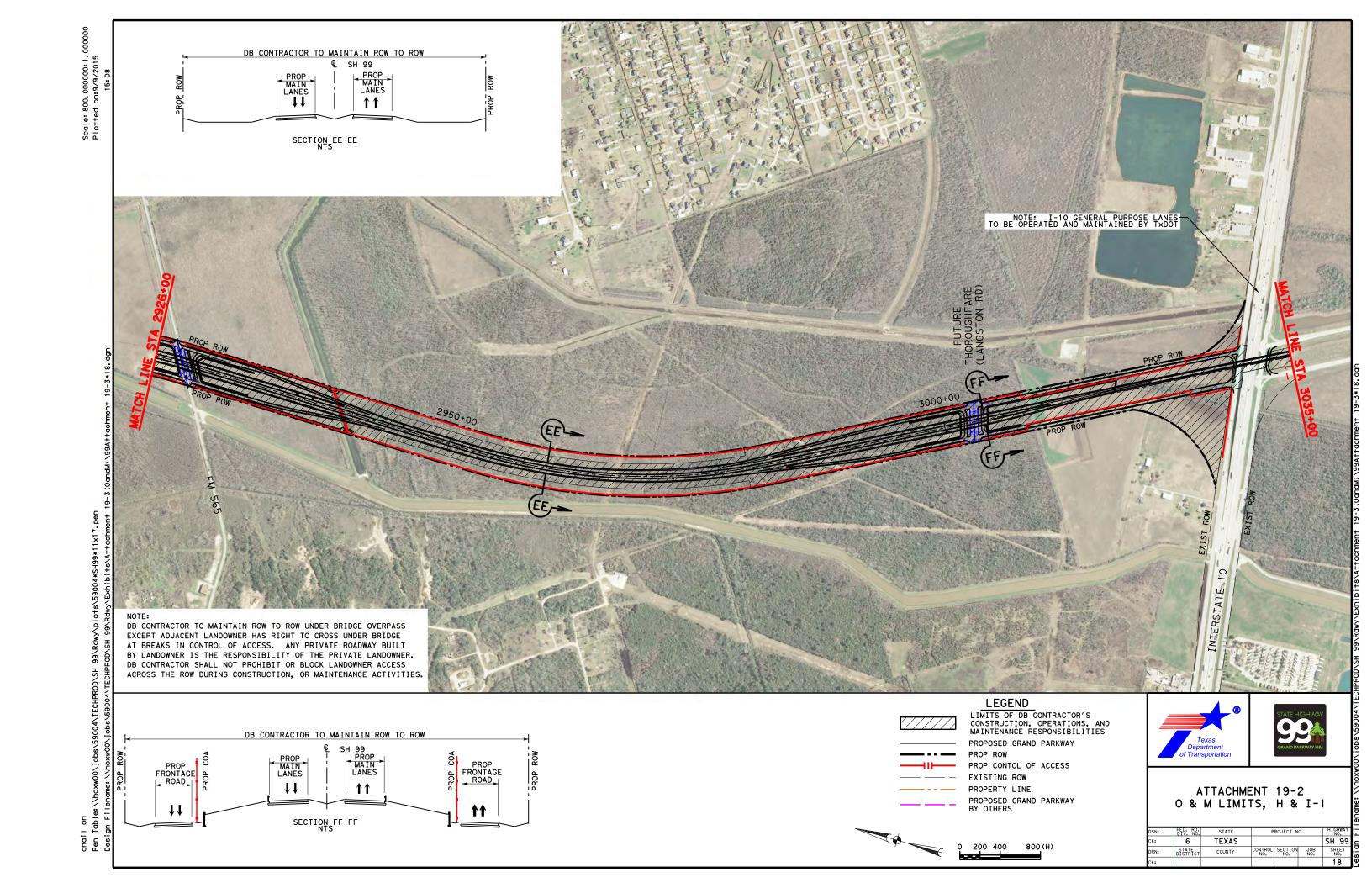
6
STATE
DISTRICT TEXAS 0 200 400 800 (H)

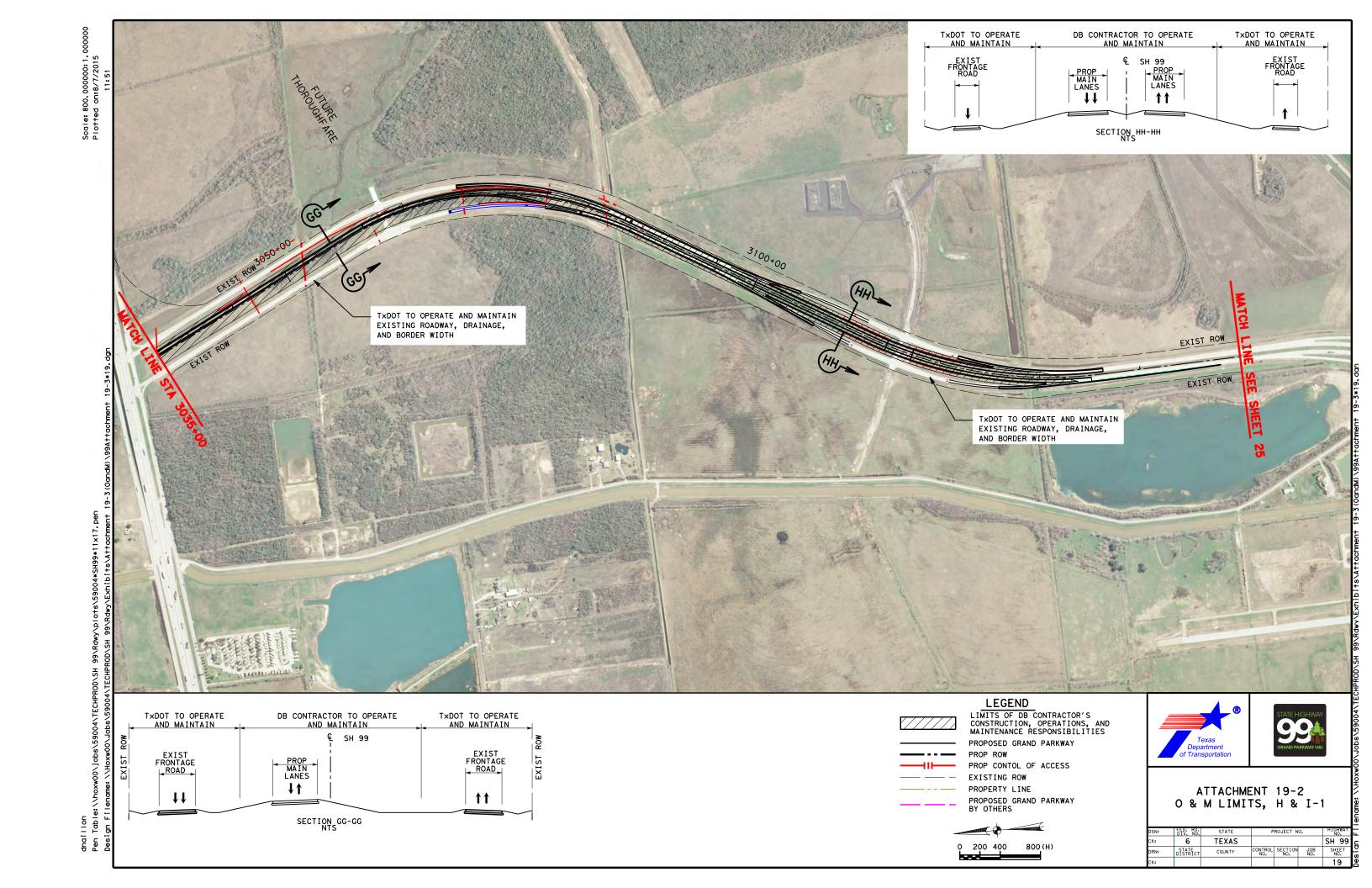


Scale: 800.000000: 1.000000 Plotted on: 8/7/2015 11:45 2600+00 LEGEND
LIMITS OF DB CONTRACTOR'S
CONSTRUCTION, OPERATIONS, AND
MAINTENANCE RESPONSIBILITIES DB CONTRACTOR TO MAINTAIN ROW TO ROW PROPOSED GRAND PARKWAY PROP ROW PROP MAIN LANES PROP CONTOL OF ACCESS EXISTING ROW **↓**↑ ATTACHMENT 19-2 O & M LIMITS, H & I-1 PROPERTY LINE PROPOSED GRAND PARKWAY BY OTHERS SECTION Z-Z FED. RD. DIV. NO. 6 STATE DISTRICT TEXAS









TXDOT TO OPERATE AND MAINTAIN EXISTING ROADWAY, DRAINAGE, AND BORDER WIDTH WESTBOUND MM 324+00 EXIST ROW 374+00 EXIST ROW LEGEND LIMITS OF DB CONTRACTOR'S CONSTRUCTION, OPERATIONS, AND MAINTENANCE RESPONSIBILITIES DB CONTRACTOR TO OPERATE AND MAINTAIN CEDAR BAYOU TO FM 1405 T×DOT TO OPERATE
AND MAINTAIN DB CONTRACTOR TO OPERATE AND MAINTAIN PROPOSED GRAND PARKWAY SH 99 PROP CONTOL OF ACCESS PROP MAIN LANES PROP MAIN LANES EXISTING ROW PROPERTY LINE ATTACHMENT 19-2 O & M LIMITS, I-2 PROPOSED GRAND PARKWAY BY OTHERS 11 11 11 11 DIV. NO.

6
STATE
DISTRICT SECTION MM-MM TEXAS 0 200 400 800 (H) COUNTY

TXDOT TO OPERATE AND MAINTAIN EXISTING ROADWAY, DRAINAGE, AND BORDER WIDTH LEGEND
LIMITS OF DB CONTRACTOR'S
CONSTRUCTION, OPERATIONS, AND
MAINTENANCE RESPONSIBILITIES TXDOT TO MAINTAIN ROW TO ROW PROP ROW EXISTING FRONTAGE ROAD SH 99 PROP CONTOL OF ACCESS EXISTING ROW PROPERTY LINE ATTACHMENT 19-2 O & M LIMITS, I-2 PROPOSED GRAND PARKWAY BY OTHERS 11 11 DIV. NO.

6
STATE
DISTRICT SECTION NN-NN TEXAS 0 200 400 800 (H) COUNTY

