

Texas Department of Transportation

DESIGN-BUILD SPECIFICATIONS Items 10-28

Attachment 12-1

Environmental Permits, Issues, and Commitments (EPIC Sheets)

During the planning phase of project development, the following Environmental Permits, Issues and Commitments have been developed during coordination with resource agencies, local governmental entities and the general public. Any change		II. Clean Water Act, Sections 401 and	d 404 Compliance - Continued:		
orders and/or deviations from the final design must be reported to the activities as additional environmental clearances may be required.	Engineer prior to the commencement of construction	project site daily to ensue co	nd qualified Contractor Responsible Pers ompliance with SW3P and TPDES General Pe hin 48 hours, in accordance with Item 5	ermit IXR 150000. Daily Monitorina	r the Reports
I. Clean Water Act, Section 402; Stormwater Pollution Prevention		5. Other Project Specific Actions	:		
Action Items Required:		1. Contractor must sweep roadv	way & remove loose aggregate along C&G u	upon completed daily operations.	
1.▼ The contractor must implement the SW3P by installing Best Management plans and maintained appropriately throughout construction. BMPs The SW3P may need to be revised as necessary as construction programment.	must be in place prior to the start of construction.	2. Contractor shall not place	removed aggregate along adjacent grass	areas.	
2. For all construction PSL's off the ROW, the contractor must certinegulations pertaining to the preservation of cultural resources,	y compliance with all applicable laws, rules and natural resources and the environment.	III. Cultural Resources			
3. \blacksquare Based on the acreage of impact, select the appropriate box below:		Action Items Required:	☐ No Action Required		
This project will disturb less than 1 acre of soil and is not therefore, a NOI and TPDES Site Notice are not required for th or	part of a larger common plan of development; is project.	1.X Refer to the 2014 TxDOT Standa Bridges, Item 7.7.1 in the e	and Specifications For Construction And I event historical issues or archeological of artifacts (bones, burnt rock, flint,	artifacts are found during constru	iction.
This project will disturb equal to or more than 1 acre of soil required but a TPDES Site Notice is required. The Construction the construction site in a publicly accessible location for re	Site Notice (CSN) is required to be posted at	area and contact the Engineer 2. Other Project Specific Actions	immediately.	sorter y, eros y soude work in the im	illed rate
This project will disturb equal to or more than 5 acres of soi The NOI and Site Notice are required to be posted at the const	l and will require a NOI and TPDES Site Notice. ruction site in a publicly accessible location.				
4.▼ Need to address MS4 requirements ☐ MS4 requirements requirements ☐ MS4 requirements requirements ☐ MS4 requirements requirements ☐ MS4 requirements requirements for the control of t	pt needed				
II. Clean Water Act, Sections 401 and 404 Compliance		IV. Vegetation Resources			
Action Items Rquired: No Action Required		Action Items Required:	☐ No Action Required		
1. Filling, dredging or excavating in any water bodies, rivers, creek unless specified in the USACE permit and approved by the Engineer mitigation plans, and BMPs required by the NWP as regulated by the	s, streams, wetlands or wet areas is prohibited The contractor shall adhere to all agreements.	install temporary or permanent	DOT Standard Specifications; Item 164 - seeding for erosion control as shown o pof right of way where possible. (Requ	in the plans or as directed by the E	de and .ngineer
The Contractor must adhere to all of the terms and conditions asso		2. In accordance with Executive 0 scaping, native species of pla for rural roadways. (Required	order 13112 on invasive species and the unts shall be used for all seeding and r	Executive Memorandum on Beneficial eplanting of right of way where pos	Land- ssible
No Permit Required			sible throughout the project and minimiz	e clearing, arubbing and excavation	ı within
☐ Nationwide Permit 14 - PCN not Required (less than 1/10th acre	waters or wetlands affected)	stream banks, bed and approach	sections.	e oreal mg, grabbing and executation	
☐ Nationwide Permit 14 - PCN Required (1/10th to <1/2 acre, 1/3	in tidal waters)	4. Other Project Specific Actions	s:		
☐ Individual 404 Permit Required		1. Palm tree relocation to be	done according to TxDOT District planti	ing and establishment details	
Other Nationwide Permit Required: NWP#		2.	morade vegerarive watering.		
2. The contractor is responsible for obtaining new or revised Section construction methods that change Impacts To Waters Of The U.S., in the water quality of the State will be maintained and not degraded	cluding wetlands. The Contractor will ensure that	۲.			
3. Best Management Practices for applicable Section 401 General Cond	tions:				
General Condition 12 - Categories I and II BMPs required					
Category I (Erosion Control) Temporary Vegetation Blankets, Matting Diversion Dike Mulch Erosion Control Compost	■ Mulch Filter Berms and/or Socks □ Compost Filter Berms and/or Socks □ Compost Blankets			Texas Department of Transp	ortation
Sodding				PHARR DISTRICT	
Category II (Sedimentation Control)	_			ENVIRONMENTAL PERM	AITS,
X Silt Fence ☐ Hay (Straw) Bale Dike ☐ Rock Berm ☐ Brush Berms	Mulch Filter Berms and/or Socks	Pharr District Contact No. 956-702-6100	Revised 01/30/2017	ISSUES AND COMMITM	MENTS
☐ Triangular Filter Dike ☐ Sediment Basins	Stone Outlet Sediment Traps	BMP: Best Management Practice	Abbreviations NWP: Nationwide Permit	(EPIC)	
☐ Sand Bag Berm ☐ Erosion Control Compost		CGP: Construction General Permit	PCN: Pre-Construction Notification		1 05
General Condition 21 - Category III BMPs required Category III (Post-Construction TSS Control)		DSHS: Texas Department of State Health Services FEMA: Federal Emergency Management Agency FHWA: Federal Highway Administration MOA: Memorandum of Agreement	SPCC: Spill Prevention Control and Countermeasure SW3P: Storm Water Pollution Prevention Plan	FED. RD. PROJECT NO.	HIGHWA NO.
☐ Vegetative Filter Strips☐ Retention/Irrigation☐ Grassy Swales	☐ Mulch Filter Berms and/or Socks☐ Compost Filter Berms and/or Socks	MOA: Memorandum of Agreement MOU: Memorandum of Understanding	THC: Texas Historical Commission TPDES:Texas Pollutant Discharae Flimination System	6	IH2/69
☐ Extended Detention Basin ☐ Vegetation-Lined Ditches	☐ Sand Filter Systems	MOU: Memorandum of Understanding MS4: Municipal Separate Stormwater Sewer System MSAT: Mobile Source Air Toxic	TPWD: Texas Parks and Wildlife Department TXDOT:Texas Department of Transportation	TEXAS PHR HIDALGO	SHEET
☐ Constructed Wetlands ☐ Erosion Control Compost	☐ Sedimentation Chambers	MSAT: Mobile Source Air Toxic MBTA: Migratory Bird Treaty Act NOI: Notice of Intent NOT: Notice of Termination	PSL: Project Specific Location SPCC: Spill Prevention Control and Countermeasure SW39: Storm Water Pollution Prevention Plan ICEQ: Texas Commission on Environmental Quality IHC: Texas Historical Commission IPDES: Texas Pollutant Discharge Elimination System IPWD: Texas Parks and Wildlife Department IXDOT: Texas Department of Transportation IAE: Inreatened and Endangered Species USACE:U.S. Army Corp of Engineers USFWS:U.S. Fish and Wildlife Service	CONTROL SECTION JOB 0039 17 175	NO.

XXX

-×

—×

V. Federal Listed, and Proposed Threatened and Endangered Species, Critical Habitat, State Listed Species, Candidate Species and Migratory Birds	VI. Hazardous Materials on Contamination Issues - Continued:	
Action Items Required: No Action Required	2. Does the project involve any bridge class structure rehabilitat not including box culverts)?	on or replacements (bridge class structures
Under the Migratory Bird Treaty Act (MBTA) of 1918, codified at 16 U.S.C. § 703-712 and as enforced by the USFWS, the proposed construction work will not remove active nests from bridges, trees, ground and other structures during migratory bird nesting season, (February 1st. through October 1st.). If the Contractor needs to perform work within the right of way during nesting season, a qualified Biologist shall conduct a survey to determine if active nests are present. If present, the Contractor shall maintain a buffer zone around the nest(s) as directed by the Biologist. The buffer zone will be protected from clearing and disturbance until such time as the Biologist has determined that the nest(s) is no longer active. Prior to the nesting season, existing bridges and culverts should be treated against migratory bird nesting by utilizing Bird Exclusion Methods. Bird Exclusion Methods should be monitored and maintained throughout the nesting season. Refer to Standard Bird Exclusion Details. 2. ▼ There is the potential for the presence of Federally-listed and state-listed species & species of concern in the project area and state law prohibits the taking (incidental or otherwise) of state-listed species. Taking is defined as the collection, hooking, hunting, netting, shooting, or share by any means or devices. If any listed species are observed, cease work in the immediate area, do not disturb species or habitat and contact the Engineer immediately. 3. ▼ Other Project Specific Actions: 1. The following Federally-listed and State-listed may occur in the project limits: Red-crowned Parrot, American Peregrine Falcon, Artic Peregrine Falcon, Sennett's Hooded Oriole, Western Burrowing Owl, Cove myotis bat, Black-striped snake, Blacked-spotted newt, South Texas siren (Large Form), and Wright's trichocoronis.	Yes No If "No", then no further action required. If "Yes", then TxDOT is responsible for completing an asbestos of the asbestos inspection positive (is asbestos). Yes No If "Yes", then TxDOT must retain a Texas Department of State Head consultant to assist with the notification, develop abatement/mactivities as necessary. The notification form to DSHS must be prior to scheduled abatement activities and/or demolition. If "No", then TxDOT is still required to notify DSHS 15 working Only LCP detected: 2nd Street over US83 I-2 I-69C I-2 WB DC Ramp Conn I-69C NB I-69C I-2 EB DC Ramp Conn I-69C NB I-69C	alth Services (DSHS) licensed asbestos itigation procedures, and perform management postmarked at least 15 working days
2. Please see attached TPWD supplemental BMP sheets	4. The Contractor is responsible for providing the date(s) for at careful coordination between the Engineer and an Asbestos Consu	patement activities and/or demolition with ultant in order to minimize construction
	delays and subsequent claims.	
VI. Hazardous Materials on Contamination Issues	VII. Other Environmental Issues	
Action Items Required: No Action Required Required	Action Items Required:	
Comply with the Hazard Communication Act (HCA) for personnel who will be working with hazardous materials by conducting safety meetings prior to beginning construction and making workers aware of potential hazards in the workplace. Ensure that all workers are provided with personal protective equipment appropriate for any hazardous materials used.	1. 🗷 Air	
Obtain and keep on-site Material Safety Data Sheets (MSDS) for all hazardous products used on the project, which may include but are not limited to the following categories: Paints, acids, solvents, asphalt products, chemical additives, fuels and concrete curing compounds or additives. Provide protected storage, off bare ground and covered, for products which may be hazardous. Maintain product labelling as required by the HCA.	Contractor shall practice common dust control techniques such as surfac unpaved road surfaces and vehicle speed reduction shall be implemented during construction.	e chemical treatment or watering of to minimize and prevent airborne dust
Maintain an adequate supply of on-site spill response materials as indicated in the MSDS. In the event of a spill, take immediate action to mitigate the spill as indicated in the MSDS and in accordance with safe work practices. Contact the TxDOT Pharr District Spill Coordinator immediately. The Contractor shall be responsible for the proper containment and cleanup of all product spills.	Contractor should minimize MSAT by utilizing measures to encourage use of EPA required cleaner diesel fuels, limits on idling, increase use of cleaner burning diesel engines, and other emission limitation techniques, as appropriate.	
Contact the Engineer if any of the following are detected:		
 Dead or distressed vegetation (identified as not normal) Trash piles, drums, canisters, barrels, etc. 		
 Undesirable smells or odors Evidence of leaching or seepage of contaminant substances 		Taura Dagartmant of Tananastation
Any other evidence indicating possible hazardous materials or contamination discovered on site.		Texas Department of Transportation PHARR DISTRICT
1.X If potentially hazardous material and/or contaminated media (i.e.: soil, groundwater, surface water, sediment, building materials) are unexpectedly encountered during construction, assure that such materials and contamination are handled according to applicable federal and state regulations, cease work in the immediate area and		ENVIRONMENTAL PERMITS,
contact the Engineer immediately.	Pharr District Contact No. 956-702-6100 Revised 01/30/2017	ISSUES AND COMMITMENTS
	List of Abbreviations	
	BMP: Best Management Practice NWP: Nationwide Permit CGP: Construction General Permit PCN: Pre-Construction Notification	(EPIC)
	CRPe: Contractor Responsible Person Environmental DSHS: Texas Department of State Health Services FEMA: Federal Emergency Management Agency SW3P: Storm Water Pollution Prevention Plan	SHEET 2 OF 2
	■ FHWA: Federal Highway Administration ■ TCEQ: Texas Commission on Environmental Quality	FED. RD. PROJECT NO. HIGHWAY NO.
	MOU: Memorandum of Understanding TPDES:Texas Pollutant Discharge Elimination System MS4: Municipal Separate Stormwater Sewer System TPWD: Texas Parks and Wildlife Department	STATE DISTRICT COUNTY
	MSAT: Mobile Source Air Toxic TxDOT:Texas Department of Transportation MBTA: Migratory Bird Treaty Act T&E: Threatened and Endangered Species	TEXAS PHR HIDALGO CONTROL SECTION JOB SHEET NO.
	NOI: Notice of Intent NOT: Notice of Termination USACE: U.S. Army Corp of Engineers USFWS: U.S. Fish and Wildlife Service	0039 17 175 XXX

X

-×

X

TPWD BMPs

×

The Programmatic Agreement defines Best Management Practices (BMPs) to be implemented by Texas Department of Transportation (TxDOT) per §2.213 (Programmatic Agreements) of the 2017 Memorandum of Understanding (MOU) between TxDOT and Texas Parks and Wildlife Department (TPWD). These BMPs are measures that TxDOT and TPWD agree will result in avoidance and minimization of potential impacts to natural resources and in some cases apply to particular types of TxDOT

The purpose of this section is to provide BMPs to minimize impacts to species or groups of species. Implementation of these BMPs by TxDOT eliminates the need for coordination under §2.206(1) of the MOU, except as noted.

Due diligence should be used to avoid killing or harming any wildlife species in the implementation of TxDOT projects.

■ Bird BMPs (Required)

In addition to complying with the Migratory Bird Treaty Act (MBTA) perform the following BMPs:

- Prior to construction, perform daytime surveys for nests including under bridges and in culverts to determine if they are active before removal. Nests that are active should not be disturbed.
- Do not disturb, destroy, or remove active nests, including ground nesting birds, during the nesting season.
- Avoid the removal of unoccupied, inactive nests, as practi-
- Prevent the establishment of active nests during the nesting season on TxDOT owned and operated facilities and structures proposed for replacement or repair.
- Do not collect, capture, relocate, or transport birds, eggs, young, or active nests without a permit.

☐ Bald Eggle (Haligeetus /eucocephalus)

☐ Bird BMPs and Bald and Golden Eagle Protection Act compliance

Reddish Egret (Egretta rufescens) or ☐ White-faced Ibis (Pleaadis chihi)

☐ Bird BMPs unless project is within 300 meters (984 feet) of a known colonial water bird rookery then coordinate with TPWD.

☐ Rookeries (Recommendations)

In general, nesting dates for herons and egrets range from early February to late August in Texas, depending on the species. Great Blue Herons (GBHE) are usually the first to nest. When GBHE get disrupted from the nest and abandon nesting, then the other species of herons and egrets may not attempt to nest at the colony that year. Breeding dates for rookery species are approximately as follows:

	Species	Dates
	Cattle Egret	Early April to late October
	Little Blue Heron	Late March to late July
	Snowy Egret	Late March to early August
	Great Egret	Early March to early August
	Black-crowned Night Heron	Early February to late July
	Great Blue Heron	February to late August

☐ Rookeries (Recommendations) (Continued) Vegetation clearing in a primary buffer area of 300 meters (984 feet) from a heronry periphery should be avoided. Utilizing areas that have already been cleared within this buffer area may be acceptable depending on site-specific characteristics. Additionally, human foot-traffic or machinery use should not occur within this buffer area during the nesting season. Clearing activities or construction using heavy machinery in a secondary buffer area of 1,000 meters (3,281 feet) from the heronry periphery should be avoided during the breeding season (courting and nesting). X Bat BMPs (Required) To determine the appropriate BMP to avoid or minimize impacts to bats, review the habitat description for the species of interest on the TPWD Rare, Threatened, and Endangered Species of Texas by County List or other trusted resources. All bat surveys and other activities that include direct contact with bats shall comply with TPWD' recommended white-nose syndrome protocols located on the TPWD Wildlife Habitat Assessment Program website under "Project Design and Construction". The following survey and exclusion protocols should be followed prior to commencement of construction activities. For the purposes of this document, structures are defined as bridges, culverts (concrete or metal), wells, and buildings. For activities that have the potential to impact structures, cliffs or caves, or trees; a qualified biologist will perform a habitat assessment and occupancy survey of the feature(s) with roost potential as early in the planning process as possible or within one year before project letting. For roosts where occupancy is strongly suspected but unconfirmed during the initial survey, revisit feature(s) at most four weeks prior to scheduled disturbance to confirm absence ☑ If bats are present or recent signs of occupation (i.e., piles) of guano, distinct musky odor, or staining and rub marks at potential entry points) are observed, take appropriate measures to ensure that bats are not harmed, such as implementing nonlethal exclusion activities or timing or phasing of construction. Exclusion devices can be installed by a qualified individual between September 1 and March 31. Exclusion devices should be used for a minimum of seven days when minimum nighttime temperatures are above 50°F and minimum daytime temperatures are above 70°F. Prior to exclusion, ensure that alternate roosting habitat is available in the immediate area. If no suitable roosting habitat is available, installation of alternate roosts is recommended to replace the loss of an occupied roost. If alternate roost sites are not provided, bats may seek shelter in other inappropriate sites, such as buildings, in the surrounding area. See Additional Bat BMPs (Recommendations) for recommended acceptable methods for excluding bats from structures. If feature(s) used by bats are removed as a result of construction, replacement structures should incorporate bat-friendly design or artificial roosts should be constructed to replace these features, as practicable. Conversion of property containing cave or cliff features to transportation purposés should be avoided where feasible.

■ Bat BMPs (Required)(Continued)

- 🛮 Avoid unnecessary removal of dead fronds on native and ornamental palm trees in south Texas (Cameron, Hidalgo, Willacy, Kenedy, Brooks, Kleberg, Nueces, and San Patricio counties) from April 1st through October 31st. If removal of dead fronds is necessary at other times of the year, limit frond removal to extended warm periods (nighttime temperatures: 55°F for at least two consecutive nights), so bats can move away from the disturbance and find new roosts.
- Large hollow trees, snags (dead standing trees), and trees with shaggy bark should be surveyed for colonies and, if found, should not be disturbed until the bats are no longer occupying these features. Post-occupancy surveys should be conducted by a qualified biologist prior to tree removal from the landscape. Retain mature, large diameter hardwood forest species and
- native/ornamental palm trees where feasible.
- In all instances, avoid harm or death to bats. Bats should only be handled as a last resort and after communication with TPWD.

\neg					
	Movican	Long-tongues	Ra+	(Choeronycteris mexicano	7/
	MEXICUL	TOUR TOURS	DUL	-16/108/01/186/8/13 //8/160//6	//

Avoid unnecessary Bot BMPs.	impacts	10	cacti	and	agave	species
Bat BMPs.						

☐ Additional Bat BMPs (Recommendations)

- ☐ Bat surveys of structures should include visual inspections of structural fissures (cracked or spalled concrete, damaged or split beams, split or damaged timber railings), crevices (expansion joints, space between parallel beams, spaces above supports piers), and alternative structures (drainage pipes, bolt cavities, open sections between support beams, swallow nests) for the presence of bats.
- ☐ Before excluding bats from any occupied structure, bat species, weather, temperature, season, and geographic location must be incorporated into any exclusion plans to avoid unnecessary harm or death to bats. Winter exclusion must entail a survey to confirm either, 1) bats are absent or 2) present but active (i.e. continuously active - not intermittently active due to arousals from hibernation).
- Avoid using materials that degrade quickly. like paper. steel wool or rags, to close holes.
- Avoid using products or making structural modifications that may block natural ventilation, like hanging plastic sheeting over an active roost entrance, thereby altering roost microclimate.
- Avoid using chemical and ultrasonic repellents. Avoid use of silicone, polyurethane or similar non-water-based
- caulk products. Avoid use of expandable foam products at occupied sites.
- Avoid the use of flexible netting attached with duct tape.



EPIC SHEET SUPPLEMENTALS TPWD BMPs

SHEET 1 OF 3

HIGHWAY

IH2/69C

SHEET NO.

XXX

List of Abbreviations Best Management Practice MSAT: Mobile Source Air Toxic CCP: Construction General Permit CRPe: Contractor Responsible Person Environmental MBTA: Migratory Bird Treaty Act NOI: Notice of Intent NOI: Notice of Termination

Texas Department of State Health Services

FEMA: Federal Emergency Management Agency FHWA: Federal Highway Administration Memorandum of Agreement Memorandum of Understanding

PCN: Pre-Construction Notification
PSL: Project Specific Location Spill Prevention Control and Countermeasure Municipal Separate Stormwater Sewer System SW3P: Storm Water Pollution Prevention Plan

NWP: Nationwide Permit

Pharr District Contact No. 956-702-6100

THC: Texas Historical Commission TPDES:Texas Pollutant Discharge Elimination System IPWD: Texas Parks and Wildlife Department [xDOT: Texas Department of Transportation T&E: Threatened and Endangered Species USACE: U.S. Army Corp of Engineers
USFWS: U.S. Fish and Wildlife Service

Revised 07/12/2017

[CEQ: Texas Commission on Environmental Quality PROJECT NO. 6 STATE DISTRICT COLINTY PHR HIDALGO TEXAS CONTROL SECTION JOB 0039 17 175

NWP: Nationwide Permit

PCN: Pre-Construction Notification
PSL: Project Specific Location

SW3P: Storm Water Pollution Prevention Plan

Spill Prevention Control and Countermeasure

STATE

TEXAS

CONTROL

0039

PHR

SECTION

17

HIDALGO

175

JOB

SHEET NO.

XXX

TxDOT:Texas Department of Transportation

T&E: Threatened and Endangered Species USACE:U.S. Army Corp of Engineers USFWS:U.S. Fish and Wildlife Service

FEMA: Federal Emergency Management Agency
FHWA: Federal Highway Administration
MOA: Memorandum of Agreement

Municipal Separate Stormwater Sewer System

Memorandum of Understanding

X

☐ Sheep Frog (Hypopachus variolosus)	☐ <u>Stream Crossings (Recommendations)</u>		☐ <u>Invasive Species BMPs (Recommer</u>	ndations)
Minimize disturbance to burrows or downed woody debris. Water Quality BMPs. Amphibian BMPs. South Texas Siren (Large Form) (Siren sp 1) Minimize impacts to warm, shallow waters with vegetative cover such as ponds and ditches. Water Quality BMPs. Amphibian BMPs. Freshwater Mussel BMPs (Required) When work is in the water; survey project footprints for state	flows but provide conveyance culverts placed at higher el Bottomless culverts are reco aquatic wildlife passage in less culverts are not feasib fish passage is recommended. Avoid placing riprap across alternative stabilization su stabilization methods includ combination of vegetative an or other bank stabilization ment should not impede the m wildlife underneath the brid be buried, back-filled with	d culverts that concentrate low of higher flows through staggered evations is recommended. mmended to allow for fish and other the low flow channel. If bottomle, making a low flow channel for	mussels on http://texasin specified in 31 TAC §57.5 regarding prevention of machinery, equipment, or waters should follow cleat potential spread of invasional Care should be taken to a plants (such as Giant Safoil, Water Lettuce, and bodies into areas not cur ment/vehicles coming in a prevent the potential Colonization by invasive disturbed sites in terres	avoid the spread of aquatic invasive Ivinia, Hydrilla, Hyacinth, Watermil- Alligatorweed) from infested water crently infested. All machinery/equip- contact with waters containing aquatic could follow clean/drain/dry protocols spread of invasive plants. plants should be actively prevented on strial habitats. Vegetation management
listed species where appropriate habitat exists. When work is in the water and mussels are discovered during surveys; relocate state listed and SGCN mussels under TPWD authorization and implement Water Quality BMPs. When work is adjacent to the water; Water Quality BMPs implemented as part of the SWPPP for a construction general permit or any conditions of the Section 401 water quality certification for the project will be implemented. ■ Fish BMPs (Required)	Design bridges for adequate under the roadway to allow f pass under the road. A span wide enough to cross and a natural surface path u culverts, incorporation of a vert on one or both sides fo recommended.	ign into bridges and culverts. vertical and horizontal clearances or terrestrial wildlife to safely the stream and allow for dry ground nder the roadway is encouraged. For n artificial ledge inside the cul- r use by terrestrial wildlife is remain undisturbed where possible.	while allowing the exist disturbed areas. If using locally grown weed-free has species. Leave the hay be down, as this acts as mu Wildlife Crossings (Recommendated) Design roadways on new local state of the property o	ocation to incorporate wildlife cross-
For projects within the range of a SGCN or State-Listed fish and work is adjacent to water: Use Water Quality BMPs. No TPWD Coordination required. For projects within the range of a SGCN or State-Listed fish, and work is in the water: TPWD coordination is required.	vegetation, particularly mat be avoided to the greatest e cable, impacted vegetation s site replacement/restoration	ration cleared. Removal of native cure native trees and shrubs should extent practicable. Wherever practishould be replaced with in-kind ono of native vegetation. activities should be planned to	or seasonal movement rout Consider using cable medi	eas that bisect wildlife travel corridors es. an barrier instead of concrete traffic increase permeability for animals
In addition to BMPs required for a TCEQ Storm Water Pollution Prevention Plan and/or Section 401 water quality permit: Minimize the use of equipment in streams and riparian areas during construction. When possible, equipment access should be from banks, bridge decks, or barges. When temporary stream crossings are unavoidable, remove stream crossings once they are no longer needed and stabilize banks and soils around the crossing.	preserve mature trees, partiducing varieties. These type to wildlife as food and cove It is strongly recommended tin diameter at breast height TPWD's experience indicates placement, a ratio of three be provided to the extent prov	cularly acorn, nut or berry pro- les of vegetation have high value er. (dbh) that are removed be replaced. (that for ecologically effective re- trees for every one (3:1) lost should acticable either on-site or off-site. In should be replaced at a 1:1 ratio. of equal or better wildlife quality egionally adapted native species.		
Additional Water Quality BMPs (Recommendations) Wet-Bottomed detention ponds are recommended to benefit wild-life and downstream water quality. Consider potential wildlife-vehicle interactions when siting detention ponds. Rubbish found near bridges on TxDOT ROW should be removed and disposed of properly to minimize the risk of pollution. Rubbish does not include brush piles or snags.	least an 85 percent survival be developed for the replace. The use of any non-native ve tation is discouraged. Local used. The use of seed mix that con adapted native species is ready avoid vegetation clearing according to the survival percent survival percen	rgetation in landscaping and revege- ly adapted native species should be atains seeds from only locally		
In-kind compensatory mitigation should be considered for all unavoidable impacts to aquatic resources including, but not limited to streams, wetlands, oysters, seagrass and mudflats, regardless of their jurisdictional status.				Texas Department of Transportation PHARR DISTRICT
☐ Compensatory mitigation plans should be developed in consult- tation with TPWD Transportation Conservation Coordinator.		Pharr District Contact No. 956-702-6100	Revised 07/12/2017	TPWD BMPs
		List of Abbreviations	NEVISCO 01/12/2011	-
	BMP: Best Management Practice CGP: Construction General Permit CRPe: Contractor Responsible Person Environmental DSHS: Texas Department of State Health Services FEMA: Federal Emergency Management Agency FHWA: Federal Highway Administration MOA: Memorandum of Agreement	MSAT: Mobile Source Air Toxic MBTA: Migratory Bird Treaty Act NOI: Notice of Intent NOI: Notice of Termination NWP: Nationwide Permit PCN: Pre-Construction Notification PSL: Project Specific Location	TCEQ: Texas Commission on Environmental Quality THC: Texas Historical Commission TPDES:Texas Pollutant Discharge Elimination System TPMD: Texas Parks and Wildlife Department TxDOT:Texas Department of Transportation T&E: Threatened and Endangered Species USACE:U.S. Army Corp. of Engineers	SHEET 3 OF FED. RD. PROJECT NO. HIGHWA' NO. 6 STATE DISTRICT COUNTY TEXAS PHR HIDALGO CONTROL SECTION JOB NO.

X

MOUS Memorandum of Understanding MS4: Municipal Separate Stormwater Sewer System

SPCC: Spill Prevention Control and Countermeasure
SW3P: Storm Water Pollution Prevention Plan

USFWS: U.S. Fish and Wildlife Service

175

XXX

0039 17



Texas Department of Transportation

DESIGN-BUILD SPECIFICATIONS

Items 10-28

Attachment 14-1

Utility Adjustment Forms



DB UTILITY ADJUSTMENT CHECKLIST


(To be included with Utility Assembly Submittal)

	U-NO		
District:			
Utility Owner:			
County(ies):			
CSJ No(s).:	R C		
Project Limits:	to		
Federal ROW Project No.:			
Reimbursement (check one ((1) box): Actual Cost	Lump Sum [Non-Reimbursable
Alternate Procedure Approva	al Date:		
Estimated Start Date:		, 2	0
Estimated Completion or Du	ration:	, 2	0
Estimated Total Adjustment	Costs:	\$ <u>0.00</u>	
Estimated Betterment (in dol	llars and calculated %):	\$ <u>0.00</u>	<u>0%</u>
Estimated Accrued Deprecia	tion:	\$ <u>0.00</u>	
Estimated Salvage:		\$ <u>0.00</u>	
Credits and Vouchers:		\$ <u>0.00</u>	
Eligibility Ratio (calculated	and supported %)	\$ <u>0.00</u>	<u>0%</u>
Noteworthy Issues/Items			



ASSEMBLY PACKAGE

1. Have the required number of Utility Adjustment Asser coded, been submitted?		nt Assemblies o	of which the TxDOT Copy is color	
	Yes 🗌	No 🗌	N/A	
2.	Have the following forms bee	n submitted?		
	PUAA/UAAA: Form 1082 or UJUA: Statement - Contract Work: U-1 Affidavit: Quitclaim Deed: UM/UDC Sign Off:	Yes	No	N/A
3.	Are all forms submitted comp Adjustment?	lete and correct	for the situation	circumstance of the Utility
	Yes 🗌	No 🗌	N/A	
TRAN	NSMITTAL MEMO			
4.	If the Adjustment has unique clarifications?	characteristics, d	oes the transmit	tal include explanations and
	Yes 🗌	No 🗌	N/A	
5.	Has a recommendation for app	proval been state	d?	
	Yes 🗌	No 🗌	N/A	
6.	If the Utility Adjustment is in percentages in each jurisdiction			Jurisdictional Boundary), have the
	Yes 🗌	No 🗌	N/A	




UTILITY ADJUSTMENT AGREEMENT

7.	Have language modification	s to the utility agreeme	nt been approved by TxDOT?
	Yes 🗌	No 🗌	N/A
8.	Has the Utility consultant-er Utility Manager (UM)?	ngineering contract been	n reviewed and approved by the Developer's
	Yes 🗌	No 🗌	N/A
UTILI	TY ADJUSTMENT PLANS	AND SPECIFICATION	ONS
9.	Plans folded so as to fit into	8.5" x 11" file?	
	Yes 🗌	No 🗌	N/A
10.	Have the Utility Adjustment	s been designed for the	Proposed Configuration?
	Yes 🗌	No 🗌	N/A
11.	Project or vicinity plan prov	ided?	
	Yes 🗌	No 🗌	N/A
12.	Have the plans for the Utility (PE)?	y Adjustment been seal	ed by a Registered Professional Engineer
	Yes 🗌	No 🗌	N/A
13.			plans verifying review and approval, if Owner Managed or Developer Managed
	Yes 🗌	No 🗌	N/A
14.	Backfill requirements met (i	tem 400 referenced)?	
	Yes 🗌	No 🗌	N/A
15.	If excavation is required, do	the plans included a no	ote on OSHA trench excavation protection?
	Yes 🗌	No 🗌	N/A
16	Is a note provided in the plan	ns that the adjustment w	will conform with the TMUTCD?



	Yes 🗌	No 🗌	N/A		
17.	If the adjustment involves a pla been included in the estimate of		er, or gas line, has a metal detection wire ns?		
	Yes 🗌	No 🗌	N/A		
18.	Barlow's calculation must be p to complete Barlow's formula. Design Factor = F. Maximum	rovided by the utility ow S=Yield Strength, Wall Operating Pressure must	un-encased high pressure pipelines? (The rner. The following information is required thickness = t, Outside Diameter = D, also be given and compared to the ion must be shown with the submission.)		
	Yes 🗌	No 🗌	N/A 🗌		
19.	If the pipeline is un-encased, is	there adequate coating,	wrapping and cathodic protection?		
	Yes 🗌	No 🗌	N/A 🗌		
20.	Information on plans sufficient	and adequate to:			
	Determine necessity and justification of proposed work?				
	Yes 🗌	No 🗌	N/A 🗌		
	Demonstrate Utility Accommod	dation Rules compliance	?		
	Yes 🗌	No 🗌	N/A		
	Indicate highway stationing, ex and proposed grades, and edge		W, offsets from proposed ROW, existing		
	Yes 🗌	No 🗌	N/A		
	Provide any other necessary or condition, wall thickness, speci		ch as pressure, flow, offset, type,		
	Yes 🗌	No 🗌	N/A		
21.	Is this Utility Adjustment within project limits?	n ROW project limits or	directly related to work required within		
	Yes 🗌	No 🗌	N/A		
22.	Are any of the proposed utility	facilities installed longit	udinally within a control of access?		
	Yes 🗌	No 🗌	N/A		



COST ESTIMATE

23.	Has the Developer's Utility Design Coordinator located on the plans the major items of material listed on the estimate by scaling or stationing?				
	Yes 🗌	No 🗌	N/A 🗌		
24.	If the agreed sum metho been provided?	d has been marked, has	a detailed, itemized estimate and matching plans		
	Yes 🗌	No 🗌	N/A		
25.	Is the estimate properly	and adequately itemized	I and detailed?		
	Yes 🗌	No 🗌	N/A		
26.	Are overheads and loadi	ngs checked for reasona	ableness?		
	Yes 🗌	No 🗌	N/A		
27.	Replacement utility RO	W charges justified and	supported?		
	Yes 🗌	No 🗌	N/A		
28.	Eligibility ratio calculate	ed and recommended?			
	Yes 🗌	No 🗌	N/A 🗌		
29.	Betterment credit applic	able?			
	Yes 🗌	No 🗌	N/A 🗌		
	If yes, is credit calculate	d and applied properly?			
	Yes 🗌	No 🗌	N/A		
30.	Accrued Depreciation co	redit applicable?			
	Yes 🗌	No 🗌	N/A		
	If yes, is credit calculate	d and applied properly?			




31.	Yes Salvage credit applicable?	No 🗌	N/A
	Yes 🗌	No 🗌	N/A 🗌
	If yes, is credit applied proper	ly?	
	Yes 🗌	No 🗌	N/A
32.	Estimate extensions checked?		
	Yes 🗌	No 🗌	N/A 🗌
AFFIC	DAVIT OF PROPERTY INTE	REST	
33.	Proof of compensable propert	y interest established by	utility where applicable?
	Yes 🗌	No 🗌	N/A 🗌
	If yes, according to the "Real	Property Interest" para	graph of the PUAA:
	Does the estimate detail reimb	oursement for "New Prop	perty" interest?
	Yes 🗌	No 🗌	N/A
	Does the estimate detail comp	ensation for relinquishin	g "Existing Property" interest?
	Yes 🗌	No 🗌	N/A
	Did the utility owner provide costs or an agreed sum if new	2	will quitclaim their property interest at no are not being acquired?
	Yes 🗌	No 🗌	N/A
34.	Have the parcel ID numbers to	b be Quitclaimed been id	lentified?
	Yes 🗌	No 🗌	N/A
35.	Has the owner provided a sign Quitclaim Deed(s) been subm		tclaim, and has a copy of the correct
	Yes 🗌	No 🗌	N/A 🗌



R.O.W. MAPS

36.	Approved and current ROW Maps on file with project office?						
	Yes []	No 🗌	N/A			
37.	Have the existing and proposed utility facilities been this assembly?			een plotted o	plotted on the ROW map and attached to		
	Yes []	No 🗌	N/A			
COMM	MENTS:	_					
Prepare	ed by:	Utility Design (Coordinator	_	Date		
Recom Approv	mended for val by:						
• •	-	Quality Control			Date		
Approv	ved by:					· · · · · · · · · · · · · · · · · · ·	
		Utility Manager	r		Date		



County:	
ROW CSJ No.:	
Const. CSJ No.:	
Highway:	
Fed. Proj. No.:	
Limits:	to

PROJECT UTILITY ADJUSTMENT AGREEMENT (DB Contractor-Managed)

Agreement No.:U

THIS AGREEMENT, by and between [DB Contractor], hereinafter identified as the "**DB Contractor**" and [Utility Owner], hereinafter identified as the "**Owner**", is as follows:

WITNESSETH

WHEREAS, the STATE OF TEXAS, acting by and through the Texas Department of Transportation, hereinafter identified as "TxDOT", is authorized to design, construct, operate, maintain, and improve projects as part of the state highway system throughout the State of Texas, all in conformance with the applicable provisions of Chapters 201, 203, 222, 223, 224 and 228 of the Texas Transportation Code, as amended; and

WHEREAS, TxDOT proposes to construct a project identified as [Project Name] (the "Project") and classified as either Interstate, Toll or Traditional (meaning eligibility based on existing compensable interest in the land occupied by the facility to be relocated within the proposed highway right of way limits) as indicated below (*check one (1) box*). Reimbursement will be authorized by the type of project selected below in conformance with §203.092 of the Transportation Code,


Interstate
Toll
Traditional; and

WHEREAS, pursuant to that certain [Design-Build Agreement ("DBA")] [Comprehensive Development Agreement ("CDA")] by and between TxDOT and the DB Contractor with respect to the Project, the DB Contractor has undertaken the obligation to design, construct, finance, operate and maintain the Project and adhere to all requirements in the [DBA][CDA]; and

WHEREAS, the DB Contractor's duties pursuant to the [DBA][CDA] include causing the relocation, removal or other necessary adjustment of existing Utilities impacted by the Project (collectively, "Adjustment"), subject to the provisions herein; and

WHEREAS, the Project may receive Federal funding, financing and/or credit assistance; and

WHEREAS, the DB Contractor has notified the Owner that certain of its facilities and appurtenances (the "Owner Utilities") are in locational conflict with the Project (and/or with the Ultimate Configuration of



the Project), and the Owner has requested that the DB Contractor undertake the Adjustment of the Owner Utilities as necessary to accommodate the Project (and the Ultimate Configuration) and the Owner agrees that the "Project" will be constructed in accordance with §203.092 of the Texas Transportation Code, as amended, and 23 CFR 645 Subpart A (Utility Relocations, Adjustments and Reimbursement); and

WHEREAS, the Owner Utilities and the proposed Adjustment of the Owner Utilities are described as follows [insert below a description of the affected facilities (by type, size and location) as well as a brief description of the nature of the Adjustment work to be performed (e.g., "adjust 12" waterline from approximately Highway Station 100+00 to approximately Highway Station 200+00)]:

____; and

1.


WHEREAS, the Owner recognizes that time is of the essence in completing the work contemplated herein; and

WHEREAS, the DB Contractor and the Owner desire to implement the Adjustment of the Owner Utilities by entering into this Agreement.

AGREEMENT

NOW, THEREFORE, in consideration of these premises and of the mutual covenants and agreements of the parties hereto and other good and valuable consideration, the receipt and sufficiency of which being hereby acknowledged, the DB Contractor and the Owner agree as follows:

<u>Prepa</u>	iration of Plans. [Check one (1) box that applies:]
	The DB Contractor has hired engineering firm(s) acceptable to the Owner to perform all engineering services needed for the preparation of plans, required specifications, and cost estimates, attached hereto as Exhibit A (collectively, the "Plans"), for the proposed Adjustment of the Owner Utilities. The DB Contractor represents and warrants that the Plans conform to the most recent Utility Accommodation Rules issued by the Texas Department of Transportation ("TxDOT"), as set forth in 43 Texas Administrative Code Part 1, Chapter 21, Subchapter C, et seq. (the "UAR"). By its execution of this Agreement or by the signing of the Plans, the Owner hereby approves and confirms that the Plans are in compliance with the "standards" described in Paragraph 3(a)(4).
	The Owner has provided plans, required specifications and cost estimates, attached hereto as Exhibit A (collectively, the "Plans"), for the proposed Adjustment of the Owner Utilities. The Owner represents and warrants that the Plans conform to the most recent Utility Accommodation Rules issued by the Texas Department of Transportation ("TxDOT"), as set forth in 43 Texas Administrative Code Part 1, Chapter 21, Subchapter C, et seq. (the "UAR"). By its execution of this Agreement, the DB Contractor and the Owner hereby approve the Plans. The Owner also has provided to the DB Contractor a Utility plan view map illustrating the location of existing and proposed Utility facilities on the DB Contractor's right of way map of the Project. With regard to its preparation of the Plans, the Owner represents as follows [check one (1) box that applies]:
	The Owner's employees were utilized to prepare the Plans, and the charges therefore do not exceed the Owner's typical costs for such work.




The Owner utilized consulting engineers to prepare the Plans, and the fees for such work are not based upon a percentage of construction costs. Further, such fees encompass only the work necessary to prepare the Plans for Adjustment of the Owner Utilities described herein, and do not include fees for work done on any other project. The fees of the consulting engineers are reasonable and are comparable to the fees typically charged by consulting engineers in the locale of the Project for comparable work for the Owner.

2. **Review by TxDOT.** The parties hereto acknowledge and agree as follows:

- (a) Upon execution of this Agreement by the DB Contractor and the Owner, the DB Contractor will submit this Agreement, together with the attached Plans, to TxDOT for its review and approval as part of a package referred to as a "Utility Assembly". The parties agree to cooperate in good faith to modify this Agreement and/or the Plans, as necessary and mutually acceptable to all parties, to respond to any comments made by TxDOT thereon. Without limiting the generality of the foregoing:
 - (1) The Owner agrees to respond (with comment and/or acceptance) to any modified Plans and/or Agreement prepared by the DB Contractor in response to TxDOT comments within **14 Business Days** after receipt of such modifications; and
 - (2) If the Owner originally prepared the Plans, the Owner agrees to modify the Plans in response to TxDOT comments and to submit such modified Plans to the DB Contractor for its comment and/or approval (and re-submittal to TxDOT for its comment and/or approval) within **14 Business Days** after receipt of TxDOT's comments.

The Owner's failure to timely respond to any modified Plans submitted by the DB Contractor pursuant to this paragraph shall be deemed the Owner's approval of same. If the Owner fails to timely prepare modified Plans which are its responsibility hereunder, then the DB Contractor shall have the right to modify the Plans for the Owner's approval as if the DB Contractor had originally prepared the Plans. The process set forth in this paragraph will be repeated until the Owner, the DB Contractor and TxDOT have all approved this Agreement and the Plans.

(b) The parties hereto acknowledge and agree that TxDOT's review, comments and approval of a Utility Assembly or any component thereof shall constitute TxDOT's approval of the location and manner in which a Utility Assembly will be installed, adjusted, or relocated within the State Highway right of way (the "ROW"), subject to the DB Contractor and the Owner's satisfactory performance of the Adjustment work in accordance with the approved Plans. TxDOT has no duty to review Owner Utilities or components for their quality or adequacy to provide the intended Utility service.



3. <u>Design and Construction Standards.</u>

- (a) All design and construction performed for the Adjustment work which is the subject of this Agreement shall comply with and conform to the following:
 - (1) All applicable local and State Laws, regulations, decrees, ordinances and policies, including the UAR, the *Utility Manual* issued by TxDOT (to the extent its requirements are mandatory for the Utility Adjustment necessitated by the Project, as communicated to the Owner by the DB Contractor or TxDOT), the requirements of the [DBA][CDA], and the policies of TxDOT;
 - (2) All Federal Laws, regulations, decrees, ordinances and policies applicable to projects receiving Federal funding, financing and/or credit assistance, including without limitation, 23 CFR 645 Subpart A and B; and the Buy America provisions of 23 U.S.C. §313 and 23 CFR 635.410. The Utility Owner shall supply, upon request by the DB Contractor or TxDOT, proof of compliance with the aforementioned Laws, rules and regulations prior to the commencement of construction;
 - (3) The terms of all governmental permits or other approvals, as well as any private approvals of third parties necessary for such work;
 - (4) The standard specifications, standards of practice, and construction methods (collectively, "standards") which the Owner customarily applies to Utility facilities comparable to the Owner Utilities that are constructed by the Owner or for the Owner by its contractors at the Owner's expense, which standards are current at the time this Agreement is signed by the Owner, and which the Owner has submitted to the DB Contractor in writing; and
 - (5) Owner agrees that all service matters must be placed outside of the State ROW.
- (b) Such design and construction also shall be consistent and compatible with:
 - (1) The DB Contractor's current design and construction of the Project;
 - (2) The Ultimate Configuration for the Project; and
 - (3) Any other Utilities being installed in the same vicinity.

The Owner acknowledges receipt of Project plans and Ultimate Configuration documents from the DB Contractor as necessary to comply with the foregoing. In case of any inconsistency among any of the standards referenced in this Agreement, the most stringent standard shall apply.

(c) The plans, specifications, and cost estimates contained in <u>Exhibit A</u> shall identify and detail all Utility facilities that the Owner intends to abandon in place rather than remove, including material type, quantity, size, age and condition. No facilities containing hazardous or contaminated materials may be abandoned, but shall be specifically

identified and removed in accordance with the requirements of subparagraph (a). It is understood and agreed that the DB Contractor shall not pay for the assessment and remediation or other corrective action relating to soil and ground water contamination caused by the Utility facility prior to the removal.

4. **Responsibility for Costs of Adjustment Work.** With the exception of any Betterment (hereinafter defined), the parties shall allocate the cost of any Adjustment between themselves as identified in Exhibit A and in accordance with §203.092 of the Texas Transportation Code. An allocation percentage may be determined by application of an eligibility ratio, if appropriate, as detailed in Exhibit A.


5. Construction by the DB Contractor.

- (a) The Owner hereby requests that the DB Contractor perform the construction necessary to adjust the Owner Utilities and the DB Contractor hereby agrees to perform such construction. All construction work hereunder shall be performed in a good and workmanlike manner, and in accordance with the Plans (except as modified pursuant to Paragraph 16).
- (b) The DB Contractor shall retain such contractor or contractors as are necessary to adjust the Owner Utilities
- (c) The DB Contractor shall obtain all permits necessary for the construction to be performed by the DB Contractor hereunder, and the Owner shall cooperate in that process as needed.

6. Reimbursement of Owner's Indirect Costs.

- (a) DB Contractor agrees to reimburse the Owner its share, if applicable, of the Owner's indirect costs (e.g., engineering, inspection, testing, ROW) as identified in Exhibit A. When requested by the Owner, monthly progress payments will be made. The monthly payment will not exceed 90% of the estimated indirect work done to date. Once the indirect work is complete, final payment of the eligible indirect costs will be made. Intermediate payments shall not be construed as final payment for any items included in the intermediate payment.
- (b) The Owner's indirect costs associated with Adjustment of the Owner Utilities shall be developed pursuant to the method checked and described below [check only one (1) box]:
 - (1) Actual related indirect costs accumulated in accordance with:
 - (i) A work order accounting procedure prescribed by the applicable Federal or State regulatory body, or
 - (ii) Established accounting procedure developed by the Owner and which the Owner uses in its regular operations

(either (i) or (ii) referred to as "Actual Cost"), OR



7.

		(2)		(" Agreed Sum ") as supported by the analysised costs attached hereto as part of Exhibit A.	
(c)	shall work perfor share comp	be comperform rmance of the ensation ies (incl	puted using rates and scho ned by or for the Owner of the Adjustment work Owner's costs pursuant to the Owner for all cost	Contractor by the Owner shall be reasonable and redules not exceeding those applicable to similar at the Owner's expense. The DB Contractor's hereunder and payment of the DB Contractor's to this Agreement, if applicable, shall be full to the triple of the Owner in adjusting the Owner costs of relinquishing and/or acquiring right of the owner in the triple of the owner in the o	
<u>Adva</u>	ncemen	t of Fu	nds by Owner for Constru	uction Costs.	
(a)	estim equip Owne advar const	ated enoment and er's and to the total ruction and the total ruction and the total ruction are the total ructi	ngineering and constructed other miscellaneous con DB Contractor's respective the DB Contractor its allow	or, of estimated costs, <u>Exhibit A</u> shall identify all etion-related costs, including labor, material instruction items. <u>Exhibit A</u> shall also identify the estimates of the estimated costs. The Owner shall ocated share, if any, of the estimated costs for e performed by the DB Contractor, in accordance	
		The A	Adjustment of the Owner's	Utilities does not require advancement of funds.	
				s Utilities does require advancement of funds and DB Contractor and the Owner are listed below.	
	[Inser	rt terms	of advance funding to be a	greed between DB Contractor and Owner]	
(b)	Adjus	– stment E	Based on Actual Costs or A	greed Sum	
	[Check the one (1) appropriate provision, if advancement of funds is required]:				
		Adjust of all Agree which the action forth	stment, including the ident l Adjustment work to b ement, (i) the Owner shall h the actual cost of the Be ctual cost of Owner's shar in Exhibit A) exceeds the	es share of the DB Contractor's actual cost for the attified Betterment. Accordingly, upon completion be performed by both parties pursuant to this pay to the DB Contractor the amount, if any, by etterment (as determined in Paragraph 9(b)) plustre of the Adjustment (based on the allocation se estimated cost advanced by the Owner, or (ii) the othe Owner the amount, if any, by which such st, as applicable.	
		inclu	ding any Betterment, und	eed and final amount due for the Adjustment der this Agreement. Accordingly, no adjustmen bunt shall be made based on actual costs.	

8. <u>Invoices.</u> On invoices prepared by either the Owner or the DB Contractor, all costs developed using the "Actual Cost" method described in Paragraph 6(b)(1) shall be itemized in a format allowing for comparisons to the approved estimates, including listing each of the services performed, the amount of time spent and the date on which the service was performed. The original and three (3) copies of each invoice, together with (i) such supporting information to substantiate all invoices as reasonably requested, and (ii) such waivers and releases of liens as the other party may reasonably require, shall be submitted to the other party at the address for notices stated in Paragraph 21, unless otherwise directed pursuant to Paragraph 22.


The Owner and the DB Contractor shall make commercially reasonable efforts to submit final invoices no later than 120 days after completion of work. The Owner and the DB Contractor hereby acknowledge and agree that any costs submitted to the other party within 12 months following completion of all Adjustment work to be performed by the parties pursuant to this Agreement shall be deemed to have been abandoned and waived.

9. **Betterment and Salvage.**

- (a) For purposes of this Agreement, the term "Betterment" means any upgrading of an Owner Utility being adjusted that is not attributable to the construction of the Project and is made solely for the benefit of and at the election of the Owner, including but not limited to an increase in the capacity, capability, efficiency or function of the adjusted Utility over that provided by the existing Utility or an expansion of the existing Utility; *provided, however*, that the following are not considered Betterments:
 - (1) Any upgrading which is required for accommodation of the Project;
 - (2) Replacement devices or materials that are of equivalent standards although not identical;
 - (3) Replacement of devices or materials no longer regularly manufactured with the next highest grade or size;
 - (4) Any upgrading required by applicable Laws, regulations or ordinances;
 - (5) Replacement devices or materials which are used for reasons of economy (e.g., non-stocked items that may be uneconomical to purchase); or
 - (6) Any upgrading required by the Owner's written "standards" meeting the requirements of Paragraph 3(a)(4) and deemed to be of direct benefit to the Project.


[Include the following for fiber optic Owner Utilities only:] Extension of an adjustment to the nearest splice boxes shall not be considered a Betterment if required by the Owner in order to maintain its written telephony standards.

(b) It is understood and agreed that the DB Contractor shall not pay for any Betterments and that the Owner shall be solely responsible therefor. No Betterment may be performed hereunder which is incompatible with the Project or the Ultimate Configuration or which



cannot be performed within the other constraints of applicable Law, any applicable governmental approvals, including without limitation the scheduling requirements thereunder.

lingly, the parties agree as follows [check the one (1) box that applies, and the if appropriate]:		
The Adjustment of the Owner Utilities pursuant to the Plans does not include any Betterment.		
The Adjustment of the Owner Utilities pursuant to the Plans includes a Betterment to the Owner Utilities by reason of [Insert explanation, e.g. "replacing 12" pipe with 24" pipe]:		
The DB Contractor has provided to the Owner comparative estimates for (i) all work to be performed by the DB Contractor pursuant to this Agreement, including work attributable to the Betterment, and (ii) the cost to perform such work without the Betterment, which estimates are hereby approved by the Owner. The estimated cost of the DB Contractor's work hereunder which is attributable to Betterment is \$\sum_{\text{op}}\$, calculated by <i>subtracting</i> (ii) from (i). The percentage of the total cost of the DB Contractor's work hereunder which is attributable to Betterment is%, calculated by <i>subtracting</i> (ii) from (i), which remainder is <i>divided</i> by (i).		
If Paragraph 9(b) identifies Betterment, the Owner shall advance to the DB Contractor least 14 Business Days prior to the date scheduled for commencement of construction Adjustment of the Owner Utilities, the estimated cost attributable to Betterment as forth in Paragraph 9(b). Should the Owner fail to advance payment to the DB Contractor 14 Business Days prior to commencement of the Adjustment construction, the Contractor shall have the option of commencing and completing (without delay) Adjustment work without installation of the applicable Betterment. [If Paragraph identifies Betterment, check the one (1) appropriate provision]:		
The estimated cost stated in Paragraph 9(b) is the agreed and final amount due for Betterment hereunder, and accordingly no adjustment (either up or down) of such amount shall be made based on actual costs.		
The Owner is responsible for the DB Contractor's actual cost for the identified Betterment. Accordingly, upon completion of all Adjustment work to be performed by both parties pursuant to this Agreement, (i) the Owner shall pay to the DB Contractor the amount, if any, by which the actual cost of the Betterment (determined as provided below in this paragraph) exceeds the estimated cost advanced by the Owner, or (ii) the DB Contractor shall refund to the Owner the amount, if any, by which such advance exceeds such actual cost, as applicable. Any additional payment by the Owner shall be due within 60 calendar days after the Owner's receipt of the DB Contractor's invoice therefor, together with supporting documentation; any refund shall be due within 60 calendar days after completion of the Adjustment work hereunder. The actual cost of Betterment incurred by the DB Contractor shall be calculated by <i>multiplying</i> (i) the		




Betterment percentage stated in Paragraph 9(b), by (ii) the actual cost of all work performed by the DB Contractor pursuant to this Agreement (including work attributable to the Betterment), as invoiced by the DB Contractor to the Owner.

- (d) If Paragraph 9(b) identifies Betterment, the amount allocable to Betterment in the Owner's indirect costs shall be determined by applying the percentage of the Betterment calculated in Paragraph 9(b) to the Owner's indirect costs. The Owner's invoice to the DB Contractor for the DB Contractor's share of the Owner's indirect costs, shall credit the DB Contractor with any Betterment amount determined pursuant to this Paragraph 9(d).
- (e) For any Adjustment from which the Owner recovers any materials and/or parts and retains or sells the same, after application of any applicable Betterment credit, the Owner's invoice to the DB Contractor for its costs shall credit the DB Contractor with the salvage value for such materials and/or parts.
- (f) The determinations and calculations of Betterment described in this Paragraph 9 shall exclude right of way acquisition costs. Betterment in connection with right of way acquisition is addressed in Paragraph 15.
- 10. <u>Management of the Adjustment Work</u>. The DB Contractor will provide project management during the Adjustment of the Owner Utilities.
- 11. <u>Utility Investigations</u>. At the DB Contractor's request, the Owner shall assist the DB Contractor in locating any Utilities (including appurtenances) which are owned and/or operated by the Owner and may be impacted by the Project. Without limiting the generality of the foregoing, in order to help assure that neither the adjusted Owner Utilities nor existing, unadjusted Utilities owned or operated by the Utility Owner are damaged during construction of the Project, the Owner shall mark in the field the location of all such Utilities horizontally on the ground in advance of Project construction in the immediate area of such Utilities.

12. Inspection and Acceptance by the Owner.

- (a) Throughout the Adjustment construction hereunder, the Owner shall provide adequate inspectors for such construction. The work shall be inspected by the Owner's inspector(s) at least once each working day, and more often if such inspections are deemed necessary by Owner. Further, upon request by the DB Contractor or its Subcontractors, the Owner shall furnish an inspector at any reasonable time in which construction is underway pursuant to this Agreement, including occasions when construction is underway in excess of the usual 40 hour work week and at such other times as reasonably required. The Owner agrees to promptly notify the DB Contractor of any concerns resulting from any such inspection.
- (b) The Owner shall perform a final inspection of the adjusted Owner Utilities, including conducting any tests as are necessary or appropriate, within **five (5) Business Days** after completion of construction hereunder. The Owner shall accept such construction if it is consistent with the performance standards described in Paragraph 3, by giving written notice of such acceptance to the DB Contractor within said **five (5) day** period. If the Owner does not accept the construction, then the Owner shall, not later than the



expiration of said **five (5) day** period, notify the DB Contractor in writing of its grounds for non-acceptance and suggestions for correcting the problem, and if the suggested corrections are justified, the DB Contractor will comply. The Owner shall re-inspect any revised construction (and retest if appropriate) and give notice of acceptance, no later than **five (5) Business Days** after completion of corrective work. The Owner's failure to inspect and to give any required notice of acceptance or non-acceptance within the specified time period shall be deemed accepted.

- (c) From and after the Owner's acceptance (or deemed acceptance) of an adjusted Owner Utility, the Owner agrees to accept ownership of, and full operation and maintenance responsibility for, such Owner Utility.
- 13. <u>Design Changes.</u> The DB Contractor will be responsible for additional Adjustment design and construction costs necessitated by design changes to the Project, upon the terms specified herein.
- 14. <u>Field Modifications</u>. The DB Contractor shall provide the Owner with documentation of any field modifications, including Utility Adjustment Field Modifications as well as minor changes described in Paragraph 16(b), occurring in the Adjustment of the Owner Utilities.

15. **Real Property Interests.**

- (a) The Owner has provided, or upon execution of this Agreement shall promptly provide to the DB Contractor, documentation acceptable to TxDOT indicating any right, title or interest in real property claimed by the Owner with respect to the Owner Utilities in their existing location(s). Such claims are subject to TxDOT's approval as part of its review of the DB Contractor Utility Assembly as described in Paragraph 2. Claims approved by TxDOT as to rights or interests are referred to herein as "Existing Utility Property Interests".
- If acquisition of any new easement or other interest in real property ("Replacement (b) Utility Property Interest") is necessary for the Adjustment of any Owner Utilities, then the Owner shall be responsible for undertaking such acquisition. The Owner shall implement each acquisition hereunder expeditiously so that related Adjustment construction can proceed in accordance with the DB Contractor's Project schedules. The DB Contractor shall be responsible for its share (as specified in Paragraph 4) of the actual and reasonable acquisition costs of any such Replacement Utility Property Interest (including without limitation the Owner's reasonable overhead charges and reasonable legal costs as well as compensation paid to the landowner), excluding any costs attributable to Betterment as described in Paragraph 15(c), and subject to the provisions of Paragraph 15(e); provided, however, that all acquisition costs shall be subject to the DB Contractor's prior written approval. Eligible acquisition costs shall be segregated from other costs on the Owner's estimates and invoices. Any such Replacement Utility Property Interest shall have a written valuation and shall be acquired in accordance with applicable Law.
- (c) The DB Contractor shall pay its share only for a replacement in kind of an Existing Utility Property Interest (e.g., in width and type), unless a Replacement Utility Property Interest exceeding such standard:


- (1) Is required in order to accommodate the Project or by compliance with applicable Law; or
- (2) Is called for by the DB Contractor in the interest of overall Project economy.

Any Replacement Utility Property Interest which is not the DB Contractor's responsibility pursuant to the preceding sentence shall be considered Betterment to the extent that it upgrades the Existing Utility Property Interest which it replaces, or in its entirety if the related Owner Utility was not installed pursuant to an Existing Utility Property Interest. Betterment costs shall be solely the Owner's responsibility.

- (d) For each Existing Utility Property Interest located within the Project right of way, upon completion of the related Adjustment work and its acceptance by the Owner, the Owner agrees to execute a quitclaim deed or other appropriate documentation relinquishing such Existing Utility Property Interest to TxDOT, unless the affected Owner Utility is remaining in its original location or is being reinstalled in a new location within the area subject to such Existing Utility Property Interest. If the Owner's facilities are remaining within the existing property interest, a Utility Joint Use Acknowledgement will be required. All quitclaim deeds or other relinquishment documents shall be subject to TxDOT's approval as part of its review of the Utility Assembly as described in Paragraph 2. For each such Existing Utility Property Interest relinquished by the Owner, the DB Contractor shall do one (1) of the following to compensate the Owner for such Existing Utility Property Interest, as appropriate:
 - (1) If the Owner acquires a Replacement Utility Property Interest for the affected Owner Utility, the DB Contractor shall reimburse the Owner for the DB Contractor's share of the Owner's actual and reasonable acquisition costs in accordance with Paragraph 15(b), subject to Paragraph 15(c); or
 - (2) If the Owner does not acquire a Replacement Utility Property Interest for the affected Owner Utility, the DB Contractor shall compensate the Owner for the DB Contractor's share of the market value of such relinquished Existing Utility Property Interest, as mutually agreed between the Owner and the DB Contractor and supported by a written valuation.


The compensation, if any, provided to the Owner pursuant to either subparagraph (i) or (ii) above shall constitute complete compensation to the Owner for the relinquished Existing Utility Property Interest and any Replacement Utility Property Interest, and not further compensation shall be due to the Owner from the DB Contractor or TxDOT on account of such Existing Utility Property Interest or Replacement Utility Property Interest.

(e) All Utility Joint Use Acknowledgments (UJUA) or Utility Installation Requests, Form 1082 shall be subject to TxDOT approval as part of its review of the Utility Assembly as described in Paragraph 2. A Utility Joint Use Acknowledgment is required where an Existing Utility Property Interest exists and the existing or proposed Utility will remain or be adjusted within the boundaries of the Existing Utility Property Interest. All other accommodations not located on Existing Utility Property Interests will require a Utility Installation Request, Form 1082.



- 16. <u>Amendments and Modifications</u>. This Agreement may be amended or modified only by a written instrument executed by the parties hereto, in accordance with Paragraph 16(a) or Paragraph 16(b) below:
 - (a) Except as otherwise provided in Paragraph 16(b), any amendment or modification to this Agreement or the Plans attached hereto shall be implemented by a Utility Adjustment Agreement Amendment ("UAAA") in the form of Exhibit B hereto (DB-ROW-U-UAAA-DM). The UAAA form can be used for a new scope of work with concurrence of the DB Contractor and TxDOT as long as the design and construction responsibilities have not changed. Each UAAA is subject to the review and approval of TxDOT, prior to its becoming effective for any purpose and prior to any work being initiated thereunder. The Owner agrees to keep and track costs for each UAAA separately from other work being performed.
 - (b) For purposes of this Paragraph 16(b), "Utility Adjustment Field Modification" shall mean any horizontal or vertical design change from the Plans included in a Utility Assembly previously approved by TxDOT, due either to design of the Project or to conditions not accurately reflected in the approved Utility Assembly (e.g., shifting the alignment of an 8 inch water line to miss a modified or new roadway drainage structure). A Utility Adjustment Field Modification agreed upon by the DB Contractor and the Owner does not require a UAAA, provided that the modified Plans have been submitted to TxDOT for its review and comment. A minor change (e.g., an additional water valve, an added Utility marker at a ROW line, a change in vertical bend, etc.) will not be considered a Utility Adjustment Field Modification and will not require a UAAA, but shall be shown in the documentation required pursuant to Paragraph 14.
 - (c) This Agreement does not alter and shall not be construed in any way to alter the obligations, responsibilities, benefits, rights, remedies, and claims between the DB Contractor and TxDOT to design and construct the Project, including the Adjustment.
- 17. **Entire Agreement.** This Agreement embodies the entire agreement between the parties and there are no oral or written agreements between the parties or any representations made which are not expressly set forth herein.
- 18. Assignment; Binding Effect; TxDOT as Third-Party Beneficiary. Neither the Owner nor the DB Contractor may assign any of its rights or delegate any of its duties under this Agreement without the prior written consent of the other party and of TxDOT, which consent may not be unreasonably withheld or delayed; *provided, however*, that the DB Contractor may assign any of its rights and/or delegate any of its duties to TxDOT or to any other entity engaged by TxDOT to fulfill the DB Contractor's obligations, at any time without the prior consent of the Owner.


This Agreement shall bind the Owner, the DB Contractor and their successors and permitted assigns, and nothing in this Agreement nor in any approval subsequently provided by any party hereto shall be construed as giving any benefits, rights, remedies, or claims to any other person, firm, corporation or other entity, including, without limitation, any contractor or other party retained for the Adjustment work or the public in general; *provided, however*, that the Owner and the DB Contractor agree that although TxDOT is not a party to this Agreement, TxDOT is intended to be a third-party beneficiary to this Agreement.



19. **Breach by the Parties.**

- (a) If the Owner claims that the DB Contractor has breached any of its obligations under this Agreement, the Owner will notify the DB Contractor and TxDOT in writing of such breach, and the DB Contractor shall have **30 days** following receipt of such notice in which to cure such breach, before the Owner may invoke any remedies which may be available to it as a result of such breach; *provided, however*, that both during and after such period TxDOT shall have the right, but not the obligation, to cure any breach by the DB Contractor. Without limiting the generality of the foregoing:
 - (1) TxDOT shall have no liability to the Owner for any act or omission committed by the DB Contractor in connection with this Agreement, including without limitation any claimed defect in any design or construction work supplied by the DB Contractor or by its Subcontractors; and
 - (2) In no event shall TxDOT be responsible for any repairs or maintenance to the Owner Utilities adjusted pursuant to this Agreement.
- (b) If the DB Contractor claims that the Owner has breached any of its obligations under this Agreement, the DB Contractor will notify the Owner and TxDOT in writing of such breach, and the Owner shall have **30 days** following receipt of such notice in which to cure such breach, before the DB Contractor may invoke any remedies which may be available to it as a result of such breach.
- 20. <u>Traffic Control</u>. The DB Contractor shall provide traffic control or shall reimburse the Owner for the DB Contractor's share (if any, as specified in Paragraph 4) of the costs for traffic control made necessary by the Adjustment work performed by either the DB Contractor or the Owner pursuant to this Agreement, in compliance with the requirements of the Texas *Manual on Uniform Traffic Control Devices*. Betterment percentages calculated in Paragraph 9 shall also apply to traffic control costs.
- 21. <u>Notices.</u> Except as otherwise expressly provided in this Agreement, all notices or communications pursuant to this Agreement shall be sent or delivered to the following:

Owner:	Address Line #1 Address Line #2 City, State Zip Phone: () Fax: ()	- -
DB Contractor:	Address Line #1 Address Line #2 City, State Zip Phone: () Fax: ()	-



A party sending notice of default of this Agreement to another party shall also send a copy of such notice to TxDOT at the following address:


Texas Department of Transportation Attention: Project Finance, Debt & Strategic Contracts Division 125 E 11th Street Austin, TX 78701-2483

Any notice or demand required herein shall be given (a) personally, (b) by certified or registered mail, postage prepaid, return receipt requested, or (c) by reliable messenger or overnight courier to the appropriate address set forth above. Any notice served personally shall be deemed delivered upon receipt, and any notice served by certified or registered mail or by reliable messenger or overnight courier shall be deemed delivered on the date of receipt as shown on the addressee's registry or certification of receipt or on the date receipt is refused as shown on the records or manifest of the U.S. Postal Service or such courier. Any party may designate any other address for this purpose by written notice to all other parties; TxDOT may designate another address by written notice to all parties.


- 22. <u>Approvals.</u> Any acceptance, approval, or any other like action (collectively "Approval") required or permitted to be given by the DB Contractor, the Owner or TxDOT pursuant to this Agreement:
 - (a) Must be in writing to be effective (except if deemed granted pursuant hereto);
 - (b) Shall not be unreasonably withheld or delayed; and if Approval is withheld, such withholding shall be in writing and shall state with specificity the reason for withholding such Approval, and every effort shall be made to identify with as much detail as possible what changes are required for Approval; and
 - (c) Except for approvals by TxDOT, and except as may be specifically provided otherwise in this Agreement, shall be deemed granted if no response is provided to the party requesting an Approval within the time period prescribed by this Agreement (or if no time period is prescribed, then **14 calendar days**), commencing upon actual receipt by the party from which an Approval is requested or required, of a request for Approval from the requesting party. All requests for Approval shall be sent out by the requesting party to the other party in accordance with Paragraph 21.

23. <u>Time</u>.


- (a) Time is of the essence in the performance of this Agreement.
- (b) All references to "days" herein shall be construed to refer to calendar days, unless otherwise stated.
- (c) No party shall be liable to another party for any delay in performance under this Agreement from any cause beyond its control and without its fault or negligence ("Force Majeure"), such as acts of God, acts of civil or military authority, fire, earthquake, strike, unusually severe weather, floods or power blackouts.



- 24. <u>Continuing Performance.</u> In the event of a dispute, the Owner and the DB Contractor agree to continue their respective performance hereunder to the extent feasible in light of the dispute, including paying billings, and such continuation of efforts and payment of billings shall not be construed as a waiver of any legal right.
- 25. **Equitable Relief.** The DB Contractor and the Owner acknowledge and agree that delays in Adjustment of the Owner Utilities will impact the public convenience, safety and welfare, and that (without limiting the parties' remedies hereunder) monetary damages would be inadequate to compensate for delays in the construction of the Project. Consequently, the parties hereto (and TxDOT as well, as a third-party beneficiary) shall be entitled to specific performance or other equitable relief in the event of any breach of this Agreement which threatens to delay construction of the Project; *provided, however*, that the fact that specific performance or other equitable relief may be granted shall not prejudice any claims for payment or otherwise related to performance of the Adjustment work hereunder.
- Authority. The Owner and the DB Contractor each represent and warrant to the other party that the warranting party possesses the legal authority to enter into this Agreement and that it has taken all actions necessary to exercise that authority and to lawfully authorize its undersigned signatory to execute this Agreement and to bind such party to its terms. Each person executing this Agreement on behalf of a party warrants that he or she is duly authorized to enter into this Agreement on behalf of such party and to bind it to the terms hereof.
- 27. <u>Cooperation</u>. The parties acknowledge that the timely completion of the Project will be influenced by the ability of the Owner (and its contractors) and the DB Contractor to coordinate their activities, communicate with each other, and respond promptly to reasonable requests. Subject to the terms and conditions of this Agreement, the Owner and the DB Contractor agree to take all steps reasonably required to coordinate their respective duties hereunder in a manner consistent with the DB Contractor's current and future construction schedules for the Project.
- 28. <u>Termination</u>. If the Project is canceled or modified so as to eliminate the necessity of the Adjustment work described herein, then the DB Contractor shall notify the Owner in writing and the DB Contractor reserves the right to thereupon terminate this Agreement. Upon such termination, the parties shall negotiate in good faith an amendment that shall provide mutually acceptable terms and conditions for handling the respective rights and liabilities of the parties relating to such termination.
- 29. **Nondiscrimination.** Each party hereto agrees, with respect to the work performed by such party pursuant to this Agreement that such party shall not discriminate on the grounds of race, color, sex, national origin or disability in the selection and/or retention of contractors and consultants, including procurement of materials and leases of equipment.
- 30. Applicable Law, Jurisdiction and Venue. This Agreement shall be governed by the Laws of the State of Texas, without regard to the Conflict of Laws principles thereof. Venue for any action brought to enforce this Agreement or relating to the relationship between any of the parties shall be the District Court of _____ County, Texas [or the United States District Court for the Western District of Texas (Austin)].



- 31. **Relationship of the Parties.** This Agreement does not in any way, and shall not be construed to, create a principal/agent or joint venture relationship between the parties hereto and under no circumstances shall the Owner or the DB Contractor be considered as or represent itself to be an agent of the other.
- 32. Waiver of Consequential Damages. No party hereto shall be liable to any other party to this Agreement, whether in contract, tort, equity, or otherwise (including negligence, warranty, indemnity, strict liability, or otherwise) for any punitive, exemplary, special, indirect, incidental, or consequential damages, including, without limitation, loss of profits or revenues, loss of use, claims of customers, or loss of business opportunity.
- 33. <u>Captions</u>. The captions and headings of the various paragraphs of this Agreement are for convenience and identification only, and shall not be deemed to limit or define the content of their respective paragraphs.
- 34. <u>Counterparts.</u> This Agreement may be executed in any number of counterparts. Each such counterpart hereof shall be deemed to be an original instrument but all such counterparts together shall constitute one (1) and the same instrument.
- 35. <u>Effective Date.</u> This Agreement shall become effective upon the later of (a) the date of signing by the last party (either the Owner or DB Contractor) signing this Agreement, and (b) the date of TxDOT's approval as indicated by the signature of TxDOT's representative below.



APPROVED BY:

TEXAS DEPARTMENT OF TRANSPORTATION	OWNER		
By:	By:		
[Printed Name]	[Print Owner Name]		
By:Authorized Signature	By: Duly Authorized Representative		
Authorized Signature	Duly Authorized Representative		
TxDOT District Engineer	[Title]		
Date:	[Company]		
	Date:		
	DB CONTRACTOR		
	By: [Print Name]		
	By: Duly Authorized Representative		
	[Title] [Company]		
	Date:		

County:	
ROW CSJ No.:	
Const. CSJ No.:	
Highway:	
Fed. Proj. No.:	
Limits:	to


EXHIBIT A

PLANS, SPECIFICATIONS, COST ESTIMATES AND ALLOCATION

County:	
ROW CSJ No.:	
Const. CSJ No.:	
Highway:	
Fed. Proj. No.:	
Limits:	to

EXHIBIT B

UTILITY ADJUSTMENT AGREEMENT AMENDMENT (DB-ROW-U-UAAA-DM)



County:	
ROW CSJ No.:	
Const. CSJ No.:	
Highway:	
Fed. Proj. No.:	
Limits:	to

UTILITY ADJUSTMENT AGREEMENT AMENDMENT (DB Contractor-Managed)

(Amendment No. to Agreement No.: -U-

THIS AMENDMENT TO PROJECT UTILITY ADJUSTMENT AGREEMENT (this "Amendment"), by and between, [DB Contractor] hereinafter identified as the "DB Contractor" and [Utility Owner], hereinafter identified as the "Owner", is as follows:

WITNESSETH


WHEREAS, the STATE of TEXAS, acting by and through the Texas Department of Transportation, hereinafter identified as "**TxDOT**", proposes to construct the project identified above (the "Project", as more particularly described in the "Original Agreement", defined below); and

WHEREAS, pursuant to that certain [Design-Build Agreement ("DBA")] [Comprehensive Development Agreement ("CDA")] by and between TxDOT and the DB Contractor with respect to the Project, the DB Contractor has undertaken the obligation to design, construct, and potentially maintain the Project, including causing the removal, relocation, or other necessary adjustment of existing Utilities impacted by the Project (collectively, "Adjustment"); and

WHEREAS, the Owner and DB Contractor are parties to that certain executed Project Utility Adjustment Agreement (PUAA) designated by the "Agreement No." indicated above, as amended by previous amendments, if any (the "Original Agreement"), which provides for the Adjustment of certain Utilities owned and/or operated by the Owner (the "Owner Utilities"); and

WHEREAS, the parties are required to utilize this Amendment form in order to modify the Original Agreement to add the Adjustment of Owner Utilities facilities not covered by the Original Agreement; and

WHEREAS, the parties desire to amend the Original Agreement to add additional Owner Utility facility(ies), on the terms and conditions hereinafter set forth.




NOW, THEREFORE, in consideration of the agreements contained herein, the parties hereto agree as follows:

1. <u>Amendment</u>. The Original Agreement is hereby amended as follows:

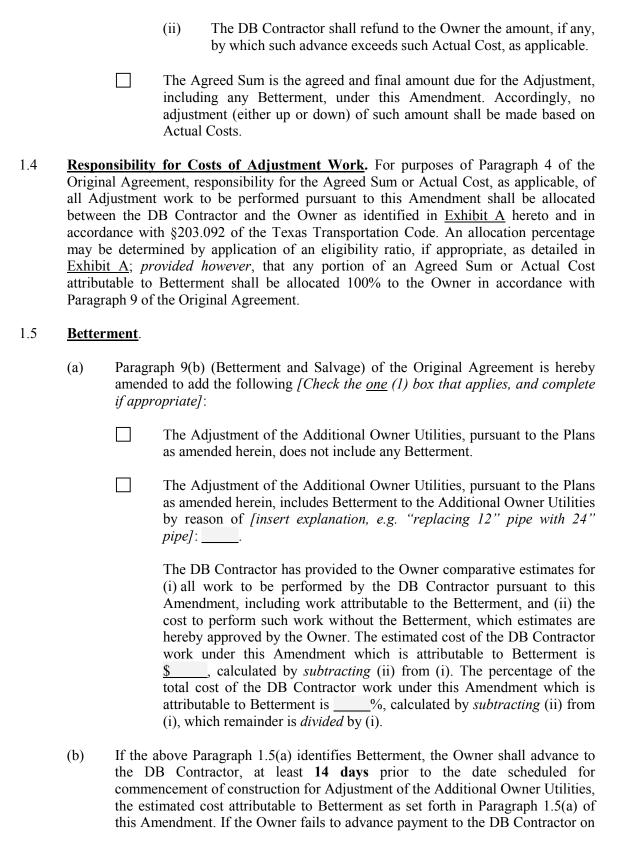
1.1 Plans.

- (a) The description of the Owner Utilities and the proposed Adjustment of the Owner Utilities in the Original Agreement is hereby amended to add the following Utility facility(ies) ("Additional Owner Utilities") and proposed Adjustment(s) to the Owner Utilities described in the Original Agreement [insert below a description of the affected facilities (by type, size and location) as well as a brief description of the nature of the Adjustment work to be performed (e.g., "adjust 12" waterline from approximately Highway Station 100+00 to approximately Highway Station 200+00)]:
- (b) The Plans, as defined in Paragraph 1 of the Original Agreement, are hereby amended to add thereto the Plans, specifications and cost estimates attached hereto as Exhibit A; and
- (c) The Plans attached hereto as Exhibit A, along with this Amendment, shall be submitted upon execution to TxDOT in accordance with Paragraph 2 of the Original Agreement, and Paragraph 2 shall apply to this Amendment and the Plans attached hereto in the same manner as if this Amendment were the Original Agreement. If the Owner claims an Existing Utility Property Interest for any of the Additional Owner Utilities, documentation with respect to such claim shall be submitted to TxDOT as part of this Amendment and the attached Plans, in accordance with Paragraph 15(a) of the Original Agreement.
- 1.2 **Reimbursement of Owner's Indirect Costs.** For purposes of Paragraph 6 of the Original Agreement, the following terms apply to the Additional Owner Utilities and proposed Adjustment:
 - (a) DB Contractor agrees to reimburse the Owner its share of the Owner's indirect costs (e.g., engineering, inspection, testing, ROW) as identified in Exhibit A. When requested by the Owner, monthly progress payments will be made. The monthly payment will not exceed 90% of the estimated indirect work done to date. Once the indirect work is complete, final payment of the eligible indirect costs will be made. Intermediate payments shall not be construed as final payment for any items included in the intermediate payment.
 - (b) The Owner's indirect costs associated with Adjustment of the Owner Utilities shall be developed pursuant to the method checked and described below [check only one (1) box]:
 - (1) Actual related indirect costs accumulated in accordance with:
 - (i) A work order accounting procedure prescribed by the applicable Federal or State regulatory body; or



1.3

	Owner and which the Owner uses in its operations;	•
	(either (i) or (ii) referred to as "Actual Cost"), or	
	(2) The agreed sum of <u>\$</u> (" Agreed Sum ") as supported analysis of the Owner's estimated costs attached hereto as part of <u>A</u> .	
Adva	ncement of Funds by Owner for Construction Costs.	
(a)	Advancement of Owner's share, if any, of estimated costs. Exhibit a identify all estimated engineering and construction-related costs, including material, equipment and other miscellaneous construction items. Exhibit also identify the Owner's and DB Contractor's respective shares of the escosts.	g labor, <u>A</u> shall
	The Owner shall advance to the DB Contractor its allocated share, if any estimated costs for construction and engineering work to be performed Contractor, in accordance with the following terms:	
	The Adjustment of the Owner's Utilities does not require advant of funds.	cement
	The Adjustment of the Owner's Utilities does require advancer funds and the terms agreed to between the DB Contractor and Owlisted below.	
	[Insert terms of advance funding to be agreed between DB Contract Owner.]	or and
(b)	Adjustment Based on Actual Costs or Agreed Sum.	
	[Check the one (1) appropriate provision, if advancement of funds is requi	red]:
	The Owner is responsible for its share of the DB Contractor Actual Conformation for the Adjustment, including the identified Betterment. Accordingly upon completion of all Adjustment work to be performed by both particular pursuant to this Amendment:	
	(i) The Owner shall pay to the DB Contractor the amount, if which the Actual Cost of the Betterment (as determined Paragraph 9(b)) <i>plus</i> the Actual Cost of Owner's share Adjustment (based on the allocation set forth in Exhemology exceeds the estimated cost advanced by the Owner; or	ined in of the



or before the foregoing deadline, the DB Contractor shall have the option of commencing and completing (without delay) the Adjustment work without installation of the applicable Betterment. [Check the one (1) appropriate provision]: П The estimated cost stated in Paragraph 1.5(a) of this Amendment is the agreed and final amount due for Betterment under this Amendment, and accordingly no adjustment (either up or down) of such amount shall be made based on actual costs. The Owner is responsible for the DB Contractor Actual Cost for the identified Betterment. Accordingly, upon completion of all Adjustment work to be performed by both parties pursuant to this Amendment, (i) the Owner shall pay to the DB Contractor the amount, if any, by which the Actual Cost of the Betterment (determined as provided below in this paragraph) exceeds the estimated cost advanced by the Owner, or (ii) the DB Contractor shall refund to the Owner the amount, if any, by which such advance exceeds such Actual Cost, as applicable. Any additional payment by the Owner shall be due within 60 days after the Owner's receipt of the DB Contractors invoice therefor, together with supporting documentation; any refund shall be due within 60 days after completion of the Adjustment work under this Amendment. The Actual Cost of Betterment incurred by the DB Contractor shall be calculated by multiplying (i) the Betterment percentage stated in Paragraph 1.5(a) of this Amendment, by (ii) the Actual Cost of all work performed by the DB Contractor pursuant to this Amendment (including work attributable to the Betterment), as invoiced by the DB Contractor to the Owner.


(c) The determinations and calculations of Betterment described in this Amendment shall exclude right of way acquisition costs. Betterment in connection with right of way acquisition is addressed in Paragraph 15 of the Original Agreement.

1.6 **Miscellaneous**.

- (a) The Owner and the DB Contractor agree to refer to this Amendment, designated by the "Amendment No." and "Agreement Number" indicated on page 1 above, on all future correspondence regarding the Adjustment work that is the subject of this Amendment and to track separately all costs relating to this Amendment and the Adjustment work described herein.
- (b) [Include any other proposed amendments allowed by applicable Law.]

2. General.

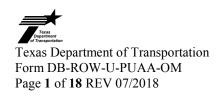
(a) All capitalized terms used in this Amendment shall have the meanings assigned to them in the Original Agreement, except as otherwise stated herein.



- (b) This Amendment may be executed in any number of counterparts. Each such counterpart hereof shall be deemed to be an original instrument but all such counterparts together shall constitute one (1) and the same instrument.
- (c) Except as amended hereby, the Original Agreement shall remain in full force and effect. In no event shall the responsibility, as between the Owner and the DB Contractor, for the preparation of the Plans and the Adjustment of the Owner Utilities be deemed to be amended hereby.
- (d) This Amendment shall become effective upon the later of (a) the date of signing by the last party (either the Owner or the DB Contractor) signing this Amendment, and (b) the completion of TxDOT's review and approval as indicated by the signature of TxDOT's representative below.

APPROVED BY:

TEXAS DEPARTMENT OF TRANSPORTATION	OWNER
By: [Printed Name]	By: [Print Name]
By:Authorized Signature	By: Duly Authorized Representative Signature
TxDOT District Engineer Date:	[Title] [Company]
_ 	Date:
	DB CONTRACTOR
	By: [Print Name]
	By:
	[Title] [Company]
	Date:




	Coun	<u> </u>
	ROW	CSJ No.:
	Cons	t. CSJ No.:
	High	way:
	Fed.	Proj. No.:
	Limit	s: to
	PROJECT UTILITY ADJUSTMENT AGRI (Owner-Managed)	EEMENT
	Agreement No.:U	
	GREEMENT, by and between [DB Contractor], hereinafter in ity Owner], hereinafter identified as the "Owner", is as follows:	
	WITNESSETH	
hereinafter projects as	EAS, the STATE OF TEXAS, acting by and through the Texer identified as "TxDOT", is authorized to design, construct as part of the state highway system throughout the State of Texpressions of Chapters 201, 203, 222, 223, 224 and 228 of and	t, operate, maintain, and improve exas, all in conformance with the
classified a interest in limits) as i	CAS, TxDOT proposes to construct a project identified as the last either Interstate, Toll or Traditional (meaning eligibility in the land occupied by the facility to be relocated within the sindicated below (<i>check one (1) box</i>). Reimbursement will be below in conformance with Transportation Code 203.092,	y based on existing compensable e proposed highway right of way
Int	nterstate	
То	Toll	
☐ Tra	Traditional; and	
WHEREA	EAS, pursuant to that certain [Design-Build Agreement ("DBA	")] [Comprehensive Development

WHEREAS, pursuant to that certain [Design-Build Agreement ("DBA")] [Comprehensive Development Agreement ("CDA")] by and between TxDOT and the DB Contractor with respect to the Project, the DB Contractor has undertaken the obligation to design, construct, finance, operate and maintain the Project and adhere to all requirements in the [DBA][CDA]; and

WHEREAS, the DB Contractor's duties pursuant to the [DBA][CDA] include causing the relocation, removal, or other necessary adjustment of existing Utilities impacted by the Project (collectively, "Adjustment"), subject to the provisions herein; and

WHEREAS, the Project may receive Federal funding, financing and/or credit assistance; and

WHEREAS, the DB Contractor has notified the Owner that certain of its facilities and appurtenances (the "Owner Utilities") are in locational conflict with the Project (and/or the Ultimate Configuration of the Project), and the Owner has decided to undertake the Adjustment of the Owner Utilities and agrees that



the "Project" will be constructed in accordance with §203.092 of the Texas Transportation Code, as amended, and 23 CFR 645 Subpart A (Utility Relocations, Adjustments and Reimbursement); and

WHEREAS, the Owner Utilities and the proposed Adjustment of the Owner Utilities are described as follows [insert below a description of the affected facilities (by type, size and location) as well as a brief description of the nature of the Adjustment work to be performed (e.g., "adjust 12" waterline from approximately Highway Station 100+00 to approximately Highway Station 200+00")]:

____; and

1.


WHEREAS, the Owner recognizes that time is of the essence in completing the work contemplated herein; and

WHEREAS, the DB Contractor and the Owner desire to implement the Adjustment of the Owner Utilities by entering into this Agreement.

AGREEMENT

NOW, THEREFORE, in consideration of these premises and of the mutual covenants and agreements of the parties hereto and other good and valuable consideration, the receipt and sufficiency of which being hereby acknowledged, the DB Contractor and the Owner agree as follows:

Prepa	reparation of Plans. [Cneck one (1) box that applies:]			
	engine estimat Adjust Plans Depart Part 1 Agreer	B Contractor has hired engineering firm(s) acceptable to the Owner to perform all ering services needed for the preparation of plans, required specifications, and cost tes, attached hereto as Exhibit A (collectively, the "Plans"), for the proposed ment of the Owner Utilities. The DB Contractor represents and warrants that the conform to the most recent Utility Accommodation Rules issued by the Texas ment of Transportation ("TxDOT"), set forth in 43 Texas Administrative Code, Chapter 21, Subchapter C, et seq. (the "UAR"). By its execution of this ment or by the signing of the Plans, the Owner hereby approves and confirms that has are in compliance with the "standards" described in Paragraph 3(a)(4).		
	as Exh Utilitie Accom set fort "UAR" approv view n Contra	where has provided plans, required specifications and cost estimates, attached heretonibit A (collectively, the "Plans"), for the proposed Adjustment of the Owner es. The Owner represents and warrants that the Plans conform to the Utility amodation Rules issued by the Texas Department of Transportation ("TxDOT"), as the in 43 Texas Administrative Code Part 1, Chapter 21, Subchapter C, et seq. (the "). By its execution of this Agreement, the DB Contractor and the Owner hereby the Plans. The Owner also has provided to the DB Contractor a Utility plans application in the Interval of the Project. With regard to its preparation of the Plans, owner represents as follows [check one (1) box that applies]:		
		The Owner's employees were utilized to prepare the Plans, and the charges therefore do not exceed the Owner's typical costs for such work.		
		The Owner utilized consulting engineers to prepare the Plans, and the fees for such work are not based upon a percentage of construction costs. Further, such		



fees encompass only the work necessary to prepare the Plans for Adjustment of the Owner Utilities described herein, and do not include fees for work done on any other project. The fees of the consulting engineers are reasonable and are comparable to the fees typically charged by consulting engineers in the locale of the Project for comparable work for the Owner.

- 2. **Review by TxDOT**. The parties hereto acknowledge and agree as follows:
 - (a) Upon execution of this Agreement by the DB Contractor and the Owner, the DB Contractor will submit this Agreement, together with the attached Plans, to TxDOT for its review and approval as part of a package referred to as a "Utility Assembly". The parties agree to cooperate in good faith to modify this Agreement and/or the Plans, as necessary and mutually acceptable to all parties, to respond to any comments made by TxDOT thereon. Without limiting the generality of the foregoing:
 - (1) The Owner agrees to respond (with comment and/or acceptance) to any modified Plans and/or Agreement prepared by the DB Contractor in response to TxDOT comments within **14 business days** after receipt of such modifications; and
 - (2) If the Owner originally prepared the Plans, the Owner agrees to modify the Plans in response to TxDOT comments and to submit such modified Plans to the DB Contractor for its comment and/or approval (and resubmit to TxDOT for its comment and/or approval) within **14 business days** after receipt of TxDOT's comments.

The Owner's failure to timely respond to any modified Plans submitted by the DB Contractor pursuant to this paragraph shall be deemed the Owner's approval of same. If the Owner fails to timely prepare modified Plans which are its responsibility hereunder, then the DB Contractor shall have the right to modify the Plans for the Owner's approval as if the DB Contractor had originally prepared the Plans. The DB Contractor shall be responsible for providing Plans to and obtaining comments on and approval of the Plans from the DB Contractor. The process set forth in this paragraph will be repeated until the Owner, the DB Contractor and TxDOT have all approved this Agreement and the Plans.


(b) The parties hereto acknowledge and agree that TxDOT's review, comments, and/or approval of a Utility Assembly or any component thereof shall constitute TxDOT's approval of the location and manner in which a Utility Assembly will be installed, adjusted, or relocated within the State Highway right of way (the "ROW"), subject to the DB Contractor and Owner's satisfactory performance of the Adjustment work in accordance with the approved Plans. TxDOT has no duty to review Owner facilities or components for their quality or adequacy to provide the intended Utility service.

3. <u>Design and Construction Standards</u>.

- (a) All design and construction performed for the Adjustment work which is the subject of this Agreement shall comply with and conform to the following:
 - (1) All applicable local and State Laws, regulations, decrees, ordinances and policies, including the UAR, the Utility Manual issued by TxDOT (to the extent its requirements are mandatory for the Utility Adjustment necessitated by the Project, communicated to the Owner by the DB Contractor or TxDOT), the requirements of the [DBA][CDA], and the policies of TxDOT;
 - (2) All Federal Laws, regulations, decrees, ordinances and policies applicable to projects receiving Federal funding, financing and/or credit assistance, including without limitation 23 CFR 645 Subparts A and B and the Buy America provisions of 23 U.S.C § 313 and 23 CFR 635.410. The Utility Owner shall supply, upon request by the DB Contractor or TxDOT, proof of compliance with the aforementioned Laws, rules and regulations prior to the commencement of construction;
 - (3) The terms of all governmental permits or other approvals, as well as any private approvals of third parties necessary for such work;
 - (4) The standard specifications, standards of practice, and construction methods (collectively, "standards") which the Owner customarily applies to facilities comparable to the Owner Utilities that are constructed by the Owner or for the Owner by its contractors at the Owner's expense, which standards are current at the time this Agreement is signed by the Owner, and which the Owner has submitted to the DB Contractor in writing; and
 - (5) Owner agrees that all service meters must be placed outside of the State ROW.
- (b) Such design and construction also shall be consistent and compatible with:
 - (1) The DB Contractor's current design and construction of the Project;
 - (2) The Ultimate Configuration for the Project; and
 - (3) Any other utilities being installed in the same vicinity.

The Owner acknowledges receipt from the DB Contractor of Project plans and Ultimate Configuration documents as necessary to comply with the foregoing. In case of any inconsistency among any of the standards referenced in this Agreement, the most stringent standard shall apply.

(c) The plans, specifications, and cost estimates contained in Exhibit A shall identify and detail all Utility facilities that the Owner intends to abandon in place rather than remove, including material type, quantity, size, age, and condition. No facilities containing hazardous or contaminated materials may be abandoned, but shall be specifically identified and removed in accordance with the requirements of subparagraph (a). It is understood and agreed that the DB Contractor shall not pay for the assessment and



remediation or other corrective action relating to soil and ground water contamination caused by the utility facility prior to the removal.

4. <u>Construction by the Owner; Scheduling.</u>

- (a) The Owner hereby agrees to perform the construction necessary to adjust the Owner Utilities. All construction work hereunder shall be performed in a good and workmanlike manner, and in accordance with the Plans (except as modified pursuant to Paragraph 17). The Owner agrees that during the Adjustment of the Owner Utilities, the Owner and its contractors will coordinate their work with the DB Contractor so as not to interfere with the performance of work on the Project by the DB Contractor or by any other party. "Interfere" means any action or inaction that interrupts, interferes, delays or damages Project work.
- (b) The Owner may utilize its own employees or may retain such contractor or contractors as are necessary to adjust the Owner Utilities, through the procedures set forth in Form "Statement Covering Contract Work" attached hereto as Exhibit C. If the Owner utilizes its own employees for the Construction work portion of the Adjustment of Owner Utilities, this form is not required.
- (c) The Owner shall obtain all permits necessary for the construction to be performed by the Owner hereunder, and the DB Contractor shall cooperate in that process as needed. The Owner shall submit a traffic control plan to the DB Contractor as required for Adjustment work to be performed on existing road rights of way.
- (d) The Owner shall commence its construction for Adjustment of each Owner Utility hereunder promptly after (i) receiving written notice to proceed therewith from the DB Contractor, and (ii) any Project right of way necessary for such Adjustment has been acquired either by DB Contractor (for adjusted facilities to be located within the Project right of way) or by the Owner (for adjusted facilities to be located outside of the Project right of way), or a right-of-entry permitting Owner's construction has been obtained from the landowner by the DB Contractor or by the Owner with the DB Contractor's prior approval. The Owner shall notify the DB Contractor at least 72 hours prior to commencing construction for the Adjustment of each Owner Utility hereunder.
- (e) The Owner shall expeditiously stake the survey of the proposed locations of the Owner Utilities being adjusted, on the basis of the final approved Plans. The DB Contractor shall verify that the Owner's Utilities, whether moving to a new location or remaining in place, clear the planned construction of the Project as staked in the field as well as the Ultimate Configuration.

(f)	The Owner shall complete all of the Utility reconstruction and relocation work, including final testing and acceptance thereof [check one (1) box that applies]:		
	On or before [Month] [Day], 20[15].		
	A duration not to exceed calendar days upon notice to proceed by the DE Contractor.		

(g) The amount of reimbursement due to the Owner pursuant to this Agreement for the affected Adjustment(s) shall be reduced by 10% for each 30-day period (and by a pro rata amount of said 10% for any portion of a 30-day period) by which the final completion and acceptance date for the affected Adjustment(s) exceeds the applicable deadline. The provisions of this Paragraph 4(g) shall not limit any other remedy available to the DB Contractor at Law or in equity as a result of the Owner's failure to meet any deadline hereunder.

The above reduction applies except to the extent due to:

- (1) Force Majeure as described in Paragraph 24(c);
- (2) Any act or omission of the DB Contractor, if the Owner fails to meet any deadline established pursuant to Paragraph 4(f); or
- (3) If the DB Contractor and/or TxDOT determine, in their sole discretion, that a delay in the relocation work is the result of circumstances beyond the control of the Owner or Owner's contractor and the DB Contractor will not reduce the reimbursement.

5. <u>Costs of the Work.</u>

- (a) The Owner's costs for Adjustment of each Owner Utility shall be derived from:
 - (1) The accumulated total of costs incurred by the Owner for design and construction of such Adjustment, *plus*
 - (2) The Owner's other related costs to the extent permitted pursuant to Paragraph 5(b) (including without limitation the eligible engineering costs incurred by the Owner for design prior to execution of this Agreement), plus
 - (3) The Owner's right of way acquisition costs, if any, which are reimbursable pursuant to Paragraph 16.

(b)	The Owner's costs associated with Adjustment of the Owner Utilities shall be developed pursuant to the method checked and described below [check only one (1) box]:		
	(1) Actual costs accumulated in accordance with a work order accounting procedure prescribed by the applicable Federal or State regulatory body ("Actual Cost");		
	(2) Actual costs accumulated in accordance with an established accounting procedure developed by the Owner and which the Owner uses in its regular operations ("Actual Cost"); or		
	(3) The agreed sum of \$ ("Agreed Sum"), as supported by the		

analysis of estimated costs attached hereto as part of Exhibit A.

- 6. Responsibility for Costs of Adjustment Work. The Agreed Sum or Actual Cost, as applicable, of all work to be performed pursuant to this Agreement shall be allocated between the DB Contractor and the Owner as identified in Exhibit A and in accordance with § 203.092 of the Texas Transportation Code. An allocation percentage may be determined by application of an eligibility ratio, if appropriate, as detailed in Exhibit A; provided, however, that any portion of an Agreed Sum or Actual Cost attributable to Betterment shall be allocated 100% to the Owner in accordance with Paragraph 10. All costs charged to the DB Contractor by the Owner shall be reasonable and shall be computed using rates and schedules not exceeding those applicable to similar work performed by or for the Owner at the Owner's expense. Payment of the costs allocated to the DB Contractor pursuant to this Agreement (if any) shall be full compensation to the Owner for all costs incurred by the Owner in Adjusting the Owner Utilities (including without limitation costs of relinquishing and/or acquiring right of way).
- 7. <u>Billing, Payment, Records and Audits: Actual Cost Method</u>. The following provisions apply if the Owner's costs are developed under procedure (1) or (2) described in Paragraph 5(b):
 - (a) After (i) completion of all Adjustment work to be performed pursuant to this Agreement, (ii) the DB Contractor's final inspection of the Adjustment work by Owner hereunder (and resolution of any deficiencies found), and (iii) receipt of an invoice complying with the applicable requirements of Paragraph 9, the DB Contractor shall pay to the Owner an amount equal to 90% of the DB Contractor's share of the Owner's costs as shown in such final invoice (less amounts previously paid, and applicable credits). After completion of the DB Contractor's audit referenced in Paragraph 7(c) and the parties' mutual determination of any necessary adjustment to the final invoice resulting therefrom, the DB Contractor shall make any final payment due so that total payments will equal the total amount of the DB Contractor's share reflected on such final invoice (as adjusted, if applicable).
 - (b) When requested by the Owner and properly invoiced in accordance with Paragraph 9, the DB Contractor shall make intermediate payments to the Owner based upon the progress of the work completed at not more than monthly intervals, and such payments shall not exceed 90% of the DB Contractor's share of the Owner's eligible costs as shown in each such invoice (less applicable credits). Intermediate payments shall not be construed as final payment for any items included in the intermediate payment.
 - (c) The Owner shall maintain complete and accurate cost records for all work performed pursuant to this Agreement. The Owner shall maintain such records for four (4) years after receipt of final payment hereunder. The DB Contractor and their respective representatives shall be allowed to audit such records during the Owner's regular business hours. Unsupported charges will not be considered eligible for reimbursement. The parties shall mutually agree upon (and shall promptly implement by payment or refund, as applicable) any financial adjustment found necessary by the DB Contractor's audit. TxDOT, the Federal Highway Administration (FHWA), and their respective representatives also shall be allowed to audit such records upon reasonable notice to the Owner, during the Owner's regular business hours.

- 8. <u>Billing and Payment: Agreed Sum Method</u>. If the Owner's costs are developed under procedure (3) described in Paragraph 5(b), then the DB Contractor shall pay its share of the Agreed Sum to the Owner after completion of:
 - (a) All Adjustment work to be performed pursuant to this Agreement;
 - (b) The DB Contractor's final inspection of the Adjustment work by Owner hereunder (and resolution of any deficiencies found); and
 - (c) The receipt of an invoice complying with the applicable requirements of Paragraph 9.
- 9. <u>Invoices</u>. If the Owner's costs are developed under procedure (1) or (2) described in Paragraph 5(b), then Owner shall list each of the services performed, the amount of time spent and the date on which the service was performed. The original and three (3) copies of each invoice shall be submitted to the DB Contractor at the address for notices stated in Paragraph 22, unless otherwise directed by the DB Contractor pursuant to Paragraph 23, together with:
 - (a) Such supporting information to substantiate all invoices as reasonably requested by the DB Contractor; and
 - (b) Such waivers or releases of liens as the DB Contractor may reasonably require.

The Owner shall make commercially reasonable efforts to submit final invoices not later than 120 days after completion of work. Final invoices shall include any necessary quitclaim deeds pursuant to Paragraph 16, and all applicable record drawings accurately representing the Adjustment as installed. The Owner hereby acknowledges and agrees that any right it may have for reimbursement of any of its costs not submitted to the DB Contractor within 12 months following completion of all Adjustment work to be performed by both parties pursuant to this Agreement shall be deemed to have been abandoned and waived. Invoices shall clearly delineate total costs and those costs that are reimbursable pursuant to the terms of this Agreement.

10. **Betterment**.

- (a) For purposes of this Agreement, the term "Betterment" means any upgrading of an Owner Utility being adjusted that is not attributable to the construction of the Project and is made solely for the benefit of and at the election of the Owner, including but not limited to an increase in the capacity, capability, efficiency or function of the adjusted Utility over that provided by the existing Utility facility or an expansion of the existing Utility facility; provided, however, that the following are not considered Betterments:
 - (1) Any upgrading which is required for accommodation of the Project;
 - (2) Replacement devices or materials that are of equivalent standards although not identical;
 - (3) Replacement of devices or materials no longer regularly manufactured with the next highest grade or size;
 - (4) Any upgrading required by applicable Laws, regulations or ordinances;

- (5) Replacement devices or materials which are used for reasons of economy (e.g., non-stocked items may be uneconomical to purchase); or
- (6) Any upgrading required by the Owner's written "standards" meeting the requirements of Paragraph 3(a)(4) and deemed to be of direct benefit to the Project.

[Include the following for fiber optic Owner Utilities only:] Extension of an Adjustment to the nearest splice boxes shall not be considered a Betterment if required by the Owner in order to maintain its written telephony standards.

	ın orde	r to maii	ntain its written telephony standards.
(b)	that the performing performing govern thereum	ne Owne med in patible v med wit mental nder. Acc	If and agreed that the DB Contractor will not pay for any Betterments and er shall not be entitled to payment therefor. No Betterment may be connection with the Adjustment of the Owner Utilities which is with the Project or the Ultimate Configuration or which cannot be thin the other constraints of applicable Law and any applicable approvals, including without limitation the scheduling requirements cordingly, the parties agree as follows [check the one (1) box that applies [appropriate]:
		The Ac Bettern	ljustment of the Owner Utilities pursuant to the Plans does not include any nent.
		to the C with 2 compar pursuan (ii) the hereby costs 1 calcula Owner	djustment of the Owner Utilities pursuant to the Plans includes Betterment Owner Utilities by reason of <i>[insert explanation, e.g. "replacing 12" pipe 4" pipe]</i> : The Owner has provided to the DB Contractor rative estimates for (i) all costs for work to be performed by the Owner at to this Agreement, including work attributable to the Betterment, and cost to perform such work without the Betterment, which estimates are approved by the DB Contractor. The estimated amount of the Owner's for work hereunder which is attributable to Betterment is \$, ted by <i>subtracting</i> (ii) from (i). The percentage of the total cost of the results work hereunder which is attributable to Betterment is%, ted by <i>subtracting</i> (ii) from (i), which remainder shall be <i>divided</i> by (i).
(c)	If Para	graph 10	(b) identifies Betterment, then the following shall apply:
	(1)	5(b), th DB Co	Owner's costs are developed under procedure (3) described in Paragraph ten the Agreed Sum stated in that Paragraph includes any credits due to the intractor on account of the identified Betterment, and no further adjustment e made on account of same.
	(2)	Paragra Bettern	Owner's costs are developed under procedure (1) or (2) described in aph 5(b), the parties agree as follows [If Paragraph 10(b) identifies ment and the Owner's costs are developed under procedure (1) or (2), the one (1) appropriate provision]:
			The estimated cost stated in Paragraph 10(b) is the agreed and final amount due for Betterment hereunder. Accordingly, each intermediate invoice submitted pursuant to Paragraph 7(b) shall include a credit for an


appropriate percentage of the agreed Betterment amount, proportionate to the percentage of completion reflected in such invoice. The final invoice submitted pursuant to Paragraph 7(a) shall reflect the full amount of the agreed Betterment credit. For each invoice described in this paragraph, the credit for Betterment shall be applied before calculating the DB Contractor's share (pursuant to Paragraph 6) of the cost of the Adjustment work. No other adjustment (either up or down) shall be made based on actual Betterment costs.

The Owner is responsible for the actual cost of the identified Betterment, determined by *multiplying* (a) the Betterment percentage stated in Paragraph 10(b), by (b) the actual cost of all work performed by the Owner pursuant to this Agreement (including work attributable to the Betterment), as invoiced by the Owner to the DB Contractor. Accordingly, each invoice submitted pursuant to either Paragraph 7(a) or Paragraph 7(b) shall credit the DB Contractor with an amount calculated by *multiplying* (x) the Betterment percentage stated in Paragraph 10(b), by (y) the amount billed on such invoice.

- (d) The determinations and calculations of Betterment described in this Paragraph 10 shall exclude right of way acquisition costs. Betterment in connection with right of way acquisition is addressed in Paragraph 16.
- 11. <u>Salvage</u>. For any Adjustment from which the Owner recovers any materials and/or parts and retains or sells the same, after application of any applicable Betterment credit, the DB Contractor is entitled to a credit for the salvage value of such materials and/or parts. If the Owner's costs are developed under procedure (1) or (2) described in Paragraph 5(b), then the final invoice submitted pursuant to Paragraph 7(a) shall credit the DB Contractor with the full salvage value. If the Owner's costs are developed under procedure (3) described in Paragraph 5(b), then the Agreed Sum includes any credit due to the DB Contractor on account of salvage.
- 12. <u>Utility Investigations</u>. At the DB Contractor's request, the Owner shall assist the DB Contractor in locating any Utilities (including appurtenances) which are owned and/or operated by Owner and may be impacted by the Project. Without limiting the generality of the foregoing, in order to help assure that neither the adjusted Owner Utilities nor existing, unadjusted Utilities owned or operated by the Owner are damaged during construction of the Project, the Owner shall mark in the field the location of all such Utilities horizontally on the ground in advance of Project construction in the immediate area of such Utilities.

13. Inspection and Ownership of Owner Utilities.

- (a) The DB Contractor shall have the right, at its own expense, to inspect the Adjustment work performed by the Owner or its contractors, during and upon completion of construction. All inspections of work shall be completed and any comment provided within **five (5) business days** after request for inspection is received.
- (b) The Owner shall accept full responsibility for all future repairs and maintenance of said Owner Utilities. In no event shall the DB Contractor or TxDOT become responsible for making any repairs or maintenance, or for discharging the cost of same. The provisions of this Paragraph 13(b) shall not limit any rights which the Owner may have against the DB




Contractor if either party respectively damages any Owner Utility as a result of its respective Project activities.

- 14. <u>Design Changes</u>. The DB Contractor will be responsible for additional Adjustment design and responsible for additional construction costs necessitated by design changes to the Project made after approval of the Plans, upon the terms specified herein.
- 15. <u>Field Modifications</u>. The Owner shall provide the DB Contractor with documentation of any field modifications, including Utility Adjustment Field Modifications as well as minor changes as described in Paragraph 17(b), occurring in the Adjustment of the Owner Utilities.

16. **Real Property Interests**.

- (a) The Owner has provided, or upon execution of this Agreement shall promptly provide to the DB Contractor, documentation acceptable to TxDOT indicating any right, title or interest in real property claimed by the Owner with respect to the Owner Utilities in their existing location(s). Such claims are subject to TxDOT's approval as part of its review of the DB Contractor's Utility Assembly as described in Paragraph 2. Claims approved by TxDOT as to rights or interests are referred to herein as "Existing Utility Property Interests".
- (b) If acquisition of any new easement or other interest in real property ("Replacement Utility Property Interest") is necessary for the Adjustment of any Owner Utilities, then the Owner shall be responsible for undertaking such acquisition. The Owner shall implement each acquisition hereunder expeditiously so that related Adjustment construction can proceed in accordance with the DB Contractor's Project schedules. The DB Contractor shall be responsible for its share (if any, as specified in Paragraph 6) of the actual and reasonable acquisition costs of any such Replacement Utility Property Interest (including without limitation the Owner's reasonable overhead charges and reasonable legal costs as well as compensation paid to the landowner), excluding any costs attributable to Betterment as described in Paragraph 16(c), and subject to the provisions of Paragraph 16(e); provided, however, that all acquisition costs shall be subject to the DB Contractor's prior written approval. Eligible acquisition costs shall be segregated from other costs on the Owner's estimates and invoices. Any such Replacement Utility Property Interest shall have a written valuation and shall be acquired in accordance with applicable Law.
- (c) The DB Contractor shall pay its share only for a replacement in kind of an Existing Utility Property Interest (e.g., in width and type), unless a Replacement Utility Property Interest exceeding such standard:
 - (1) Is required in order to accommodate the Project or by compliance with applicable Law; or
 - (2) Is called for by the DB Contractor in the interest of overall Project economy.

Any Replacement Utility Property Interest which is not the DB Contractor's cost responsibility pursuant to the preceding sentence shall be considered a Betterment to the extent that it upgrades the Existing Utility Property Interest which it replaces, or in its




entirety if the related Owner Utility was not installed pursuant to an Existing Utility Property Interest. Betterment costs shall be solely the Owner's responsibility.

- (d) For each Existing Utility Property Interest located within the Project right of way, upon completion of the related Adjustment work and its acceptance by the Owner, the Owner agrees to execute a quitclaim deed or other appropriate documentation relinquishing such Existing Utility Property Interest to TxDOT, unless the affected Owner Utility is remaining in its original location or is being reinstalled in a new location within the area subject to such Existing Utility Property Interest. All quitclaim deeds or other relinquishment documents shall be subject to TxDOT's approval as part of its review of the Utility Assembly as described in Paragraph 2. For each Existing Utility Property Interest relinquished by the Owner, the DB Contractor shall do one (1) of the following to compensate the Owner for such Existing Utility Property Interest, as appropriate:
 - (1) If the Owner acquires a Replacement Utility Property Interest for the affected Owner Utility, the DB Contractor shall reimburse the Owner for the DB Contractor's share of the Owner's actual and reasonable acquisition costs in accordance with Paragraph 16(b) and subject to Paragraph 16(c); or
 - (2) If the Owner does not acquire a Replacement Utility Property Interest for the affected Owner Utility, the DB Contractor shall compensate the Owner for the DB Contractor's share of the market value of such relinquished Existing Utility Property Interest, as mutually agreed between the Owner and the DB Contractor and supported by a written valuation.

The compensation, if any, provided to the Owner pursuant to either subparagraph (i) or subparagraph (ii) above shall constitute complete compensation to the Owner for the relinquished Existing Utility Property Interest and any Replacement Utility Property Interest, and no further compensation shall be due to the Owner from the DB Contractor or TxDOT on account of such Existing Utility Property Interest or Replacement Utility Property Interest.

- (e) All Utility Joint Use Acknowledgments (UJUA) or Utility Installation Requests (UIR), Form 1082 shall be subject to TxDOT approval as part of its review of the Utility Assembly as described in Paragraph 2. A Utility Joint Use Acknowledgment is required where an Existing Utility Property Interest exists and the existing or proposed Utility will remain or be adjusted within the boundaries of the Existing Utility Property Interest. All other accommodations not located on Existing Utility Property Interests will require a Utility Installation Request, Form 1082.
- 17. <u>Amendments and Modifications</u>. This Agreement may be amended or modified only by a written instrument executed by the parties hereto, in accordance with Paragraph 17(a) or Paragraph 17(b) below:
 - (a) Except as otherwise provided in Paragraph 17(b), any amendment or modification to this Agreement or the Plans attached hereto shall be implemented by a Utility Adjustment Agreement Amendment ("UAAA") in the form of Exhibit B hereto (DB-ROW-U-UAAA-OM). The UAAA form can be used for a new scope of work with concurrence of the DB Contractor and TxDOT as long as the Design and Construction responsibilities have not changed. Each UAAA is subject to the review and approval of TxDOT, prior to



its becoming effective for any purpose and prior to any work being initiated thereunder. The Owner agrees to keep and track costs for each UAAA separately from other work being performed.

- (b) For purposes of this Paragraph 17(b), "Utility Adjustment Field Modification" shall mean any horizontal or vertical design change from the Plans included in a Utility Assembly previously approved by TxDOT, due either to design of the Project or to conditions not accurately reflected in the approved Utility Assembly (e.g., shifting the alignment of an 8 inch water line to miss a modified or new roadway drainage structure). A Utility Adjustment Field Modification agreed upon by the DB Contractor and the Owner does not require a UAAA, provided that the modified Plans have been submitted to TxDOT for its review and comment. A minor change (e.g., an additional water valve, an added Utility marker at a ROW line, a change in vertical bend, etc.) will not be considered a Utility Adjustment Field Modification and will not require a UAAA, but shall be shown in the documentation required pursuant to Paragraph 15.
- 18. **Entire Agreement**. This Agreement embodies the entire agreement between the parties and there are no oral or written agreements between the parties or any representations made which are not expressly set forth herein.
- 19. Assignment; Binding Effect; TxDOT as Third Party Beneficiary. The Owner and the DB Contractor may not assign any of its rights or delegate any of its duties under this Agreement without the prior written consent of the other parties and of TxDOT, which consent may not be unreasonably withheld or delayed; provided, however, that the DB Contractor may assign any of its rights and/or delegate any of its duties to TxDOT or to any other entity with which TxDOT contracts to fulfill the DB Contractor's obligations at any time without the prior consent of the Owner.

This Agreement shall bind the Owner, the DB Contractor and their successors and permitted assigns, and nothing in this Agreement nor in any approval subsequently provided by any party hereto shall be construed as giving any benefits, rights, remedies, or claims to any other person, firm, corporation or other entity, including, without limitation, any contractor or other party retained for the Adjustment work or the public in general; *provided, however*, that the Owner and the DB Contractor agree that although TxDOT is not a party to this Agreement, TxDOT is intended to be a third-party beneficiary to this Agreement.

20. Breach by the Parties.

- (a) If the Owner claims that the DB Contractor has breached any of its obligations under this Agreement, the Owner will notify the DB Contractor and TxDOT in writing of such breach, and the DB Contractor shall have **30 days** following receipt of such notice in which to cure such breach, before the Owner may invoke any remedies which may be available to it as a result of such breach; *provided, however*, that both during and after such period TxDOT shall have the right, but not the obligation, to cure any breach by the DB Contractor. Without limiting the generality of the foregoing:
 - (1) TxDOT shall have no liability to the Owner for any act or omission committed by the DB Contractor in connection with this Agreement; and

- (2) In no event shall TxDOT be responsible for any repairs or maintenance to the Owner Utilities adjusted pursuant to this Agreement.
- (b) If the DB Contractor claims that the Owner has breached any of its obligations under this Agreement, the DB Contractor will notify the Owner and TxDOT in writing of such breach, and the Owner shall have **30 days** following receipt of such notice in which to cure such breach, before the DB Contractor or the DB Contractor may invoke any remedies which may be available to it as a result of such breach.
- 21. <u>Traffic Control</u>. The DB Contractor shall provide traffic control or shall reimburse the Owner for the DB Contractor's share (if any, as specified in Paragraph 6) of the costs for traffic control made necessary by the Adjustment work performed by either the DB Contractor or the Owner pursuant to this Agreement, in compliance with the requirements of the Texas Manual on *Uniform Traffic Control Devices*. Betterment percentages calculated in Paragraph 10 shall also apply to the traffic control costs.
- 22. <u>Notices</u>. Except as otherwise expressly provided in this Agreement, all notices or communications pursuant to this Agreement shall be sent or delivered to the following:

Owner:	Address Line #1
	Address Line #2
	City, State Zip
	Phone: ()
	Fax: () -
DB Contractor:	Address Line #1
	Address Line #2
	City, State Zip
	Phone: ()
	Fax: () -


A party sending a notice of default of this Agreement to another party shall also send a copy of such notice to TxDOT at the following address:

Texas Department of Transportation Attention: Project Finance, Debt & Strategic Contracts Division 125 E 11th Street Austin, TX 78701-2483 Any notice or demand required herein shall be given (a) personally, (b) by certified or registered mail, postage prepaid, return receipt requested, or (c) by reliable messenger or overnight courier to the appropriate address set forth above. Any notice served personally shall be deemed delivered upon receipt and served by certified or registered mail or by reliable messenger or overnight courier shall be deemed delivered on the date of receipt as shown on the addressee's registry or certification of receipt or on the date receipt is refused as shown on the records or manifest of the U.S. Postal Service or such courier. Any party may designate any other address for this purpose by written notice to all other parties; TxDOT may designate another address by written notice to all parties.


- 23. <u>Approvals</u>. Any acceptance, approval, or any other like action (collectively "Approval") required or permitted to be given by either the DB Contractor or the Owner pursuant to this Agreement:
 - (a) Must be in writing to be effective (except if deemed granted pursuant hereto);
 - (b) Shall not be unreasonably withheld or delayed; and if Approval is withheld, such withholding shall be in writing and shall state with specificity the reason for withholding such Approval, and every effort shall be made to identify with as much detail as possible what changes are required for Approval; and
 - (c) Except for approvals by TxDOT, and except as may be specifically provided otherwise in this Agreement, shall be deemed granted if no response is provided to the party requesting an Approval within the time period prescribed by this Agreement (or if no time period is prescribed, then **14 calendar days**), commencing upon actual receipt by the party from which an Approval is requested or required, of a request for Approval from the requesting party. All requests for Approval shall be sent out by the requesting party to the other party in accordance with Paragraph 22.

24. Time; Force Majeure.


- (a) Time is of the essence in the performance of this Agreement.
- (b) All references to "days" herein shall be construed to refer to calendar days, unless otherwise stated.
- (c) No party shall be liable to another party for any delay in performance under this Agreement from any cause beyond its control and without its fault or negligence ("Force Majeure"), such as acts of God, acts of civil or military authority, fire, earthquake, strike, unusually severe weather, floods or power blackouts. If any such event of Force Majeure occurs, the Owner agrees, if requested by the DB Contractor, to accelerate its efforts hereunder if reasonably feasible in order to regain lost time, so long as the DB Contractor agrees to reimburse the Owner for the reasonable and actual costs of such efforts.
- 25. <u>Continuing Performance</u>. In the event of a dispute, the Owner and the DB Contractor agree to continue their respective performance hereunder to the extent feasible in light of the dispute, including paying billings, and such continuation of efforts and payment of billings shall not be construed as a waiver of any legal right.



- 26. **Equitable Relief**. The DB Contractor and the Owner acknowledge and agree that delays in Adjustment of the Owner Utilities will impact the public convenience, safety and welfare, and that (without limiting the parties' remedies hereunder) monetary damages would be inadequate to compensate for delays in the construction of the Project. Consequently, the parties hereto (and TxDOT as well, as a third party beneficiary) shall be entitled to specific performance or other equitable relief in the event of any breach of this Agreement which threatens to delay construction of the Project; *provided, however*, that the fact that specific performance or other equitable relief may be granted shall not prejudice any claims for payment or otherwise related to performance of the Adjustment work hereunder.
- Authority. The Owner and the DB Contractor each represent and warrant to the other party that the warranting party possesses the legal authority to enter into this Agreement and that it has taken all actions necessary to exercise that authority and to lawfully authorize its undersigned signatory to execute this Agreement and to bind such party to its terms. Each person executing this Agreement on behalf of a party warrants that he or she is duly authorized to enter into this Agreement on behalf of such party and to bind it to the terms hereof.
- 28. <u>Cooperation</u>. The parties acknowledge that the timely completion of the Project will be influenced by the ability of the Owner (and its contractors) and the DB Contractor to coordinate their activities, communicate with each other, and respond promptly to reasonable requests. Subject to the terms and conditions of this Agreement, the Owner and the DB Contractor agree to take all steps reasonably required to coordinate their respective duties hereunder in a manner consistent with the DB Contractor's current and future construction schedules for the Project. The Owner further agrees to require its contractors to coordinate their respective work hereunder with the DB Contractor.
- 29. <u>Termination</u>. If the Project is canceled or modified so as to eliminate the necessity of the Adjustment work described herein, then the DB Contractor shall notify the Owner in writing and the DB Contractor reserves the right to thereupon terminate this Agreement. Upon such termination, the parties shall negotiate in good faith an amendment that shall provide mutually acceptable terms and conditions for handling the respective rights and liabilities of the parties relating to such termination.
- 30. **Nondiscrimination**. Each party hereto agrees, with respect to the work performed by such party pursuant to this Agreement that such party shall not discriminate on the grounds of race, color, sex, national origin or disability in the selection and/or retention of contractors and consultants, including procurement of materials and leases of equipment.
- 31. <u>Applicable Law, Jurisdiction and Venue</u>. This Agreement shall be governed by the Laws of the State of Texas, without regard to the conflict of laws principles thereof. Venue for any action brought to enforce this Agreement or relating to the relationship between any of the parties shall be the District Court of _____ County, Texas [or the United States District Court for the Western District of Texas (Austin)].
- 32. Relationship of the Parties. This Agreement does not in any way, and shall not be construed to, create a principal/agent or joint venture relationship between the parties hereto and under no circumstances shall the Owner or the DB Contractor be considered as or represent itself to be an agent of the other.



- 33. Waiver of Consequential Damages. No party hereto shall be liable to any other party to this Agreement, whether in contract, tort, equity, or otherwise (including negligence, warranty, indemnity, strict liability, or otherwise), for any punitive, exemplary, special, indirect, incidental, or consequential damages, including, without limitation, loss of profits or revenues, loss of use, claims of customers, or loss of business opportunity.
- 34. <u>Captions</u>. The captions and headings of the various paragraphs of this Agreement are for convenience and identification only, and shall not be deemed to limit or define the content of their respective paragraphs.
- 35. <u>Counterparts</u>. This Agreement may be executed in any number of counterparts. Each such counterpart hereof shall be deemed to be an original instrument but all such counterparts together shall constitute one (1) and the same instrument.
- 36. <u>Effective Date</u>. This Agreement shall become effective upon the later of (a) the date of signing by the last party (either the Owner or the DB Contractor) signing this Agreement, and (b) the date of TxDOT's approval as indicated by the signature of TxDOT's representative below.



APPROVED BY:

TEXAS DEPARTMENT OF TRANSPORTATION

TRANSPORTATION	OWNER		
By: [Printed Name]	By: [Print Owner Name]		
By:Authorized Signature TxDOT District Engineer Date:	By:		
	DB CONTRACTOR		
	By: [Print Name]		
	By:		
	Date:		

County:	
ROW CSJ No.:	
Const. CSJ No.:	
Highway:	
Fed. Proj. No.:	
Limits:	to


EXHIBIT A

PLANS, SPECIFICATIONS, COST ESTIMATES AND ALLOCATION

County:	
ROW CSJ No.:	
Const. CSJ No.:	
Highway:	
Fed. Proj. No.:	
Limits:	to

EXHIBIT B

UTILITY ADJUSTMENT AGREEMENT AMENDMENT (DB-ROW-U-UAAA-OM)



County:	
ROW CSJ No.:	
Const. CSJ No.:	
Highway:	
Fed. Proj. No.:	
Limits:	to
REEMENT AMENDMEN	T
nagad)	

UTILITY ADJUSTMENT AGREEMENT AMENDMENT (Owner-Managed)

(Amenament No. to Agreement No.: $- \cup -$	(Amendment No.	to Agreement No.:	- U -
---	----------------	-------------------	-------

THIS AMENDMENT TO PROJECT UTILITY ADJUSTMENT AGREEMENT (this "Amendment"), by and between, [DB Contractor] hereinafter identified as the "DB Contractor" and [Utility Owner], hereinafter identified as the "Owner", is as follows:

WITNESSETH

WHEREAS, the STATE of TEXAS, acting by and through the Texas Department of Transportation, hereinafter identified as "TxDOT", proposes to construct the project identified above (the "Project", as more particularly described in the "Original Agreement", defined below); and

WHEREAS, pursuant to that certain [Design-Build Agreement ("DBA")] [Comprehensive Development Agreement ("CDA")] by and between TxDOT and the DB Contractor with respect to the Project, the DB Contractor has undertaken the obligation to design, construct, and potentially maintain the Project, including causing the removal, relocation, or other necessary adjustment of existing Utilities impacted by the Project (collectively, "Adjustment"); and

WHEREAS, the Owner and DB Contractor are parties to that certain executed Project Utility Adjustment Agreement (PUAA) designated by the "Agreement No." indicated above, as amended by previous amendments, if any (the "Original Agreement"), which provides for the Adjustment of certain Utilities owned and/or operated by the Owner (the "Owner Utilities"); and

WHEREAS, the parties are required to utilize this Amendment form in order to modify the Original Agreement to add the Adjustment of Owner Utilities facilities not covered by the Original Agreement; and


WHEREAS, the parties desire to amend the Original Agreement to add additional Owner Utility facility(ies), on the terms and conditions hereinafter set forth.

NOW, THEREFORE, in consideration of the agreements contained herein, the parties hereto agree as follows:

1. **Amendment**. The Original Agreement is hereby amended as follows:

Plans.


(a) The description of the Owner Utilities and the proposed Adjustment of the Owner Utilities in the Original Agreement is hereby amended to add the following Utility



	descrip waterli	otion of the affected facilities (by type, size and location) as well as a brief of the nature of the Adjustment work to be performed (e.g., "adjust 12" in from approximately Highway Station 100+00 to approximately Highway 200+00")]:			
(b)		The Plans, as defined in Paragraph 1 of the Original Agreement, are hereby amended to add thereto the Plans, specifications and cost estimates attached hereto as <u>Exhibit A</u> .			
(c)	The Plans attached hereto as <u>Exhibit A</u> , along with this Amendment, shall be submitted upon execution to TxDOT in accordance with Paragraph 2 of the Original Agreement and Paragraph 2 shall apply to this Amendment and the Plans attached hereto in the same manner as if this Amendment were the Original Agreement. If the Owner claims a Existing Utility Property Interest for any of the Additional Owner Utilities documentation with respect to such claim shall be submitted to TxDOT as part of this Amendment and the attached Plans, in accordance with Paragraph 16(a) of the Original Agreement.				
(d)	Paragraph 4(f) of the Original Agreement is hereby amended to add the following deadline for the Adjustment of the Additional Owner Utilities [check one (1) box that applies]:				
		Owner shall complete all of the Utility reconstruction and relocation work, including final testing and acceptance thereof, on or before [Month] [Day] , 2015 .			
		Owner shall complete all of the Utility reconstruction and relocation work, including final testing and acceptance thereof, within calendar days after delivery to Owner of a notice to proceed by DB Contractor;			
(e)	with A	rposes of Paragraph 5(b) of the Original Agreement, the Owner's costs associated djustment of the Additional Owner Utilities shall be developed pursuant to the d checked and described below [check only one (1) box]:			
		(1) Actual costs accumulated in accordance with a work order accounting procedure prescribed by the applicable Federal or State regulatory body (" Actual Cost ");			
		(2) Actual costs accumulated in accordance with an established accounting procedure developed by the Owner and which the Owner uses in its regular operations ("Actual Cost"); or			
		(3) The agreed sum of <u>\$</u> (" Agreed Sum "), as supported by the analysis of estimated costs attached hereto as part of <u>Exhibit A</u> .			
(f)	Sum o	rposes of Paragraph 6 of the Original Agreement, responsibility for the Agreed r Actual Cost, as applicable, of all Adjustment work to be performed pursuant to mendment shall be allocated between the DB Contractor and the Owner as			

identified in Exhibit A and in accordance with §203.092 of the Texas Transportation

facility(ies) ("Additional Owner Utilities") and proposed Adjustment(s) [insert below a



Code. An allocation percentage may be determined by application of an eligibility ratio, if appropriate, as detailed in <u>Exhibit A</u>; *provided, however*, that any portion of an Agreed Sum or Actual Cost attributable to Betterment shall be allocated 100% to the Owner in accordance with Paragraph 10 of the Original Agreement.

(g)	_	Paragraph 10(b) of the Original Agreement is hereby amended to add the following [Check the <u>one</u> (1) box that applies]:				
		The Adjustment of the Additional Owner Utilities, pursuant to the Plans as amended herein, does not include any Betterment.				
		The Adjustment of the Additional Owner Utilities, pursuant to the Plans as amended herein, includes Betterment to the Additional Owner Utilities by reason of [insert explanation, e.g. "replacing 12" pipe with 24" pipe]:				
		The Owner has provided to the DB Contractor comparative estimates for (i) all costs for work to be performed by the Owner pursuant to this Amendment, including work attributable to the Betterment, and (ii) the cost to perform such work without Betterment, which estimates are hereby approved by the DB Contractor. The estimated amount of the Owner's costs for work under this Agreement which is attributable to Betterment is \$\sum_{\text{out}}\$, calculated by subtracting (ii) from (i). The percentage of the total cost of the Owner's work hereunder which is attributable to Betterment is \$\sum_{\text{out}}\$%, calculated by subtracting (ii) from (i) which remainder shall be divided by (i).				
(h)		The following shall apply to any Betterment described in Paragraph 1(g) of this Amendment:				
	(i)	If the Owner's costs are developed under procedure (3) described in Paragraph 1(e) of this Amendment, then the Agreed Sum stated in that Paragraph includes any credits due to the DB Contractor on account of the identified Betterment, and no further adjustment shall be made on account of same.				
	(ii)	If the Owner's costs are developed under procedure (1) or (2) described in Paragraph 1(e) of this Amendment, the parties agree as follows [check the one (1) appropriate provision]:				
		The estimated cost stated in Paragraph 1(g) of this Amendment is the agreed and final amount due for Betterment under this Amendment. Accordingly, each intermediate invoice submitted for Adjustment(s) of the Additional Owner Utilities pursuant to Paragraph 7(b) of the Original Agreement shall credit the DB Contractor with an appropriate amount of the agreed Betterment amount, proportionate to the percentage of completion reflected in such invoice. The final invoice submitted for Adjustment(s) of the Additional Owner Utilities pursuant to Paragraph 7(a) of the Original Agreement shall reflect the full amount of the agreed Betterment credit. For each invoice described in this paragraph, the credit for Betterment shall be applied before calculating the DB Contractor's share (pursuant to Paragraph 1(e) of this Amendment) of the cost of the				

Adjustment work. No other adjustment (either up or down) shall be made based on actual Betterment costs.

- The Owner is responsible for the Actual Cost of the identified Betterment, determined by *multiplying* (a) the Betterment percentage stated in Paragraph 1(g) of this Amendment, by (b) the actual cost of all work performed by the Owner pursuant to this Amendment (including work attributable to the Betterment), as invoiced by the Owner to the DB Contractor. Accordingly, each invoice submitted for Adjustment of the Additional Owner Utilities pursuant to either Paragraph 7(a) or Paragraph 7(b) of the Original Agreement shall credit the DB Contractor with an amount calculated by *multiplying* (x) the Betterment percentage stated in Paragraph 1(g) of this Amendment, by (y) the amount billed on such invoice.
- (i) The determinations and calculations of Betterment described in this Amendment shall exclude right of way acquisition costs. Betterment in connection with ROW acquisition is addressed in Paragraph 16 of the Original Agreement.
- (j) Owner and the DB Contractor agree to refer to this Amendment, designated by the "Amendment No." and "Agreement number" indicated on page 1 above, on all future correspondence regarding the Adjustment work that is the subject of this Amendment and to track separately all costs relating to this Amendment and the Adjustment work described herein.
- (k) [Include any other proposed amendments in compliance with the applicable Law.]

2. General.

- (a) All capitalized terms used in this Amendment shall have the meanings assigned to them in the Original Agreement, except as otherwise stated herein.
- (b) This Amendment may be executed in any number of counterparts. Each such counterpart hereof shall be deemed to be an original instrument but all such counterparts together shall constitute one (1) and the same instrument.
- (c) Except as amended hereby, the Original Agreement shall remain in full force and effect. In no event shall the responsibility, as between the Owner and the DB Contractor, for the preparation of the Plans and the Adjustment of the Owner Utilities be deemed to be amended hereby.
- (d) This Amendment shall become effective upon the later of (a) the date of signing by the last party (either the Owner or the DB Contractor) signing this Amendment, and (b) the completion of TxDOT's review and approval as indicated by the signature of TxDOT's representative below.



APPROVED BY:

TEXAS DEPARTMENT OF TRANSPORTATION	OWNER
By: [Printed Name]	By: [Print Owner Name]
By:Authorized Signature	By:
TxDOT District Engineer	[Title] [Company]
Date:	Date:
	DB CONTRACTOR
	By: [Print Name]
	By:
	[Title] [Company]
	Date:



County:	
ROW CSJ No.:	
Const. CSJ No.:	
Highway:	
Fed. Proj. No.:	
Limits:	to

EXHIBIT C

STATEMENT COVERING CONTRACT WORK



STATEMENT COVERING UTILITY CONSTRUCTION CONTRACT WORK


(AS APPEARING IN ESTIMATE)

			U-No
Distri	ict: _		
Coun	ıty: _		ROW CSJ No.:
Feder	ral P	roject No.:	Highway No.:
fully done	cogr on a	nizant of the facts and make the contract basis as appears in the	representative of, hereinafter referred to as Owner , am following statements in respect to work which will or may be estimate to which this statement is attached. for Owner to contract this adjustment, or Owner is not
adequ	uatel	-	n the necessary work on this project with its own forces to the
		Procedure	e to be Used in Contracting Work
	A.	awarded to the lowest quali	accomplished through open advertising and contract is to be ified bidder who submits a proposal in conformity with the as for the work to be performed.
	В.	known qualified contractors a who submits a proposal in con	ecomplished by circulating to a list of pre-qualified contractors or and such contract is to be awarded to the lowest qualified bidder aformity with the requirements and specifications for the work to known contractors are listed below:
		1	
		2	
		3	
		4	
		5	
	C.	regularly performed for Owne	ander an existing continuing contract under which certain work is er and under which the lowest available costs are developed. (If ork is to be done under an existing contract, give detailed eto.)
	D.	The utility proposes to contra	ct outside the foregoing requirements and therefore evidence in



support of its proposal is attached to the estimate in order to obtain the concurrence of the State, and the Federal Highway Administration Division Engineer where applicable, prior to taking action thereon (approval of the agreement shall be considered as approval of such proposal).

	proposal).	greement snam be considered as approval of such
E.	The utility plans and specifications, with construction contract awarded by the State.	the consent of the State, will be included in the
[Signatu	re of Officer/Representative]	Date
Title of	COfficer/Representative]	



DB Contractor's Utility Design Coordinator

	Utility 1	No Conflict Sign-Off Form
Utility Design Coordina	ator:	
Date plans received:		
Utility Company:		
Assembly "U" number:		
Type of Utilities:		
Date on Utility's plans:		No. of sheets in Utility's plans:
review of the above re	eferenced Utility Plated and have not ide	(UDC) on behalf of the DB Contractor () certify that a lans concerning the proposed highway improvements on the entified any conflicts between the Utility's proposed relocation
walls, traffic signals,	illumination, signs	I to pavement structures, drainage facilities, bridges, retaining, foundations, duct/conduit, ground boxes, erosion contro DB Contractor-Managed Utilities.
Any design changes to Contractor's Utility Ma		he signing of this form will be coordinated through the DE ed Utility Owner.
Check box if an	y areas of concern a	and insert comments below:
There is a		
Utility Design Coordinator: (UDC)	(Signature)	Date
	(Print Name)	
Utility Coordination Firm:	(Print Name)	



DB Contractor's Utility Manager

	Utility N	No Conflict Sign-Of	f Form
Utility Manager:			
Date plans received:			
Utility Company:			
Assembly "U" number	r:		
Type of Utilities:			
Date on Utility's plans	<u></u>	No. of sheets in	n Utility's plans:
of the above reference been completed and hexisting and/or proposed The proposed Utility	ed Utility Plans concertainty and Utilities. Plans conform to Title	erning the proposed y conflicts between	DB Contractor () certify that a review highway improvements on the has the Utility's proposed relocation and any dministrative Code, Section 21.31 – 21.56
of the Utility Accomm	nodation Rules.		
Check box if a	any areas of concern a	and insert comments	below:
Utility Manager:			
(UM)	(Signature)		Date
Utility Design	(Print Name)		
Coordinator: (UDC)	(Signature)		Date
	(Print Name)		
Utility Coordination Firm:			
	(Print Name)		



Utility Installation Request

PERMIT NUMBER	1				
GLOBAL POSITIONING SYSTEM COORDINATES (GPS) NORTH AMERICAN DATUM 1983, (1993 ADJUSTMENT) IN DECIMAL DEGREES(DD)					
	LATITUDE (DD)	LONGITUDE (DD)			
BEGIN					
END					

We will construct and maintain the line on the highway right of way as shown on the attached drawing and in accordance with the rules, regulations and policies of the Texas Department of Transportation (TxDOT), and all governing laws, including, but not limited to, the "Texas Engineering Practice Act," "Federal Clean Water Act," the "National Endangered Species Act," "Americans with Disabilities Act," and the "Federal Historic Preservation Act." Upon request by TxDOT at any time, we will submit to TxDOT proof of compliance with all governing laws, rules and regulations before commencement of construction. Plans shall include the design, proposed location, vertical elevations, and horizontal alignments of the facility based on the department's survey datum, the relationship to existing highway facilities and the right of way line, traffic safety and access procedures, and location of existing utilities that may be affected by the proposed utility facility. The location and description of the proposed line and appurtenances is more fully shown by a complete set of drawings attached to this Utility Installation Request (Request). We will give plans to TxDOT for each future proposed modification or expansion to our facility and TxDOT will have 30 days to review and approve the plans prior to commencement of the work. A new Request may be required as a condition of approval. Our organization will use Best Management Practices to minimize erosion and sedimentation resulting from the proposed installation, and we will revegetate the project area as indicated under "Revegetation Special Provisions." We will also ensure that traffic control measures complying with applicable portions of the Texas Manual of Uniform Traffic Control Devices will be installed and maintained for the duration of this installation.

When installing, modifying or maintaining our utility on controlled access facilities, we shall conform to the Texas Transportation Code, Title 6 Roadways, Chapter 203, Subchapter C, Control of Access, §203.031 (http://www.statutes. legis.state.tx.us/). We shall limit access for servicing this installation to access via (a) frontage roads where provided, (b) nearby or adjacent public roads or streets, (c) trails along or near the highway right of way lines, connecting only to an intersecting road; from any one or all of which entry may be made to the outer portion of the highway right of way for normal service and maintenance operations. Our rights of access to the through traffic roadways and ramps shall be subject to the same rules and regulations that apply to the general public.

It is expressly understood that TxDOT does not purport hereby to grant any right, claim, title or easement in or upon highway right of way. TxDOT may require us to relocate this line, subject to the provisions of governing laws, by giving us at least 30 days written notice. We understand a new Request will be required for the relocation. We will notify TxDOT prior to commencement of any operation which requires pruning of trees so that TxDOT may provide specifications to govern performance of work, including trimming, topping, tree balance, type of cuts, painting cuts and



clean up. We understand that these specifications are intended to preserve TxDOT's considerable investment in highway beautification plantings and by reducing damage due to trimming and to protect known endangered species.

Our installation shall not damage any part of the roadway structure or associated appurtenances. We will make adequate provisions to cause minimum inconveniences to the traveling public and adjacent property owners. We will not open-cut driveways or intersecting roadways without specific written permission from the owner.

Following approval, we will begin construction on or after	
	Month / Day / Year

We understand TxDOT may place additional provisions and requirements as listed below, based upon, but not limited to, the type of utility being installed, local site conditions, soil types and traffic.

Additional Provisions and Requirements (for TxDOT input only)
General Special Provisions:
Are attached.
Are not attached.
As-built Plans/Certifications of Construction:
Are required and shall be certified as accurate by an authorized representative of the company.
☐ Are required and shall be signed and sealed by a State of Texas Licensed Professional Engineer.
Are not required
Certification that utility was installed as approved
 Re-vegetation Special Provisions: In order to minimize erosion and sedimentation resulting from the proposed installation, the project area will be re-vegetated:
☐ In accordance with TxDOT's Standard Specification Item 164 which specifies the appropriate grass seed mix to be used; or
As indicated on the attachment.
TxDOT Representative to be notified 48 hours prior to beginning construction:

If approved, we understand we will assume all risks associated with this installation within the TxDOT right of way. These risks include injuries to our workers, damage to contiguous utility lines that may be in the area and injuries or damage resulting from our failure to properly install and maintain the line.

If the character, use or function of our installation is materially changed from that approved under this Request, we will notify TxDOT within 30 days after the change. In the event of a voluntary or involuntary loss of public utility status, or other legal authority for longitudinal placement of the utility facility in the highway, or there is an abandonment of the facility without the approval of TxDOT, we will, at our expense, remove the unauthorized portion of the facility from the right of way.

If installation of the line is not begun prior to the 91st calendar day from date of issuance, we acknowledge that, unless otherwise extended, TxDOT's approval of this Request will automatically **expire**, and we will be required to resubmit our Request. All Request submissions, whether due to expiration of approval under this paragraph or new Requests for modifications and relocations shall be in accordance with the governing laws, rules, regulations and policies existing at the time of submission. In the event we fail to comply with any or all of the requirements as set forth in this Request, the State may take such action as it deems appropriate to compel our compliance.

By signing as/for the requestor below, I certify that I am authorized to represent the requestor, that I agree to the provisions and requirements included in this Utility Installation Request, and our commencement of construction will further attest to our review and acceptance of said additional provisions and requirements.



	REQUESTOR			APPROVED BY TXDOT		
Date:			Date:			
By:			By:			
Signature:			Signature:			
Title:			Title:	District Engineer (or designee)		
Address:			Address:			
City	State	Zip Code	City	State	Zip Code	
()					<u> </u>	
Area Code	Telephone Num	ber	Area Code	Telephone Num	nber	

GENERAL SPECIAL PROVISION

1. Requestor agrees to perform all project coordination, scheduling, notifications, permit requirements and submittals through TxDOT's designated design-build contractor or Developer listed below:

[Insert contractors contact information]



UTILITY JOINT USE ACKNOWLEDGMENT REIMBURSABLE UTILITY ADJUSTMENT

Agreement No.:
County:
Highway:
Limits:
From to

WHEREAS, the <u>State of Texas</u>, ("State"), acting by and through the Texas Department of Transportation ("TxDOT"), proposes to make certain highway improvements on that section of the above-indicated highway; and

WHEREAS, the _____, ("Utility"), proposes to adjust or relocate certain of its facilities, if applicable, and retain title to any property rights it may have on, along or across, and within or over such limits of the highway right of way as indicated by the location map attached hereto.

NOW, THEREFORE, in consideration of the covenants and acknowledgments herein contained, the parties mutually agree as follows:

It is agreed that joint usage for both highway and utility purposes will be made of the area within the highway right of way limits as such area is defined and to the extent indicated on the aforementioned plans or sketches. Nothing in this Acknowledgment shall serve to modify or extinguish any compensable property interest vested in the **Utility** within the above described area. If the facilities shown in the aforementioned plans need to be altered or modified or new facilities constructed to either accommodate the proposed highway improvements or as part of **Utility's** future proposed changes to its own facilities, **Utility** agrees to notify **TxDOT** at least 30 days prior thereto, and to furnish necessary plans showing location and type of construction, unless an emergency situation occurs and immediate action is required. If an emergency situation occurs and immediate action is required, **Utility** agrees to notify **TxDOT** promptly. If such alteration, modification or new construction is in using said highway, **TxDOT** shall have the right, after receipt of such notice, to prescribe such regulations as necessary for the protection of the highway facility and the traveling public using said highway. Such regulations shall not extend, however, to requiring the placement of intended overhead lines underground or the routing of any lines outside of the area of joint usage above described.

If **Utility's** facilities are located along a controlled access highway, **Utility** agrees that ingress and egress for servicing its facilities will be limited to frontage roads where provided, nearby or adjacent public roads and streets, or trails along or near the highway right of way lines which only connect to an intersecting road. Entry may be made to the outer portion of the highway right of way from any one or all access points. Where supports, manholes or other appurtenances of the **Utility's** facilities are located in medians or interchange areas, access from the through-traffic roadways or ramps will be allowed by permit issued by the **State** to the **Utility** setting forth the conditions for policing and other controls to protect highway users. In an emergency situation, if the means of access or service operations as herein provided will not permit emergency repairs as required for the safety and welfare of the public, the **Utility** shall have a temporary right of access to and from the through-traffic roadways and ramps as necessary to accomplish the required repairs, provided **TxDOT** is notified immediately highway traffic. Except as expressly provided herein, the **Utility's** rights of access to the through-traffic roadways and/or ramps shall be subject to the same rules and regulations that apply to the general public.

If **Utility's** facilities are located along a non-controlled access highway, the **Utility's** rights of ingress and egress to the through-traffic roadways and/or ramps are subject to the same rules and regulations that apply to the general public.



Participation in actual costs incurred by the Utility for any future adjustment, removal or relocation of utility facilities required by highway construction shall be in accordance with applicable laws of the State of Texas.

Utility will, by written notice, advise **TxDOT** of the beginning and completion dates of the adjustment, removal or relocation, and thereafter, agrees to perform such work diligently, and to conclude said adjustment, removal or relocation by the stated completion date. The completion date shall be extended for delays caused by events outside **Utility's** control, including an event of Force Majeure, which shall include a strike, war or act of war (whether an actual declaration of war is made or not), insurrection, riot, act of public enemy, accident, fire, flood or other act of God, sabotage, or any other event in which **Utility** has exercised all due care in the prevention thereof so that the causes or other events are beyond the control and without the fault or negligence of **Utility**.

It is expressly understood that **Utility** conducts the new installation, adjustment, removal and/or relocation at its own risk and that **TxDOT** makes no warranties or representations regarding the existence or location of utilities currently within its right of way.

The **Utility** and the **State**, by execution of this Acknowledgment, do not waive or relinquish any right that they may have under the law.

The signatories to this Acknowledgment warrant that each has the authority to enter into this Acknowledgment on behalf of the party represented.

IN WITNESS WHEREOF, the parties hereto have affixed their signatures.

UTILITY		EXECUTION RECOMMENDED:
Utility:		
	Name of Utility	District Engineer (or designee)
By:	Authorized Signature	
	Authorized Signature	THE STATE OF TEXAS
	Print or Type Name	Executed and approved for the Texas Transportation Commission for the purpose and
	Truu or Type Ivanie	effect of activating and/or carrying out the orders, established policies or work programs heretofore
Title:		approved and authorized by the Texas Transportation Commission.
Date:		By:
		Date:



DESIGN-BUILD SPECIFICATIONS

Items 10-28

Attachment 15-1

PUA for Transportation Purposes with Additional Payment of Independent Consideration



POSSESSION AND USE AGREEMENT FOR TRANSPORTATION PURPOSES WITH ADDITIONAL PAYMENT OF INDEPENDENT CONSIDERATION

STATE OF TEXAS	§	ROW CSJ:
	§	Parcel No.:
COUNTY OF	§	Project No.:

This Possession and Use Agreement For Transportation Purposes (the "Agreement") between the State of Texas, acting by and through the Texas Department of Transportation (the "State"), and (the "Grantor" whether one or more), grants to the State, its contractors, agents and all others deemed necessary by the State, an irrevocable right to possession and use of the Grantor's property for the purpose of constructing a portion of Highway No. (the "Highway Construction Project"). The property subject to this Agreement is described more fully in field notes and plat map (attached as "Exhibit A") and made a part of this Agreement by reference (the "Property").

- 1. For the consideration paid by the State which is set forth in Paragraphs 2 and 3 below, the receipt and sufficiency of which is acknowledged, the Grantor grants, bargains, sells and conveys to the State of Texas the right of entry and exclusive possession and use of the Property for the purpose of constructing a highway and appurtenances thereto and the right to remove any improvements. Authorized activities include surveying, inspection, environmental studies, archeological studies, clearing, demolition, construction of permanent improvements, relocating, replacing, and improving existing utility facilities, locating new utility facilities, and other work required to be performed in connection with the Highway Construction Project. This Possession and Use Agreement will extend to the State, its contractors and assigns, owners of any existing utilities on the Property and those which may be lawfully permitted on the Property by the State in the future, and all others deemed necessary by the State for the purpose of the Highway Construction Project. This grant will allow the construction, relocation, replacement, repair, improvement, operation and maintenance of utilities on the Property.
- 2. In full consideration for this irrevocable grant of possession and use and other Grantor covenants, warranties, and obligations under this Agreement, the State will tender to the Grantor the sum of Dollars (\$). The Grantor agrees that this sum represents adequate and full compensation for the possession and use of the Property. The State will be entitled to take possession and use of the Property upon tender of payment. The parties agree that the sum tendered represents State's approved value, which assumes no adverse environmental conditions affecting the value of the Property. The approved value is the State's determination of the just compensation owed to the Grantor for the real property interest to be acquired by the State in the Property, encumbered with the improvements thereon, if any, and damages to the remainder, if any, save and except all oil, gas and sulphur. The parties agree that the sum tendered to Grantor will be deducted from any final settlement amount, Special Commissioners' award or court judgment. In the event the amount of the final settlement or judgment for acquisition of the Property is less than the amount the State has paid for the possession and use of the Property, then the Grantor agrees that the original amount tendered represents an overpayment for the difference and, upon written notice from the State, the Grantor will promptly refund the overpayment to the State.

- 3. As additional consideration, the State will tender to the Grantor the sum of Dollars (\$), the receipt and sufficiency of which is acknowledged. The parties agree that the sum tendered under this Paragraph 3:
 - (i) is independent consideration for the possession and use of Grantor's Property and represents no part of the State's compensation to be paid for the anticipated purchase of the Property; and
 - (ii) will not be refunded to the State upon any acquisition of the Property by the State.
- 4. The effective date of this Agreement will be the date on which payment pursuant to Paragraphs 2 and 3 above was tendered to the Grantor by the State, or disbursed to the Grantor by a title company acting as escrow agent for the transaction, (the "Effective Date").
- 5. The Grantor warrants and represents that the title to the Property is free and clear of all liens and encumbrances or that proper releases will be executed for the Property prior to funds being disbursed under this Agreement. The Grantor further warrants that no other person or entity owns an interest in the fee title to the Property and further agrees to indemnify the State from all unreleased or undisclosed liens, claims or encumbrances affecting the Property.
- 6. The parties agree that the valuation date for determining the amount of just compensation for the real property interest proposed to be acquired by the State in the Property, for negotiation or eminent domain proceeding purposes, will be the Effective Date of this Agreement.
- 7. This Agreement is made with the understanding that the State will continue to proceed with acquisition of a real property interest in the Property. The Grantor reserves all rights of compensation for the title and interest in and to the Property which the Grantor holds as of the time immediately prior to the Effective Date of this Agreement. This Agreement shall in no way prejudice the Grantor's rights to receive full and just compensation as allowed by law for all of the Grantor's interests in and to the Property to be acquired by the State, encumbered with the improvements thereon, if any, and damages, if any, to the remainder of the Grantor's interest in any larger tract of which the Property is a part (the "Remainder"), if any; all as the Property exists on the Effective Date of this Agreement. The State's removal or construction of improvements on the Property shall in no way affect the fair market value of the Property in determining compensation due to the Grantor in the eminent domain proceedings. There will be no project impact upon the appraised value of the Property. This grant will not prejudice the Grantor's rights to any relocation benefits for which Grantor may be eligible.
- 8. In the event the State institutes or has instituted eminent domain proceedings, the State will not be liable to the Grantor for interest upon any award or judgment as a result of such proceedings for any period of time prior to the date of the award. Payment of any interest may be deferred by the State until entry of judgment.
- 9. The purpose of this Agreement is to allow the State to proceed with its Highway Construction Project without delay and to allow the Grantor to have the use at this time of a percentage of the estimated compensation for the State's acquisition of a real property interest in the Property. The Grantor expressly acknowledges that the proposed Highway Construction Project is for a valid public use and voluntarily waives any right the Grantor has or may have, known or unknown, to contest the jurisdiction of the court in any condemnation proceeding for acquisition of the Property related to the Highway Construction Project, based upon claims that the condemning authority has no authority to

- acquire the Property through eminent domain, has no valid public use for the Property, or that acquisition of the Property is not necessary for the public use.
- 10. The Grantor reserves all of the oil, gas and sulphur in and under the land herein conveyed but waives all right of ingress and egress to the surface for the purpose of exploring, developing, mining or drilling. The extraction of oil, gas and minerals may not affect the geological stability of the surface. Nothing in this reservation will affect the title and rights of the State to take and use all other minerals and materials thereon, and thereunder.
- 11. The undersigned Grantor agrees to pay as they become due, all ad valorem property taxes and special assessments assessed against Property, including prorated taxes for the year in which the State takes title to the Property.
- 12. Notwithstanding the acquisition of right of possession to the Property by the State in a condemnation proceeding by depositing the Special Commissioners' award into the registry of the court, less any amounts tendered to the Grantor pursuant to Paragraph 2 above, this Agreement shall continue to remain in effect until the State acquires title to the Property either by negotiation, settlement, or final court judgment.
- 13. This Agreement will also extend to and bind the heirs, devisees, executors, administrators, legal representatives, successors in interest and assigns of the parties.
- 14. It is agreed the State will record this document.
- 15. Other conditions:

To have and to hold the Agreement herein described and conveyed, together with all the rights and appurtenances belonging to the State of Texas and its assigns forever, for the purposes and subject to the limitations set forth above.

GRA	NTOR:	
Ву: _		
Printe	ed Name:	
Title:	(if GRANTOR is an entity other than an individual person)	
Ву: _		
Printe	ed Name:	
Title:	(if GRANTOR is an entity other than an individual person)	
Date:		
	Acknowledgement	
State of County	of Texas	
This in	nstrument was acknowledged before me on	
by		
	Notary Public's Signature	
	Corporate Acknowledgment	
State of County	of Texas y of	
This ir	nstrument was acknowledged before me on	by
corpor	ration, on behalf of said corporation.	
	Notary Public's Signature	

THE STATE OF TEXAS

Executed by and approved for the Texas Transportation Commission for the purpose and effect of activating and/or carrying out the orders, established policies or work programs heretofore approved and authorized by the Texas Transportation Commission.

By:		
	Right of Way Manager	
Date:		



DESIGN-BUILD SPECIFICATIONS Items 10-28

Attachment 15-2

Possession and Use Agreement for Transportation Purposes



POSSESSION AND USE AGREEMENT FOR TRANSPORTATION PURPOSES

STATE OF TEXAS	§	ROW CSJ:
	§	Parcel No.:
COUNTY OF	§	Project No.:

This Possession and Use Agreement For Transportation Purposes (the "Agreement") between the State of Texas, acting by and through the Texas Department of Transportation (the "State"), and (the "Grantor" whether one or more), grants to the State, its contractors, agents and all others deemed necessary by the State, an irrevocable right to possession and use of the Grantor's property for the purpose of constructing a portion of Highway No. (the "Highway Construction Project"). The property subject to this Agreement is described more fully in field notes and plat map (attached as "Exhibit A") and made a part of this Agreement by reference (the "Property").

- 1. For the consideration paid by the State which is set forth in Paragraph 2 below, the receipt and sufficiency of which is acknowledged, the Grantor grants, bargains, sells and conveys to the State of Texas the right of entry and exclusive possession and use of the Property for the purpose of constructing a highway and appurtenances thereto and the right to remove any improvements. Authorized activities include surveying, inspection, environmental studies, archeological studies, clearing, demolition, construction of permanent improvements, relocating, replacing, and improving existing utility facilities, locating new utility facilities, and other work required to be performed in connection with the Highway Construction Project. This Possession and Use Agreement will extend to the State, its contractors and assigns, owners of any existing utilities on the Property and those which may be lawfully permitted on the Property by the State in the future, and all others deemed necessary by the State for the purpose of the Highway Construction Project. This grant will allow the construction, relocation, replacement, repair, improvement, operation and maintenance of utilities on the Property.
- 2. In full consideration for this irrevocable grant of possession and use and other Grantor covenants, warranties, and obligations under this Agreement, the State will tender to the Grantor the sum of Dollars (\$). The Grantor agrees that this sum represents adequate and full compensation for the possession and use of the Property. The State will be entitled to take possession and use of the Property upon tender of payment. The parties agree that the sum tendered represents State's approved value, which assumes no adverse environmental conditions affecting the value of the Property. The approved value is the State's determination of the just compensation owed to the Grantor for the real property interest to be acquired by the State in the Property, encumbered with the improvements thereon, if any, and damages to the remainder, if any, save and except all oil, gas and sulphur. The parties agree that the sum tendered to Grantor will be deducted from any final settlement amount, Special Commissioners' award or court judgment. In the event the amount of the final settlement or judgment for acquisition of the Property is less than the amount the State has paid for the possession and use of the Property, then the Grantor agrees that the original amount tendered represents an overpayment for the difference and, upon written notice from the State, the Grantor will promptly refund the overpayment to the State.
- 3. The effective date of this Agreement will be the date on which payment pursuant to Paragraph 2 above

was tendered to the Grantor by the State, or disbursed to the Grantor by a title company acting as escrow agent for the transaction, (the "Effective Date").

- 4. The Grantor warrants and represents that the title to the Property is free and clear of all liens and encumbrances or that proper releases will be executed for the Property prior to funds being disbursed under this Agreement. The Grantor further warrants that no other person or entity owns an interest in the fee title to the Property and further agrees to indemnify the State from all unreleased or undisclosed liens, claims or encumbrances affecting the Property.
- 5. The parties agree that the valuation date for determining the amount of just compensation for the real property interest proposed to be acquired by the State in the Property, for negotiation or eminent domain proceeding purposes, will be the Effective Date of this Agreement.
- 6. This Agreement is made with the understanding that the State will continue to proceed with acquisition of a real property interest in the Property. The Grantor reserves all rights of compensation for the title and interest in and to the Property which the Grantor holds as of the time immediately prior to the Effective Date of this Agreement. This Agreement shall in no way prejudice the Grantor's rights to receive full and just compensation as allowed by law for all of the Grantor's interests in and to the Property to be acquired by the State, encumbered with the improvements thereon, if any, and damages, if any, to the remainder of the Grantor's interest in any larger tract of which the Property is a part (the "Remainder"), if any; all as the Property exists on the Effective Date of this Agreement. The State's removal or construction of improvements on the Property shall in no way affect the fair market value of the Property in determining compensation due to the Grantor in the eminent domain proceedings. There will be no project impact upon the appraised value of the Property. This grant will not prejudice the Grantor's rights to any relocation benefits for which Grantor may be eligible.
- 7. In the event the State institutes or has instituted eminent domain proceedings, the State will not be liable to the Grantor for interest upon any award or judgment as a result of such proceedings for any period of time prior to the date of the award. Payment of any interest may be deferred by the State until entry of judgment.
- 8. The purpose of this Agreement is to allow the State to proceed with its Highway Construction Project without delay and to allow the Grantor to have the use at this time of a percentage of the estimated compensation for the State's acquisition of a real property interest in the Property. The Grantor expressly acknowledges that the proposed Highway Construction Project is for a valid public use and voluntarily waives any right the Grantor has or may have, known or unknown, to contest the jurisdiction of the court in any condemnation proceeding for acquisition of the Property related to the Highway Construction Project, based upon claims that the condemning authority has no authority to acquire the Property through eminent domain, has no valid public use for the Property, or that acquisition of the Property is not necessary for the public use.
- 9. The Grantor reserves all of the oil, gas and sulphur in and under the land herein conveyed but waives all right of ingress and egress to the surface for the purpose of exploring, developing, mining or drilling. The extraction of oil, gas and minerals may not affect the geological stability of the surface. Nothing in this reservation will affect the title and rights of the State to take and use all other minerals and materials thereon, and thereunder.

Form ROW-N-PUA (12/12) Replaces Form ROW-N-7 Page 3 of 4

- 10. The undersigned Grantor agrees to pay as they become due, all ad valorem property taxes and special assessments assessed against Property, including prorated taxes for the year in which the State takes title to the Property.
- 11. Notwithstanding the acquisition of right of possession to the Property by the State in a condemnation proceeding by depositing the Special Commissioners' award into the registry of the court, less any amounts tendered to the Grantor pursuant to Paragraph 2 above, this Agreement shall continue to remain in effect until the State acquires title to the Property either by negotiation, settlement, or final court judgment.
- 12. This Agreement will also extend to and bind the heirs, devisees, executors, administrators, legal representatives, successors in interest and assigns of the parties.
- 13. It is agreed the State will record this document.
- 14. Other conditions:

GRANTOR:

To have and to hold the Agreement herein described and conveyed, together with all the rights and appurtenances belonging to the State of Texas and its assigns forever, for the purposes and subject to the limitations set forth above.

y:	
rinted Name:	
itle: (if GRANTOR is an entity other than an individual perso	n)
Pate:	
y:	
rinted Name:	
itle: (if GRANTOR is an entity other than an individual perso	n)
nota	

THE STATE OF TEXAS

Executed by and approved for the Texas Transportation Commission for the purpose and effect of activating and/or carrying out the orders, established policies or work programs heretofore approved and authorized by the Texas Transportation Commission.

	By:		
	F .	Right of Way Manager	
	Date:		
Acl	knowledgement		
State of Texas County of	.		
This instrument was acknowledged before me on _			
by			
	No	tary Public's Signature	
Corpora	ite Acknowledgm	nent	
State of Texas County of	S		
This instrument was acknowledged before me on _			by
of		, a	
corporation, on behalf of said corporation.			
	No	tary Public's Signature	

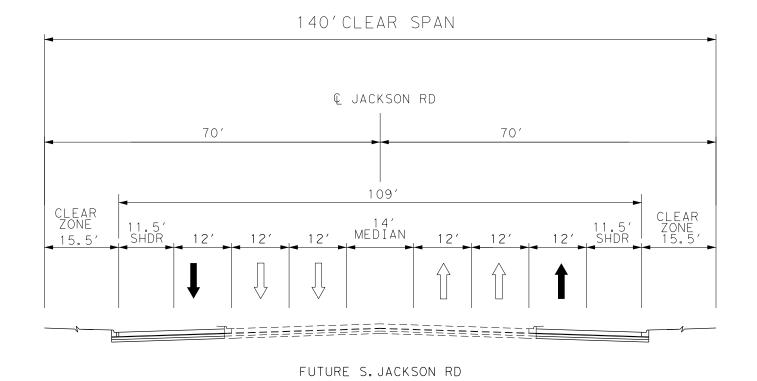


DESIGN-BUILD SPECIFICATIONS

Items 10-28

Attachment 19-1

Proposed Cross Street Typical Section



LEGEND

- --- EXISTING CONSTRUCTION
- ---- PLANNED (FUTURE)
 CONSTRUCTION

NOTE:

TYPICAL SECTIONS PROVIDE FUTURE CROSS STREET REQUIREMENT DETAILS NEEDED TO DEVELOP S. JACKSON RD. OVERPASS STRUCTURES.

I-2/I-69C INTERCHANGE
DB SPECIFICATION
ATTACHMENT 19-1:

PROPOSED CROSS STREET TYPICAL SECTIONS

SHEET 1 OF 1



NOT TO SCALE PRELIMINARY SUBJECT TO CHANGE



DESIGN-BUILD SPECIFICATIONS

Items 10-28

Attachment 26-1

TxDMV Motor Carrier Division Permit Restriction Application



Motor Carrier Division Permit Restriction Application

Rev. 7/2012

District Number:		District Name:		
Ne	ew Restriction	Amend Restric	tion	Cancel Restriction
Highway:		Coun	ty:	_
From junction: To junction:				
Direction(s) affected:	Northbound	Southbound I	Eastbound	Westbound
Turns affected:				
Width:	Height:	nensions in feet and inche		railer Length:
Weight:	Overweight ON	II V !- Oleans		Tailer Lerigiti.
Charle Later		o the construction crew ar	nd/or the traveling	l through the restricted area withoug public.
Construction: Ma	intenance:	Sealcoat: Safety:	(physical limits)	Other:
Comments:				
			Date	:
Approved by:				
Approved by: Date restriction lifted:		Approved by		

We cannot correctly restrict your roadway unless this form is filled out completely.



DESIGN-BUILD SPECIFICATIONS

Items 10-28

Attachment 27-1

Performance and Measurement Baseline Table

ATTACHMENT 27-1 - BASELINE PERFORMANCE AND MEASUREMENT TABLE DURING CONSTRUCTION

ELEMENT CATEGORY	REF	ELEMENT	PERFORMANCE OBJECTIVE DE	DEFE	DEFECT REMEDY PERIOD		INSPECTION AND MEASUREMENT METHOD	REF	MEASUREMENT RECORD	TARGET
				Cat 1	Cat 1	Cat 2				
				Hazard Mitigation	Permanent Remedy	Permanent Repair				
PAVEMENT			·	•		•				
							consistent with TxDOT's Pavement M	lanagemen	conducted using procedures, techniques, and measuring equipment t Information System Rater's Manual. Unless otherwise stated, late to 0.1-mile sections as described in the Pavement Management	
	1.1	Ruts	All roadways are free from surface depressions exceeding measurement record thresholds.	24 hours	28 days	28 days	Physical measurement	1.1.1	No depth of rut at any location greater than the reference condition (on a location-specific basis) in the BECR.	100%
	1.2	Ride quality	All roadways have a smooth surface course (including bridge decks, covers, gratings, frames and boxes).	24 hours	28 days	28 days	10-ft straightedge used to measure discontinuities.	1.2.1	No individual discontinuities greater than the reference condition (on a location-specific basis) in the BECR.	100%
	1.3	Cracking	All roadways are free from cracking exceeding measurement record thresholds.	24 hours	28 days	28 days	Physical measurement	1.3.1	No unsealed longitudinal cracking and/or transverse cracking in any Performance Section with a width greater than the reference condition (on a location-specific basis) in the BECR.	100%
	1.4	Raveling	All roadways are free from raveling exceeding measurement record thresholds.	Not used	Not used	Not used	Not used	1.4.1	Not used	Not used
	1.5	Flushing / bleeding	All roadways are free from flushing exceeding measurement record thresholds.	Not used	Not used	Not used	Not used	1.5.1	Not used	Not used
	1.6	Failures	All roadways are free from failures.	24 hours	28 days	N/A	Physical measurement	1.6.1	No failures exceeding the failure criteria set forth in the TxDOT PMIS Rater's Manual including potholes, base failures, punchouts and jointed concrete pavement failures.	100%
	1.7	Edge drop-offs	All roadways are free from edge drop-offs exceeding measurement record thresholds.	24 hours	28 days	28 days	Physical measurement	1.7.1	No edge drop-off greater than the reference condition (on a location-specific basis) in the BECR.	100%
	1.8	Wet weather crash performance	All roadways have adequate wet weather crash performance.	Not used	Not used	Not used	Not used	1.8.1	Not used	Not used
			Road users warned of potential skidding hazards.	24 hours	7 days	N/A	Records potential skidding hazards where remedial action is identified	1.8.2	Road Users warned of potential skidding hazard where remedial action is identified.	100%
	1.9	Joints in concrete	All joints exceeding measurement record thresholds in concrete paving are sealed.	24 hours	28 days	28 days	Physical measurement	1.9.1	No unsealed joints with width greater than the reference condition (on a location-specific basis) in the BECR.	100%
			No longitudinal joint separation and discontinuity exceeding measurement record thresholds.				Physical measurement	1.9.2	No joint width or individual discontinuity / faulting between two sides of any joint greater than the reference condition (on a location-specific basis) in the BECR.	100%

ELEMENT CATEGORY	REF	ELEMENT	PERFORMANCE OBJECTIVE	DEFEC	T REMEDY I	PERIOD	INSPECTION AND MEASUREMENT METHOD	REF	MEASUREMENT RECORD	TARGET
				Cat 1	Cat 1	Cat 2				
				Hazard Mitigation	Permanent Remedy	Permanent Repair				
2) DRAINAGE	-				1			-1		
	2.1	Pipes, ditches, channels, catch basins, inlets, manholes and outfalls	Each element of the drainage system is maintained in its proper function by cleaning, clearing and/or emptying as appropriate including any vegetation, debris and silt from the point at which water drains from the travel way to the outfall or drainage way.	24 hours	28 days	28 days	Visual inspection	2.1.1	Performance objective met.	100%
	2.2	Drainage treatment devices	Drainage treatment and balancing systems, flow and spillage control devices function correctly, are free of silt and debris and their location and means of operation is recorded adequately to permit their correct operation in Emergency.	24 hours	28 days	28 days	Visual inspection	2.2.1	Performance objective met.	100%
	2.3	Travel way	The travel way is free from water to the extent that such water would represent a hazard because of its position or depth.	24 hours	28 days	6 months	Visual inspection	2.3.1	Performance objective met.	100%
	2.4	Discharge systems	Surface water discharge systems perform their proper function and discharge to groundwater and waterways complies with the relevant legislation and permits.	24 hours	28 days	3 months	Visual inspection	2.4.1	Performance objective met.	100%
	2.5	Protected species	Named species and habitats are protected.	24 hours	28 days	6 months	Visual inspection	2.5.1	Performance objective met.	100%
	2.6	Erosion	Address erosion greater than 12" deep along ditches, swales, ponds, and channels.	24 hours	28 days	28 days	Visual inspection	2.6.1	The general condition is at least equal to the reference condition (on a location-specific basis) in the BECR.	100%
	2.7	Channels and ditches – Permanent Erosion Control Measures	Where permanent erosion control measures such as rock or concrete riprap are utilized: free of undermined or damaged erosion control measures.	24 hours	28 days	28 days	Visual inspection	2.7.1	The general condition is at least equal to the reference condition (on a location-specific basis) in the BECR.	100%

ELEMENT CATEGORY	REF	ELEMENT	PERFORMANCE OBJECTIVE	DEFE	CT REMEDY	PERIOD	INSPECTION AND MEASUREMENT METHOD	REF	MEASUREMENT RECORD	TARGET		
				Cat 1			t 1 Cat 1	Cat 2				
		Hazard	Permanent Remedy	Permanent Repair								
STRUCTURES												
	3.1	Structure components (Structures having an opening measured along the center of the roadway of more than 20 feet between faces of abutments or spring lines of arches or extreme ends of the openings for multiple box culverts or multiple pipes that are 60 inches or more in diameter and that have a clear distance between openings of less than half of the smallest pipe diameter)	blocked drainage holes in structural components defects in joint sealants defects in pedestrian protection measure scour damage corrosion of rebar paint system failures impact damage	24 hours	28 days	6 months	(a) The National Bridge Inspection Standards (NBIS) of the Code of Federal Regulations, 23 Highways – Part 650 (b) The TxDOT Bridge Inspection Manual (c) The Federal Highway Administration's Bridge Inspector's Reference Manual (d) Visual Inspection	3.1.1	The general condition is at least equal to the reference condition (on a location-specific basis) in the BECR and records maintained as required in the TxDOT Bridge Inspection Manual.	100%		
	3.2	Non-bridge class culverts	concrete spalling y) Bearings and bearing seats are: properly aligned horizontally and vertically clean and in full contact with each other (vi) Sliding and roller surfaces are clean and greased to ensure satisfactory performance. Additional advice contained in bearing manufacturers' instructions in the structure maintenance manual is followed. (vii) Special finishes are clean and perform to the appropriate standards. (viii) All non-structural items such as hoists and electrical fixings, operate correctly, are clean and lubricated as appropriate, in accordance with the manufacturer's recommendations and certification of lifting devices is maintained. Non-bridge class culverts are free of: vegetation, debris and silt defects in sealant at movement	24 hours	28 days	28 days	Visual inspection	3.1.2	The condition rating is at least equal to the reference condition rating (on a location-specific basis) in the BECR. The general condition is at least equal to the reference condition (on a location-specific basis) in the BECR.	100%		
	3.3	Load ratings	joints scour damage corrosion of rebar impact damage All structures maintain the design load capacity and no load restrictions for Texas legal loads (including legally permitted	Not used	Not used	Not used	Not used	3.3.1	Not used	Not use		
	3.4	Gantries and high-masts	vehicles) Sign signal gantries, high-masts are structurally sound and free of: loose nuts and bolts defects in surface protection systems	24 hours	28 days	6 months	Visual inspection	3.4.1	The general condition is at least equal to the reference condition (on a location-specific basis) in the BECR.	100%		

ELEMENT CATEGORY	REF	ELEMENT	PERFORMANCE OBJECTIVE	DEFEC	T REMEDY I	PERIOD	INSPECTION AND MEASUREMENT METHOD	REF	MEASUREMENT RECORD	TARGE
				Cat 1	Cat 1	Cat 2				
				Hazard Mitigation	Permanent Remedy	Permanent Repair				
	3.5	Access points	All hatches and points of access have fully operational and lockable entryways.	24 hours	28 days	6 months	Visual Inspection	3.5.1	The general condition is at least equal to the reference condition (on a location-specific basis) in the BECR.	100%
	3.6	Retaining walls	Retaining walls are free of: undesirable vegetation defects in sealed joints defects in pedestrian protection scour damage corrosion of rebar paint system failure concrete spalling impact damage blocked weep holes Parapets are free of: loose nuts and bolts blockage of drain holes undesirable vegetation impact damage concrete spalling	24 hours	28 days	28 days	Visual inspection	3.6.1	The general condition is at least equal to the reference condition (on a location-specific basis) in the BECR.	100%
DAVEMENT MA	DKINGS (D IECT MADKEDS DADD	concrete spalling IER MARKERS AND DELINEATORS							
PAVEWENT WA	4.1	Pavement markings	Pavement markings are:	24 hours	28 days	28 days	a) Markings - General			
			clean and visible during the day and at night whole and complete and of the correct color, type, width and length placed to meet the TMUTCD and TxDOT's Pavement Marking Standard Sheets				Visual inspection (to include a record of visibility of markings under low beam headlights.)	4.1.1	Marking visibility condition meets or exceeds the reference condition (on a location-specific basis) in the BECR.	100%
			Statical di Gileets				Physical measurement	4.1.2	Length of pavement marking where the loss of pavement marking material is at least equal to the reference condition (on a location-specific basis) in the BECR.	100%
							b) Profile Markings			
							Visual inspection	4.1.3	The general condition is at least equal to the reference condition (on a location-specific basis) in the BECR.	100%
	4.2	Raised reflective markers	Raised reflective pavement markers are: • clean and clearly visible • of the correct color and type • reflective or retroreflective in accordance with TxDOT standards • correctly located, aligned and at the correct level • are firmly fixed • are in a condition that will ensure that they remain at the correct level.	24 hours	28 days	6 months	Visual inspection	4.2.1	Raised reflective markers is at least equal to the reference condition for ineffectiveness in any 10 consecutive markers (on a location-specific basis) in the BECR. (Ineffective includes missing, damaged, settled or sunk).	100%
	4.3	Delineators & markers	Object markers, mail box markers and delineators are: • clean and visible • of the correct color and type • legible and reflective • straight and vertical	24 hours	28 days	28 days	Visual inspection	4.3.1	The general condition is at least equal to the reference condition (on a location-specific basis) in the BECR.	100%

ELEMENT CATEGORY	REF	ELEMENT	PERFORMANCE OBJECTIVE	DEFEC	CT REMEDY I	PERIOD	INSPECTION AND MEASUREMENT METHOD	REF	MEASUREMENT RECORD	TARGET
				Cat 1	Cat 1	Cat 2				
				Hazard Mitigation	Permanent Remedy	Permanent Repair				
) CURBS, GUARI	DRAILS, S	AFETY BARRIERS AND IN	IPACT ATTENUATORS				!		•	Į.
	5.1	Curbs	Curbs are free of cracks, chips and separation and are in proper grade and alignment.	24 hours	28 days	28 days	Visual inspection	5.1.1	The general condition is at least equal to the reference condition (on a location-specific basis) in the BECR.	100%
	5.2	Guardrails and safety barriers	All guardrails, safety barriers, and concrete barriers are maintained free of defects. They are appropriately placed and correctly installed at the correct height and distance from roadway or obstacles.	24 hours	28 days	28 days	Visual inspection	5.2.1	The general condition is at least equal to the reference condition (on a location-specific basis) in the BECR.	100%
	5.3	Impact attenuators	All impact attenuators are appropriately placed, correctly installed, and free of damage.	24 hours	28 days	6 months	Visual inspection	5.3.1	The general condition is at least equal to the reference condition (on a location-specific basis) in the BECR.	100%
6) TRAFFIC SIGNS	s s		<u> </u>		ļ.				1	
	6.1	General – All signs	(i) Signs are clean, correctly located, clearly visible, legible, reflective, at the correct height and free from structural and electrical defects (ii) Identification markers are provided, correctly located, visible, clean and legible (iii) Sign mounting posts are vertical, structurally sound and rust free (iv) All break-away sign mounts are clear of silt or other debris that could impede break-away features and shall have correct stub heights (v) Obsolete and redundant signs are removed or replaced as appropriate (vi) Visibility distances meet the stated requirements (vii) Sign information is of the correct size, location, type and wording to meet its intended purpose and any statutory requirements (viii) All structures and elements of the signing system are kept clean and free from debris and have clear access provided (ix) All replacement and repair materials and equipment are in accordance with the requirements of the TMUTCD	24 hours	28 days	28 days	Visual inspection	6.1.1	The general condition is at least equal to the reference condition (on a location-specific basis) in the BECR.	100%
	6.2	Warning and regulatory signs	Requirements as 6.1, plus: Warning and regulatory signs are clean, legible and undamaged.	2 hours	24 hours	N/A	Visual inspection	6.2.1	The general condition is at least equal to the reference condition (on a location-specific basis) in the BECR.	100%

ELEMENT CATEGORY	REF	ELEMENT	PERFORMANCE OBJECTIVE	DEFEC	T REMEDY F	PERIOD	INSPECTION AND MEASUREMENT METHOD	REF	MEASUREMENT RECORD	TARGET
				Cat 1	Cat 1	Cat 2				
				Hazard Mitigation	Permanent Remedy	Permanent Repair				
7) TRAFFIC SIGNA			<u>, </u>							
	7.1	General	(i) Traffic signals and their associated equipment shall be: • clean and visible • correctly aligned and operational • free from damage caused by accident or vandalism • bulbs are not burned out (ii) Signal timing and operation is correct (iv) Comply with National Electric Code regulations. (iii) Traffic signals are structurally sound. (v) Signals have identification markers and the telephone number for reporting faults are correctly located, clearly visible, clean and legible. (vi) Contingency plans are in place to rectify Category 1 Defects not immediately repairable to assure alternative traffic control is provided during a period of failure.	2 hours	24 hours	28 days	Visual inspection	7.1.1	The general condition is at least equal to the reference condition (on a location-specific basis) in the BECR.	100%
	7.2	Pedestrian elements and	All pedestrian elements and vehicle detectors are correctly	24 hours	28 days	28 days	Visual inspection	7.2.1	The general condition is at least equal to the reference condition (on	100%
		vehicle detectors	positioned and fully functional.						a location-specific basis) in the BECR.	
8) LIGHTING	8.1	Roadway lighting – General	i) All lighting is free from defects and provides acceptable	24 hours	28 days	28 days	Night time inspection or automated	8.1.1	The general condition is at least equal to the reference condition (on	100%
	0.1	Noauway ngriung – General	ii) Lanterns are clean, clearly visible and correctly positioned iii) Lighting units are free from accidental damage or vandalism iv) Columns are upright, correctly founded, visually acceptable and structurally sound	24 110015	20 days	20 uays	logs	0.1.1	a location-specific basis) in the BECR.	100 %
	8.2	Sign lighting	Sign lighting is fully operational.	24 hours	28 days	28 days	Night time inspection or automated logs	8.2.1	The general condition is at least equal to the reference condition (on a location-specific basis) in the BECR.	100%
	8.3	Aesthetic lighting	Aesthetic lighting is fully operational.	24 hours	28 days	28 days	Night time inspection or automated logs	8.3.1	The general condition is at least equal to the reference condition (on a location-specific basis) in the BECR.	100%
	8.4	Electrical supply	Electricity supply, feeder pillars, cabinets, switches and fittings are electrically, mechanically and structurally sound and functioning.	24 hours	7 days	28 days	Testing to meet National Electric Code regulations, visual inspection	8.4.1	The general condition is at least equal to the reference condition (on a location-specific basis) in the BECR.	100%
	8.5	Access panels	All access panels in place and secure at all times.	24 hours	7 days	28 days	Visual Inspection	8.5.1	The general condition is at least equal to the reference condition (on a location-specific basis) in the BECR.	100%
	8.6	High-mast lighting	(i) All high-mast luminaries functioning on each pole (ii) All obstruction lights are present and working (if required) (iii) Compartment door is secure with all bolts in place (iv) All winch and safety equipment are correctly functioning and maintained without rusting or corrosion (for structural requirements refer to Element Category 3)	24 hours	7 days	28 days	Night time inspections or automated logs	8.6.1	The general condition is at least equal to the reference condition (on a location-specific basis) in the BECR.	100%

ELEMENT CATEGORY	REF	ELEMENT	PERFORMANCE OBJECTIVE	DEFEC	T REMEDY F	PERIOD	INSPECTION AND MEASUREMENT METHOD	REF	MEASUREMENT RECORD	TARGET
				Cat 1	Cat 1	Cat 2				
				Hazard Mitigation	Permanent Remedy	Permanent Repair				
9) FENCES, WALL	S AND SO	OUND ABATEMENT	-						1	
	9.1	General	Integrity and structural condition of fences, walls and/or sound abatement elements are maintained and are free of: • blocked weep holes • undesirable vegetation • defects in joint sealants • defects in pedestrian protection • scour damage • corrosion of rebar • paint system failure • concrete spalling • impact damage	24 hours	28 days	6 months	Visual inspection and structural assessment if visual inspection warrants	9.1.1	The general condition is at least equal to the reference condition (on a location-specific basis) in the BECR.	100%
10) ROADSIDE MA	NAGEME	NT (comply with specified	minimum condition)			l		1		1
	10.1	Vegetated areas – Except landscaped areas – General	Vegetation is maintained so that: (i) Height of grass and weeds is kept within the limits described for rural or urban areas. Mowing begins before vegetation reaches the maximum height. (ii) Spot mowing at intersections, ramps or other areas maintains visibility of appurtenances and sight distance. (iii) Grass or vegetation does not encroach into or on paved shoulders, mainlanes, sidewalks, islands, riprap, traffic barrier or curbs. (iv) A herbicide program is undertaken in accordance with the TxDOT Roadside Vegetation Manual and the TxDOT Herbicide Operations Manual to control noxious weeds and to eliminate grass in pavement or concrete. (v) A full width mowing cycle is completed after the first frost (vi) Wildflowers are preserved utilizing the guidelines in the mowing specifications and TxDOT Roadside Vegetation Management Manual	24 hours	7 days	28 days	Physical measurement	10.1.1	Urban Areas - Individual measurement areas have 95% of height of grass and weeds between 5" and 18". Rural areas - Individual measurement areas have 95% of height of grass and weeds between 5" and 30".	100%
							Visual inspection	10.1.2	Other performance objectives met.	100%
	10.2	Landscaped areas	(i) All landscaped areas are maintained to their originally constructed condition. Landscaped areas are as designated in the Plans. (ii) Mowing, litter pickup, irrigation system maintenance and operation, plant maintenance, pruning, insect, disease and pest control, fertilization, mulching, bed maintenance, watering is undertaken as per Maintenance Management Plan.	24 hours	7 days	28 days	Visual inspection	10.2.1	Performance objective met.	100%
			(iii) The height of grass and weeds is kept between 2" and 8". Mowing begins before vegetation reaches 8". (iv) Damaged or dead vegetation is replaced							

ELEMENT CATEGORY	REF	ELEMENT	PERFORMANCE OBJECTIVE	DEFEC	T REMEDY F	PERIOD	INSPECTION AND MEASUREMENT METHOD	REF	MEASUREMENT RECORD	TARGET
				Cat 1	Cat 1	Cat 2				
				Hazard Mitigation	Permanent Remedy	Permanent Repair				
	10.4	Trees, brush and ornamentals	(i) Trees, brush and ornamentals on the right of way, except in established no mow areas, are trimmed in accordance with TxDOT standards. (ii) Trees, brush and ornamentals are trimmed to insure they do not interfere with vehicles or sight distance, or inhibit the visibility of signs. (iii) Dead trees, brush, ornamentals and branches are removed. Potentially dangerous trees or limbs are removed. (iv) All undesirable trees and vegetation are removed. Diseased trees or limbs are treated or removed by licensed contractors.	24 hours	7 days	28 days	Visual inspection	10.4.1	Performance objective met.	100%
	10.5	Wetlands	Wetlands are managed in accordance with the permit requirements	24 hours	7 days	28 days	Visual inspection and records of compliance	10.5.1	The general condition is at least equal to the reference condition (on a location-specific basis) in the BECR.	100%
	10.6	Sidewalks and pedestrian curb ramps	Compliance with TxDOT Design Standards and Americans with Disabilities Act (ADA) requirements and maintain at a standard to be free of defects as follows: (i) unsealed cracks or joints (ii) broken sections (iii) vertical displacement or misalignment	24 hours	7 days	28 days	Visual inspection	10.6.1	The general condition is at least equal to the reference condition (on a location-specific basis) in the BECR.	100%
,		IIC AREAS (NOT USED)				l				
12) EARTHWORKS		Slope failure	All structural or natural failures of the embankment and cut	24 hours	28 days	6 months	Visual inspection	12.1.1	The general condition is at least equal to the reference condition (on	100%
	12.2	Slopes - General	slopes of the Project are repaired. Slopes are maintained in general conformance to the original graded cross-sections, the replacement of landscaping materials, reseeding and re-vegetation for erosion control purposes and removal and disposal of all eroded materials from the roadway and shoulders.	24 hours	28 days	6 months	Visual inspection	12.2.1	a location-specific basis) in the BECR. The general condition is at least equal to the reference condition (on a location-specific basis) in the BECR.	100%
	12.3	Slopes – Erosion	Slopes are maintained to prevent erosion leading to further deterioration.	24 hours	28 days	3 months	Visual inspection	12.3.1	The general condition is at least equal to the reference condition (on a location-specific basis) in the BECR.	100%
	12.4	Slopes - Permanent Erosion Control Measures	Where permanent erosion control measures such as rock or concrete riprap are utilized: no undermined or damaged erosion control measures and keep concrete slope protection joints sealed and free from vegetation.	24 hours	28 days	3 months	Visual inspection	12.4.1	The general condition is at least equal to the reference condition (on a location-specific basis) in the BECR.	100%

ELEMENT CATEGORY	REF	ELEMENT	PERFORMANCE OBJECTIVE	DEFEC	T REMEDY F	PERIOD	INSPECTION AND MEASUREMENT METHOD	REF	MEASUREMENT RECORD	TARGET
				Cat 1	Cat 1	Cat 2				
				Hazard Mitigation	Permanent Remedy	Permanent Repair				
13) ITS EQUIPMEN										
	13.1	ITS Equipment - Maintenance	All ITS equipment is fully functional and housing is functioning and free of defects. i) All equipment and cabinet identification numbers are visible, sites are well drained and access is clear. ii) Steps, handrails and accesses are kept in a good condition. iii) Access to all communication hubs, ground boxes, cabinets and sites is clear. iv) All drainage is operational and all external fixtures and fittings are in a satisfactory condition. v) All communications cable markers, cable joint markers and duct markers are visible and missing markers are replaced. vi) Backup power supply system is available at all times.	24 hours	14 days	28 days	Visual inspection and records of existing malfunctions	13.1.1	ITS equipment is fully functional and the general condition is at least equal to the reference condition in the BECR.	100%
		Dynamic Message Sign Equipment	Dynamic Message Signs are free from faults such as: i) Any signal displaying a message which is deemed to be a safety hazard. ii) Failure of system to clear sign settings when appropriate. iii) 2 or more contiguous sign failures that prevent control office setting strategic diversions. iv) Signs displaying an incorrect message.	2 hours	24 hours	14 days	Visual inspection and records of existing malfunctions		Dynamic message sign is fully functional and the general condition is at least equal to the reference condition in the BECR.	100%
	13.3	CCTV Equipment	CCTV Systems are free from serious faults that significantly limit the availability of the operators to monitor the area network, such as: i) Failure of CCTV Systems to provide control offices with access and control of CCTV images. ii) Failure of a CCTV camera or its video transmission system. iii) Failure of a Pan / Tilt unit or its control system. iv) Moisture ingress onto CCTV camera lens. v) Faults that result in significant degradation of CCTV images.	2 hours	24 hours	14 days	Visual inspection and records of existing malfunctions	13.3.1	CCTV system is fully functional and the general condition is at least equal to the reference condition in the BECR.	100%
	13.4	Vehicle Detection Equipment	All equipment free of defects and operational problems such as: i) Inoperable loops ii) Malfunctioning camera controllers	2 hours	24 hours	28 days	Visual inspection and records of existing malfunctions	<u>13.4.1</u>	Vehicle detection equipment is fully functional and the general condition is at least equal to the reference condition in the BECR.	<u>100%</u>

ELEMENT CATEGORY	REF	ELEMENT	PERFORMANCE OBJECTIVE	DEFECT REMEDY PERIOD		PERIOD	INSPECTION AND MEASUREMENT METHOD	REF	MEASUREMENT RECORD	TARGET
				Cat 1	Cat 1	Cat 2				
				Hazard Mitigation	Permanent Remedy	Permanent Repair				
14) TOLLING FACI	TLITIES A	ND BUILDINGS (NOT USE	0)							
15) AMENITY										
	15.1		Graffiti is removed in a manner and using materials that restore the surface to a like appearance similar to adjoining surfaces (i) Category 1 Defect – Obscene, apparent gang-related, or highly visible graffiti (ii) Category 2 Defect – Graffiti other than Category 1 Defect	1 hour	4 hours	3 days	Visual inspection	15.1.1	Graffiti is not present	100%
	15.2	Animals	All dead or injured animals are removed	2 hours	N/A	N/A	Visual inspection	15.2.1	Dead or injured animals are not present.	100%
	15.3	Abandoned vehicles and equipment	All abandoned vehicles and equipment are removed	1 hour	3 days	N/A	Visual inspection	15.3.1	Abandoned vehicles or equipment are not present.	100%

ELEMENT CATEGORY	REF	ELEMENT	PERFORMANCE OBJECTIVE	DEFEC	T REMEDY F	PERIOD	INSPECTION AND MEASUREMENT METHOD	REF	MEASUREMENT RECORD	TARGET
				Cat 1	Cat 1	Cat 2				
				Hazard Mitigation	Permanent Remedy	Permanent Repair				
16) SNOW AND IC	E CONTR	OL .	•				•			
	16.1	Travel Lanes	Pretreat travel way with brine solution prior to potential snow and ice event	12 hours	N/A	N/A	Visual inpsection	16.1.1	Pretreat travel way with brine solution a minimum 12 hours but no more than 24 hours prior to potential snow and ice event.	100%
			Maintain travel way free from snow and ice	2 hours	N/A	N/A	Records of all snow and ice controls	16.1.2	Response times are met for all snow and ice controls: (i) Maximum 1 hr response time to complete manning and loading of spreading vehicles (ii) Maximum 2 hrs from departure from loading point to complete treatment and return to loading point (iii) Maximum 1 hr response time for snow and ice clearance vehicles to depart from base	100%
17) INCIDENT RES	SPONSE	'	•	!						
	17.1	General	(i) Monitor the Project and respond to Incidents in accordance with the Maintenance Management Plan (MMP). (ii) Monitor the Project and respond to Incidents involving Hazardous Materials in accordance with the Maintenance Management Plan. (iii) Evaluate structural damage to structures and liaise with emergency services to ensure safe working environment while clearing the Incident.	1 hour	N/A	N/A	Records of all incident and emergency responses	17.1.1	Response times are met for 98% of Incidents measured on a 1 year rolling basis and no complaints from Emergency Services.	100%
	17.2	Temporary and permanent remedy	(i) Propose and implement temporary measures or permanent remedies to Defects arising from the Incident. lii) Ensure the structural safety of any structures affected by the Incident.	24 hours	28 days	N/A	Review and inspection of the Incident site	17.2.1	Performance objective met.	100%
18) CUSTOMER R	RESPONSE		1	!	!					
	18.1	Response to inquiries	Timely and effective response to customer inquiries and complaints: (i) Contact the customer within 48 hours following initial customer inquiry. (ii) All work resulting from customer requests is scheduled within 48 hours of customer contact. (iii) All customer concerns/requests are resolved to TxDOT's satisfaction within 2 weeks of the initial inquiry.	48 hours	14 days	N/A	Records of all customer inquires and responses	18.1.1	Performance objective met.	100%
	18.2	Customer Contact Line	Telephone line manned during business hours and 24 hour availability of messaging system. Faults to telephone line or message system rectified.	24 hours	7 days	N/A	Availability of the customer contact line	18.2.1	No instances of line out of action or unmanned.	100%

ELEMENT CATEGORY	REF	ELEMENT	PERFORMANCE OBJECTIVE	DEFECT REMEDY PERIOD		PERIOD	INSPECTION AND MEASUREMENT METHOD	REF	MEASUREMENT RECORD	TARGET
				Cat 1	Cat 1	Cat 2				
				Hazard Mitigation	Permanent Remedy	Permanent Repair				
19) SWEEPING AN	ID CLEAN	IING					-			
	19.1	Obstructions and debris	Roadway and clear zone free from obstructions and debris including at a minimum objects, luminaire poles, and tires.	2 hours	N/A	N/A	Visual Inspection	19.1.1	No obstructions and debris on roadway and clear zone.	100%
	19.2	Sweeping	i) Keep all channels, hard shoulders, gore areas, ramps, intersections, islands and frontage roads swept clean ii) Clear and remove debris from traffic lanes, hard shoulders, verges and central reservations, footways and cycle ways iii) Remove all sweepings without stockpiling in the right of way and dispose of at approved tip.	24 hours	3 days	N/A	Visual Inspection	19.2.1	No buildup of dirt, ice, rock, debris, etc. on roadways and bridges to accumulate greater than 18" wide or 1/2" deep.	100%
	19.3	Litter	i) Keep the right of way in a neat condition, remove litter regularly. ii) Pick up large litter items before mowing operations. lii) Dispose of all litter and debris collected at an approved solid waste site.	24 hours	3 days	N/A	Visual Inspection	19.3.1	No more than 30 pieces of litter (rural) and 50 pieces of litter (urban) per roadside mile shall be visible when traveling at highway speed.	100%

NOTES FOR PERFORMANCE AND MEASUREMENT TABLE DURING CONSTRUCTION

- 1. "Cat 1 Hazard Mitigation" shall be an action taken by DB Contractor to mitigate a hazard to Users or imminent risk of damage or deterioration to property or the environment.
- 2. "Cat 1 Permanent Remedy" shall be an action taken by DB Contractor to restore the condition of an Maintenance Element following "Cat 1 Hazard Mitigation" of a Category 1 Defect: (a) to the standard required for new construction; or (b) to a condition such that the Target is achieved for each "Measurement Record".
- 3. "Cat 2 Permanent Repair" shall be an action taken by DB Contractor to restore the condition of an Maintenance Element for which a Category 2 Defect has been recorded: (a) to the standard required for new construction; or (b) to a condition such that the Target is achieved for each "Measurement Record".



DESIGN-BUILD SPECIFICATIONS

Items 10-28

Attachment 27-2

Baseline Element Condition Survey Requirements

ATTACHMENT 27-2: BASELINE INSPECTION REQUIREMENTS

ATTACHMENT 27-2 BASELINE INSPECTION REQUIREMENTS

	1 21-2 BASELINE INSPECTION			Defendance Outline C.
Provide photogra	iphic records and physical measurem	ents referenced by location to establish an agreed refer	ence condition fo	or each Performance Section as follows:
ELEMENT CATEGORY	ELEMENT	INSPECTION/MEASUREMENT METHOD	MEASURE- MENT REF*	MEASUREMENT RECORD
1) PAVEMENT	T	T		
1.1	Ruts	Physical measurement	1.1.1	Percentage of wheel path length with ruts greater than ¼" in wheel path in each performance section if exceeding, - 3% for Mainlanes, shoulders, cross-streets and ramps - 10% for frontage roads in each performance section
		Physical measurement	1.1.2	Location and depth of any individual rut that is greater than 1/2"
1.2	Ride quality	10-ft straightedge used to measure discontinuities	1.2.1	Location and depth of any individual discontinuity (e.g. bumps and depressions) that is greater than 3/4"
1.3	Cracking	Physical measurement	1.3.1	Location and width of any unsealed longitudinal cracking and/or transverse cracking with a width greater than 1/4".
1.7	Edge drop-offs	Physical measurement	1.7.1	Location and depth of any individual edge drop-offs that is greater than 2"
1.9	Joints in concrete	Physical measurement	1.9.1	Location and width of any individual unsealed joints with width greater than 1/4"
		Physical measurement	1.9.2	Location and width of any individual discontinuities/faulting that is greater than 1/4" between two sides of any joint
2) DRAINAGE	1	T	1	
2.1	Pipes, ditches, channels, catch basins, inlets, manholes and outfalls	Visual Inspection	2.1.1	General condition
2.2	Drainage treatment devices	Visual Inspection	2.2.1	General condition
2.6	Erosion	Visual inspection	2.6.1	Location and general condition of any erosion greater than 12" deep along ditches, swales, ponds, and channels
2.7	Channels and ditches - Permanent erosion control measures	Visual inspection	2.7.1	Location and general condition of any undermined or damaged erosion control measures
3) STRUCTUR	S		•	
3.1	Structures components	Visual inspection	3.1.1	General condition
		Physical measurement and records of previous inspection	3.1.2	Location of any individual deck, superstructure or substructure with condition rating less than seven (7)
3.2	Non-bridge class culverts	Visual inspection	3.2.1	General condition
3.4	Gantries and high-masts	Visual inspection	3.4.1	General condition
3.5	Access points	Visual inspection	3.5.1	General condition
3.6	Retaining walls	Visual inspection	3.6.1	General condition
		Visual inspection	3.6.2	General condition
4) PAVEMENT	MARKINGS, OBJECT MARKERS	S, BARRIER MARKERS AND DELINEATORS	1	<u></u>
4.1	Pavement markings	a) Markings - General Visual inspection (to include a record of visibility of markings under low beam headlights.)	4.1.1	Marking visibility under low-beam headlight
		Physical measurement	4.1.2	Location and length of pavement marking where there is loss of material
		b) Profile markings - visual inspection	4.1.3	General condition
4.2	Raised reflective markers	Visual inspection	4.2.1	Location and number of raised reflective markers that are ineffective in any 10 consecutive markers. (Ineffective includes missing, damaged, settled or sunk).
4.3	Delineators & Markers	Visual inspection	4.3.1	General condition

ATTACHMENT 27-2: BASELINE INSPECTION REQUIREMENTS

ELEMENT CATEGORY	ELEMENT	INSPECTION/MEASUREMENT METHOD	MEASURE- MENT REF*	MEASUREMENT RECORD
5) CURBS, GU	ARDRAILS, SAFETY BARRIERS	AND IMPACT ATTENUATORS		
5.1	Curbs	Visual inspection	5.1.1	General condition
5.2	Guardrails and safety barriers	Visual inspection	5.2.1	General condition
5.3	Impact attenuators	Visual inspection	5.3.1	General condition
6) TRAFFIC SIG	GNS			
6.1	General – All signs	Visual inspection	6.1.1	General condition
6.2	Warning and regulatory signs	Visual inspection	6.2.1	General condition
7) TRAFFIC SIG	GNALS		•	
7.1	General	Visual inspection	7.1.1	General condition
7.2	Pedestrian elements and vehicle detectors	Visual inspection	7.2.1	General condition
8) LIGHTING	!		*	
8.1	5	Visual inspection	8.1.1	General condition
	Roadway lighting - general	Visual inspection	8.1.2	General condition
8.2	Sign lighting	Visual inspection	8.2.1	General condition
8.3	Aesthetic lighting	Visual inspection	8.3.1	General condition
8.4	Electrical supply	Visual inspection	8.4.1	General condition
8.5	Access panels	Visual inspection	8.5.1	General condition
8.6	High-mast lighting	Visual inspection	8.6.1	General condition
9) FENCES, WA	ALLS AND SOUND ABATEMENT		•	
9.1	General	Visual inspection	9.2.1	General condition
10) ROADSIDE	MANAGEMENT			
10.6	Sidewalks and pedestrian curb ramps	Visual inspection	10.6.1	General condition
	AS AND PICNIC AREAS (NOT US			
,	RKS, EMBANKMENTS AND CUT		Look	l
12.1	Slope failure	Visual inspection	12.2.1	Location and severity of any slope failure
12.2	Slopes – General	Visual inspection	12.2.1	General condition
12.3	Slopes – Erosion	Visual inspection	12.3.1	Location and depth of any erosion greater than 6" deep
12.4	Slopes – Permanent Erosion Control Measures	Visual inspection	12.4.1	Location and general condition of any undermined or damaged erosion control measures
13) ITS EQUIP	MENT	<u></u>	1	<u></u>
13.1	ITS Equipment-Maintenance	Visual inspection and records of malfunction	13.1.1	General condition
13.2	Dynamic Message Sign Equipment	Visual inspection and records of malfunction	13.2.1	General condition
13.3	CCTV Equipment	Visual inspection and records of malfunction	13.3.1	General condition
13.4	Vehicle Detection Equipment	Visual inspection and records of malfunction	13.4.1	General condition
Notes	•		•	

Notes

^{*} Measurement ref to be cross-referenced with Attachment 27-1.

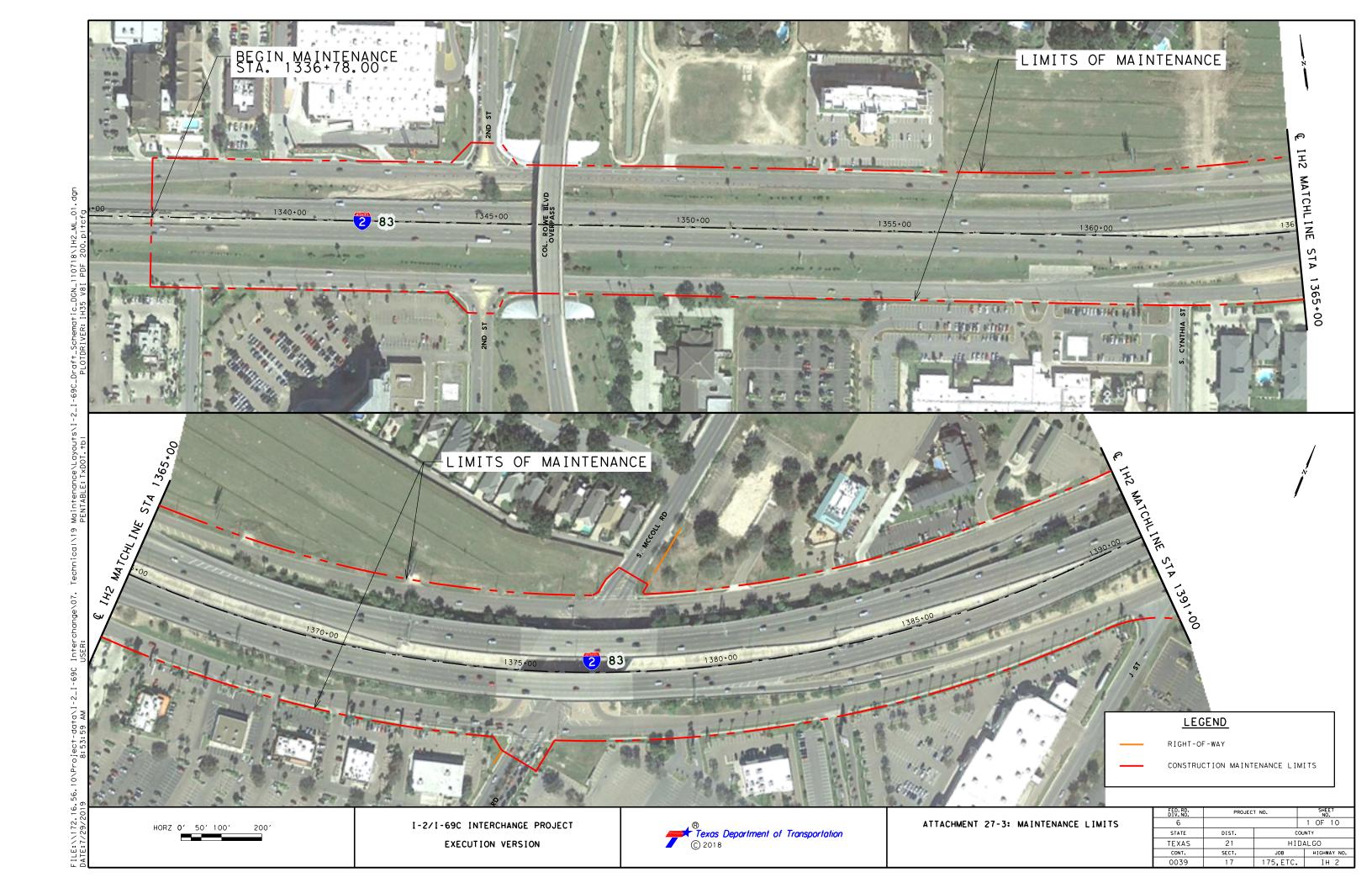


DESIGN-BUILD SPECIFICATIONS

Items 10-28

Attachment 27-3

Maintenance Limits







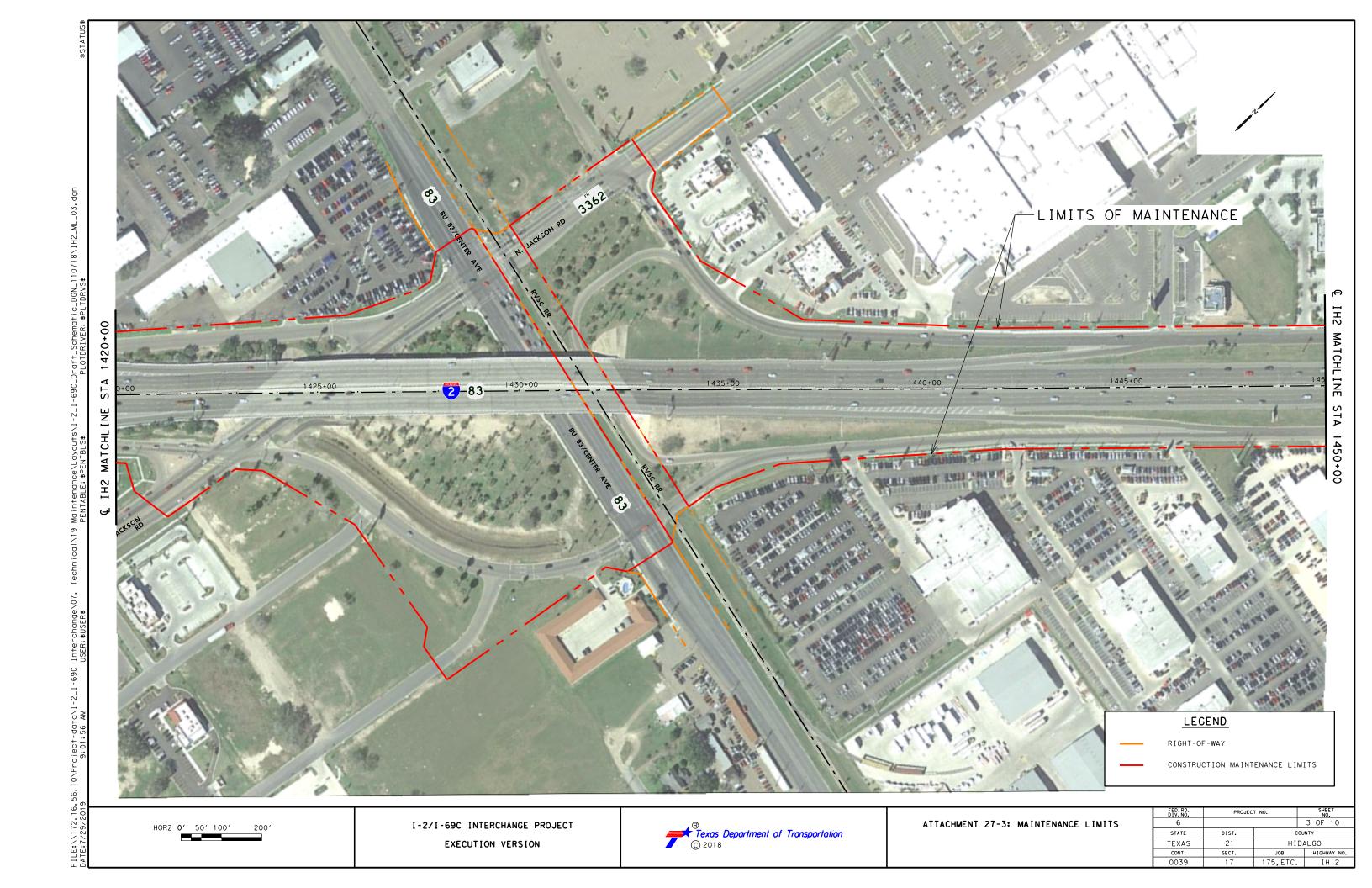


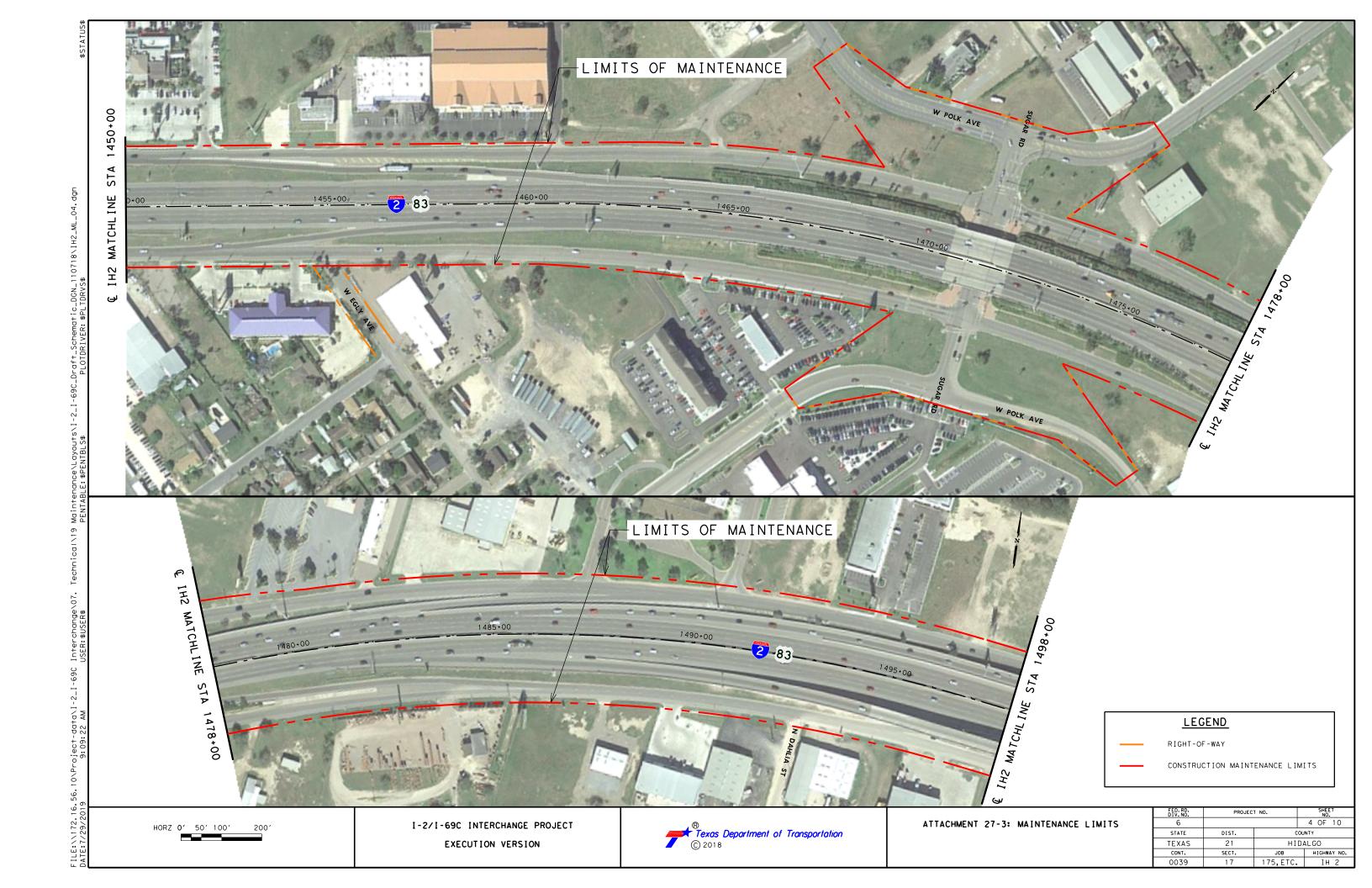
HORZ **0'** 50' 100' 200'

Texas Department of Transportation
© 2018

ATTACHMENT 27-3: MAINTENANCE LIMITS

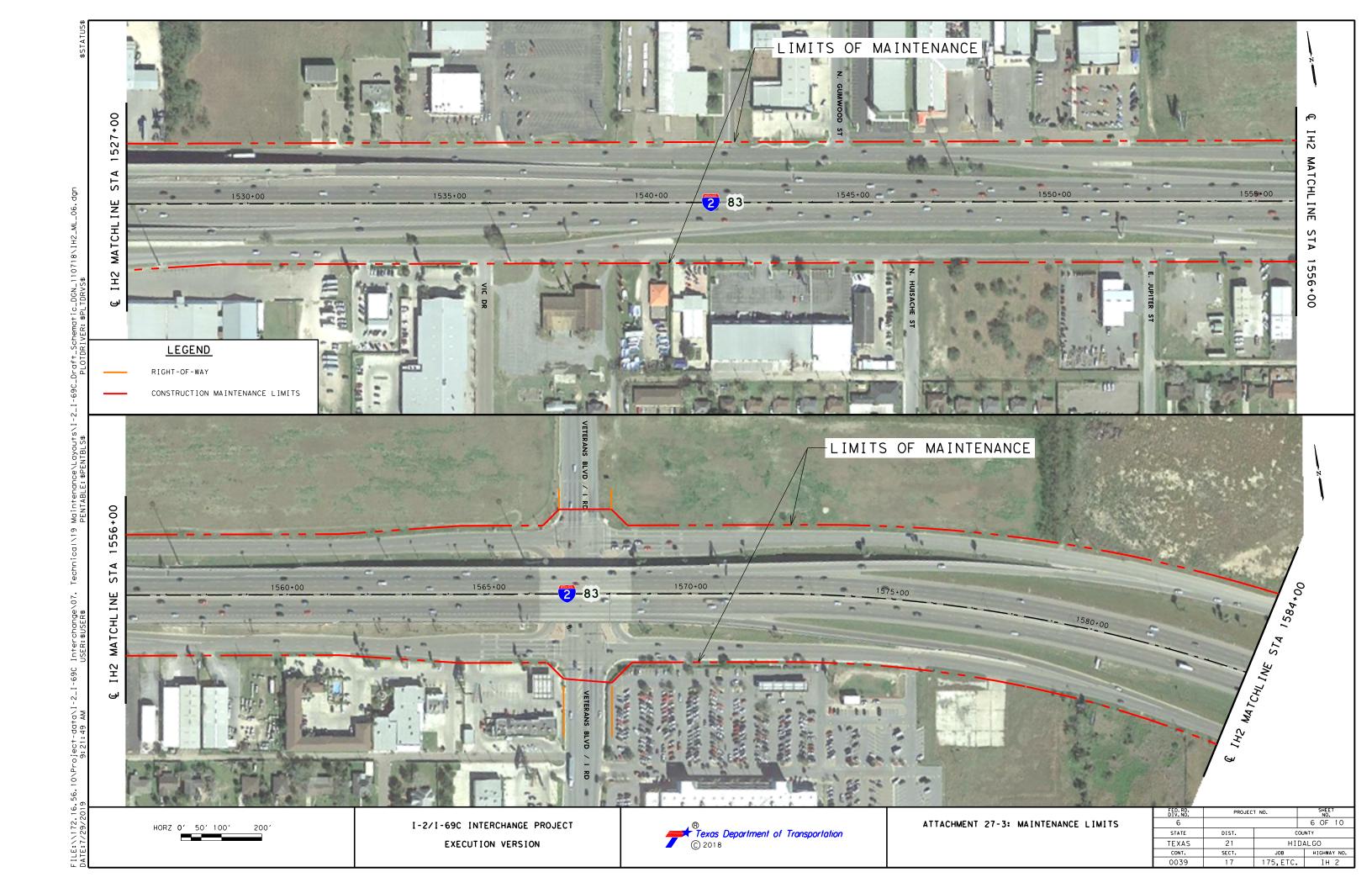
DIV. NO.	PROJEC	i NO.	NO.
6			2 OF 10
STATE	DIST.	cc	UNTY
TEXAS	21	HIC	ALGO
CONT.	SECT.	JOB	HIGHWAY NO.
0039	17	175,ETC.	IH 2

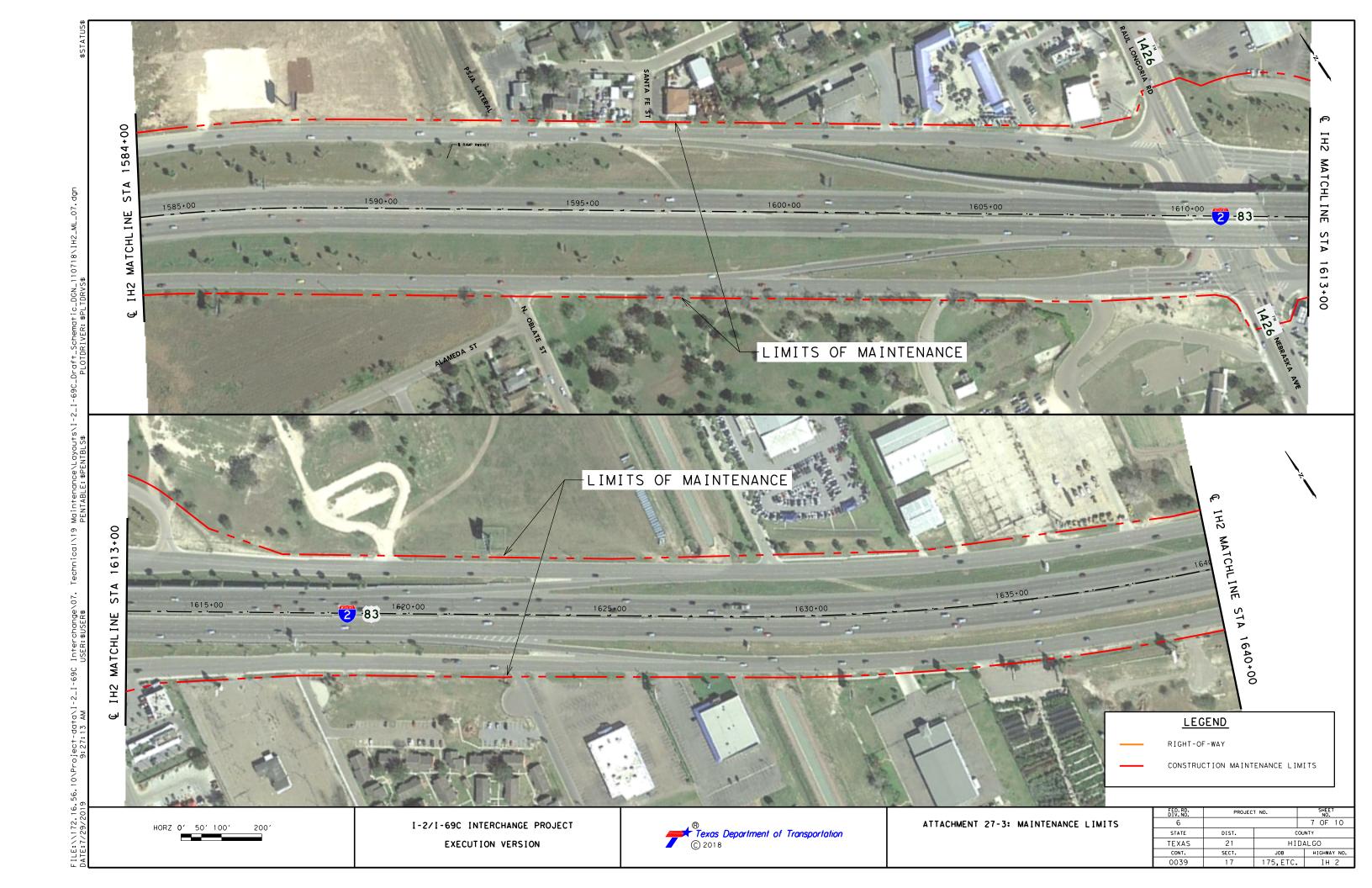




cont.

ЈОВ 175, ЕТС.





<u>LEGEND</u> RIGHT-OF-WAY CONSTRUCTION MAINTENANCE LIMITS

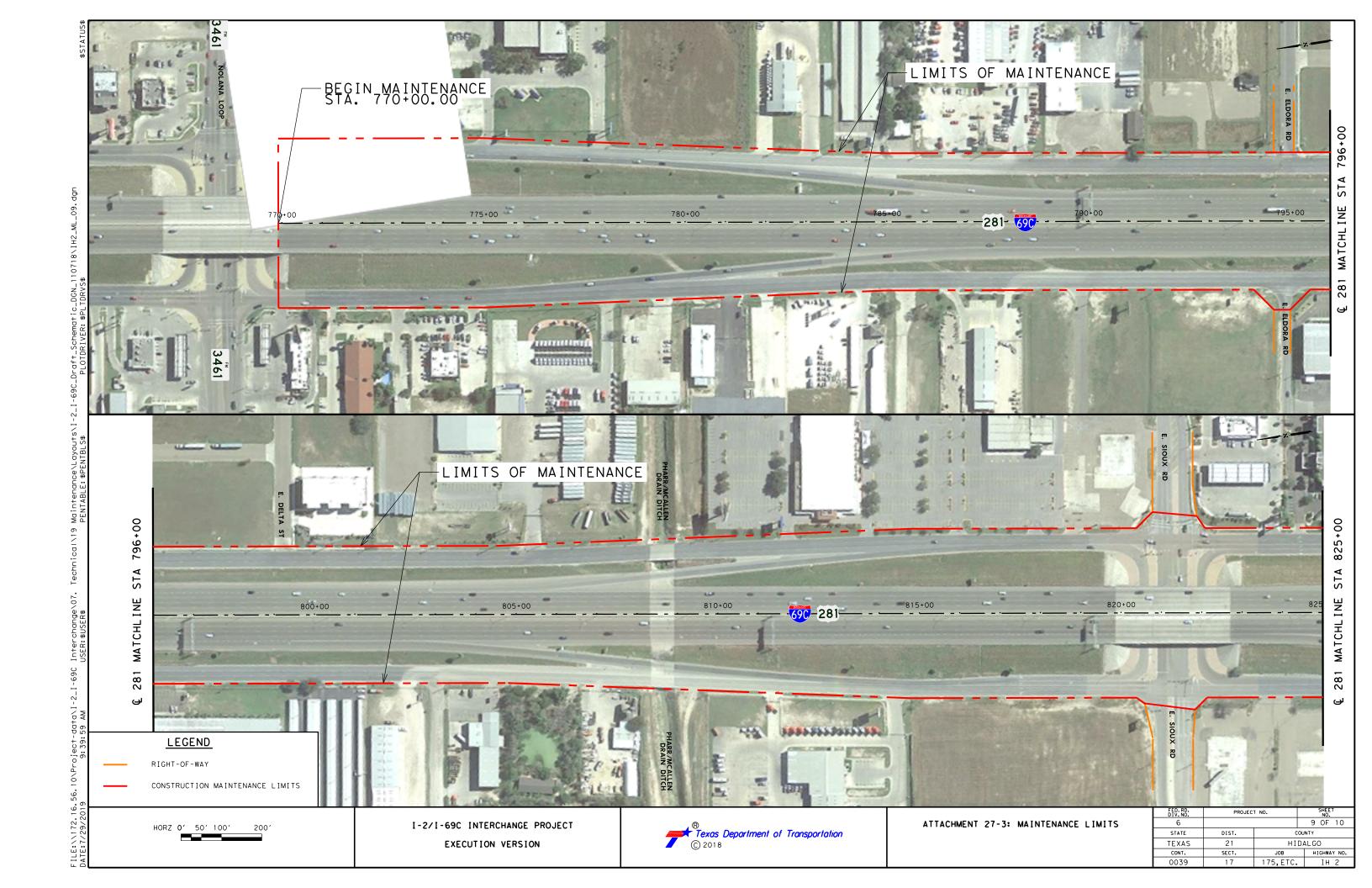
HORZ 0' 50' 100'

I-2/I-69C INTERCHANGE PROJECT EXECUTION VERSION





FED. RD. DIV. NO.	PROJEC	T NO.	SHEET NO.
6			8 OF 10
STATE	DIST.	coi	JNTY
TEXAS	21	HID	ALGO
CONT.	SECT.	JOB	HIGHWAY NO.
0039	1 7	175 FTC	IH 2



FILE:\\172.16.56.10\Project-data\I-2_I-69C Interchange\07. Technical\19 Maintenance\Layouts\I-2_I-69C_Draft_Schematic_DGN_110718\IH2_ML_10.dgn DATE:7/29/2019 9:46:51 AM USER:\$USER\$ PENTABLE:\$PENTBLS\$ PLOTDRIVER:\$PLTDRVS\$

STA 825+00 281 MATCHLINE

HORZ 0' 50' 100'

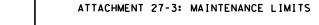
END MAINTENANCE STA. 855+00.00

STA 855+00

MATCHL INE

830+00

Texas Department of Transportation
© 2018



AVE 495

STATE DIST. COUNTY TEXAS cont. 0039 21 HIDALGO JOB HIGHWAY NO.
175, ETC. IH 2 SECT.

CONSTRUCTION MAINTENANCE LIMITS

<u>LEGEND</u>

RIGHT-OF-WAY

FED. RD. DIV. NO.

EXECUTION VERSION

I-2/I-69C INTERCHANGE PROJECT



Texas Department of Transportation

DESIGN-BUILD SPECIFICATIONS

Items 10-28

Attachment 27-4

Maintenance Management Plan

Maintenance Management Plan

NAME OF PROJECT Contract #XXXXX

Day Month Year

Prepared By: DB Contractor's Name

Street Address Suite XXX

City Name, Texas XXXX

MAINTENANCE MANAGEMENT PLAN

For The

NAME OF PROJECT

Approved By:		
First Name	Last Name	
Maintenance Manager	(MM)	Date
Firet Name	Last Name	
First Name Maintenance Quality N	Last Name lanager (MQCM)	Date
E: 4N		
First Name	Last Name	5 /
TxDOT's Authorized R	epresentative	Date

Record of Revisions

Rev.	Date Issued	Pages Affected	Comments
0	XX/XX/XXXX	All	Initial Issue
1	XX/XX/XXXX	XX-XX	Add brief comment regarding revision

Instructions to DB Contractor:

(These instructions to be removed from completed MMP)

- 1. This Maintenance Management Plan (MMP) template defines the structure and required contents of the MMP. Use this template for each version and revision of the MMP submitted to TxDOT for approval.
- 2. Include the DB Contractor's processes to achieve compliance with the obligations in the Contract Documents including the Performance Requirements. Describe who is responsible for each activity.
- 3. Processes should be clear, auditable, measurable, and achievable. Include control points at which the DB Contractor causes its own personnel or independent parties to verify that the work is in compliance with the contract. Identify points in the processes at which TxDOT is given the opportunity to witness or approve the work.
- 4. Identify the procedures (i.e. detailed steps) that will be utilized (see Appendix 13 for a listing of procedures that are needed at a minimum).
- 5. The MMP shall apply to Maintenance Work before Final Acceptance and an updated version of this plan shall apply if TxDOT instructs a Capital Maintenance Agreement (CMA).
- **6.** Describe the MMP updating process so that TxDOT knows who will be performing what actions when.
- 7. The MMP is part of the Project Management Plan (PMP). Section 5.2.1 of the DBA General Conditions sets forth TxDOT's approval rights and the conditions attached to its approval of the PMP.
- **8.** Do not duplicate the DB Specifications within the MMP. Where necessary, cross reference relevant parts of the DB Specifications.
- 9. Include within the MMP all Proposal Commitments and how TxDOT will be able to verify the Proposal Commitments have been fulfilled.
- **10.** Ensure the MMP is consistent with the Preliminary MMP included with the Proposal.
- 11. Instructions to the DB Contractor are shown in this template in parentheses and italics and shall be removed prior to submittal of the MMP to TxDOT.
- **12.** Include within the MMP a Project-specific timeline showing contract milestones, MMP and PMP versions and updates and MMP submittal milestones.
- 13. Include references to all policies from the QMP applicable to Maintenance Work.

TABLE OF CONTENTS

<u>1.</u>	<u>. Gen</u>	IERAL MANAGEMENT AND ADMINISTRATION	<u>1</u>
	1.1	Organization and Personnel	1
	1.1.	.1 DB Contractor Maintenance Organization Chart	1
	1.1.	Qualifications, Experience necessary and training requirements for DB Contractor staff positions	2
	1.1.3	3 Personnel Training and Certification	2
	1.2	Communication Protocols	3
	1.2.	1 Communications with TxDOT and other Governmental Entities	3
	1	.2.1.1 Coordination during ITS integration and ITS operations	4
	1	.2.1.2 Oversize / Overweight Permits	4
	1.2.	Coordination with Utilities, Stakeholders and other 3 rd Parties	4
	1.2.	3 Internal Communications	5
	1.2.	4 Public Information and Communications	5
	1.3	Project Meetings	5
	1.4	Document Control and Information Management	5
	1.5	Procurement and Subcontractors	6
	1.6	Offices and Equipment	6
<u>2.</u>	Еме	RGENCY RESPONSE	7
	2.1	Incident Management Plan	7
	2.2	Snow and Ice Control Plan	8
	2.3	Severe Weather Evacuation Plan	9
<u>3.</u>	Env	IRONMENTAL COMPLIANCE	9
	3.1	Governmental Approvals and Permits	9
	3.2	Hazardous Material Management Plan	9
	3.3	SW3P Implementation	10
	3.4	Spill Prevention and Countermeasures Plan	10
	3.5	Pollution Prevention Plan (P2), Recycling Plan, and Waste Management	10
	3.6	Truck Routes, Hazardous Material Routes and related Approvals	10
	3.7	Environmental Compliance and Mitigation Plan	
<u>4.</u>	MAI	INTENANCE STANDARDS AND MAINTENANCE LIMITS	
	4.1	Maintenance Limits, Layout and Limits of Performance Sections	11

<u>5.</u> <u>C</u>	COMPLIANCE WITH PERFORMANCE REQUIREMENTS	11
5.1	Performance and Measurement Tables	11
5.2	Maintenance Management System (MMS)	11
5	5.2.1 Software	11
5	5.2.2 Software Updates and Compatibility with TxDOT's MMS	12
5	5.2.3 Documentation and Forms	12
5.3	Defects and Inspections	12
<u>6.</u> <u>N</u>	MAINTENANCE SAFETY PLAN	13
	TRAFFIC MANAGEMENT PLAN	
7.1	Descriptions, Qualifications, Duties and Responsibilities of Traffic Personnel	13
7.2	Processes for Lane Closures and Traffic Control Plans	13
7.3	Public Information and Communications Plan	14
<u>APPE</u>	NDIX 1: STAFF REQUIREMENTS TABLE	15
<u>APPE</u>	NDIX 2: STAFF NAMES CONTACT DETAILS AND QUALIFICATIONS	15
<u>APPE</u>	NDIX 3: CONTACT DETAILS FOR TXDOT AND THIRD PARTIES	15
<u>APPE</u>	NDIX 4: PERMITS FOR GOVERNMENT AGENCIES AND THIRD PARTIES	15
<u>APPE</u>	NDIX 5: [NOT USED]	16
<u>APPE</u>	NDIX 6: MAINTENANCE LIMITS AND LIMITS OF PERFORMANCE SECTIONS	16
<u>APPE</u>	NDIX 7: [NOT USED]	16
	NDIX 8: [NOT USED]	
	NDIX 9: PERFORMANCE AND MEASUREMENT TABLES	
APPE	NDIX 10: MAINTENANCE FACILITY LOCATION	16
APPE	NDIX 11: [NOT USED]	16
APPE	NDIX 12: MAINTENANCE MANAGEMENT SYSTEM DETAILS	16
	NDIX 13: MMP PROCEDURES	
	NDIX 14: TEMPLATE FOR TYPICAL PROCEDURE	
	NDIX 15: FORMS FOR MAINTENANCE PROCEDURES	
	NDIX 16: QUALITY POLICIES AND PROCEDURES	

1. GENERAL MANAGEMENT AND ADMINISTRATION

1.1 Organization and Personnel

1.1.1 DB Contractor Maintenance Organization Chart

Figure 1.1 below shows the organization chart for Maintenance Work before Final Acceptance.

[Describe the organizational structure and how it will enable the DB Contractor's obligations for Maintenance Work to be met. Describe the reporting lines to TxDOT and internally. Describe the roles and responsibilities assigned to each position. Identify Major Subcontractors and describe the Maintenance Work to be performed by them.

Figure 1.1: Organization Chart for Maintenance Work before Final Acceptance

[Insert organization chart showing reporting lines to include at a minimum:

- TxDOT Project Manager
- DB Contractor corporate management team
- DB Contractor Project Manager*
- Maintenance Manager*
- Maintenance Quality Manager*
- Maintenance Safety Manager*
- Individual responsible for customer service*
- Individual responsible for training program*
- Individual responsible for ensuring maintenance and life cycle issues are captured in the design with link to design and construction teams*
- Field crews responsible for Routine Maintenance
- Field crews responsible for patrols, inspections, defect identification, categorization and remedy
- Field crews responsible for Incident and Emergency Management

For each individual (*) identify the employing organization. Show positions and activities to be undertaken by Major Subcontractors.]

Appendix 1 shows every staff position delivering Maintenance Work in connection with the Project together with the TxDOT employee counterpart(s) with whom each staff member will regularly interact.

[Include at a minimum the individuals marked with (*) on Figures 1.1 and 1.2, including individuals employed by subcontractors]

1.1.2 Qualifications, Experience necessary and training requirements for DB Contractor staff positions

Appendix 2 shows the individual(s) assigned to staff positions with their positions, contact information (email and mobile phone number), education/qualifications, role, and summary of previous experience.

[Include at a minimum the individuals required to be identified on the organization chart, including individuals employed by subcontractors]

1.1.3 Personnel Training and Certification

Table 1.1 defines responsibility for development and implementation of training programs, who will be conducting the training and certification process for each staff position, including maintenance personnel, subcontractors and maintenance crew members on the topics below.

Forms documenting evidence of attendance and frequency/schedule of training updates to be attended by all relevant staff are shown in Appendix 15.

Table 1.1: Training Program Matrix

Training Program	Person responsible to develop and deliver	Staff positions requiring training	Frequency of training	Link to training program
Maintenance Management Plan training				
Inspections, Defect identification and categorization of Defects				
Hazardous materials, Response and mitigation of incidents involving contamination or waste, OSHA 1910.120 (HAZWOPER Training)				
Maintenance Safety Plan, equipment use, all safety-related activities and enforcement of safety operations				
CPR and first aid				
Work zone traffic control and flaggers in work zones				
Environmental impacts associated with Maintenance Work				
Operating railroad requirements prior to performing Maintenance Work or other activities affecting railroad property				
[Other training programs (details to be added by DB Contractor)]				

[Include at a minimum training requirements for the individuals required to be identified on the organization chart, including individuals employed by subcontractors]

1.2 Communication Protocols

[Insert the required information below and refer to appropriate chapter and section from the PMP for all sub-sections of 1.2 (1.2.1 – 1.2.4).]

1.2.1 Communications with TxDOT and other Governmental Entities

Refer to the following procedures in Appendix 13:

• MMP-001 –Submittals and Coordination with TxDOT, Other Agencies and Third Parties

For processes on meetings, reporting, written updates and immediate notifications on priority issues refer to *[Chapter X, Section X]* of the PMP.

Contact details for TxDOT, Government Entities, third parties, other stakeholders and their consultant offices with whom the DB Contractor will communicate are listed in Appendix 3.

[Within MMP-001 identify all adjacent highway agencies and address all interfaces with adjacent and connecting roadways.]

1.2.1.1 Coordination during ITS integration and ITS operations

For ITS integration before Final Acceptance refer to [Chapter X, Section X] of the PMP.

The following are maintenance interfaces with ETCS:

[List the points of interfaces and include reference to diagrams or drawings showing interface lines and demarcations of responsibility for each tolling zone. Include updates consistent with progress of design].

The contact details for the Toll Services Integrator are as follows:

[List the contact details here]

1.2.1.2 Oversize / Overweight Permits

The process for requests for permitting, issuance of permits and enforcement of permits through TxDOT is included in the following procedure in Appendix 13:

MMP-002 –Agency Coordination for Oversize Loads

[State how TxDMV will be notified of closures associated with permits and how updates for roadway clearances during construction will be provided.]

1.2.2 Coordination with Utilities, Stakeholders and other 3rd Parties

Refer to the following procedures in Appendix 13:

MMP-001 –Submittals and Coordination with TxDOT, Other Agencies and Third Parties

Table 1.2 below shows:

- Utilities, stakeholders and other third parties;
- In-house staff and specialized resources from the maintenance team responsible for coordination (including development and compliance with processes and the production of documentation) for each utility, stakeholder and other 3rd Party; and
- Reference to procedures contained in Appendix 13 specific to each named entity.

Table 1.2: Coordination with Governmental Entities. Stakeholders. Utilities. and Third Parties

	14400 1121 0001 41114 1001 1114 1001 1114 114 114				
Entity, Utility, stakeholder or third party	DB Contractor Personnel responsible for coordination	Reference to Procedure (specific to the named entity)			

[Insert Governmental Entity, utility and stakeholder or third party coordination responsibilities and processes for Maintenance Work before Final Acceptance. Include reference to individual procedures applicable to each entity, covering the following:

- Notification to entity of upcoming Maintenance Services that may affect the entity's operations, e.g.
 Maintenance Services affecting adjacent business of utility interest
- Application by entity for access to inspect, repair, renew or replace its equipment within the Maintenance Limits]

1.2.3 Internal Communications

For internal communications processes and responsible personnel before Final Acceptance, refer to [Chapter X, Section X] of the PMP.

For internal communications processes and responsible personnel after Final Acceptance, refer to

MMP-001 –Submittals and Coordination with TxDOT, Other Agencies and Third Parties

1.2.4 Public Information and Communications

Refer to Section 7.3

1.3 Project Meetings

[Refer to appropriate chapter and section from the PMP for meetings in connection with Maintenance Work.]

The meeting types, topics, required participants and frequencies of meetings in connection with Maintenance Work shall be in accordance with Table 1.6.

Table 1.6 Meetings In Connection with Maintenance Work

Meeting Type	Frequency	Attendees
Monthly Maintenance Work review meeting	Monthly	TxDOT, Maintenance Manager, other senior personnel

[Insert details of all other meetings in connection with the Maintenance Work including mandatory meetings required by TxDOT.]

1.4 Document Control and Information Management

[Refer to appropriate chapter and section from the PMP for document control and information management in connection with Maintenance Work.]

Document Control and information management for Maintenance Work shall be as identified in Table 1.7.

Table 1.7: Document Control and Information Management

Person responsible for compliance with TxDOT Maintenance and Inspection of Records requirements	[Insert name of individual or staff position]
Procedures applicable	[Insert references to applicable procedures]
Document management EDMS software system	[Insert details of software and reference to manuals]

Person responsible for the storage and retention of Maintenance Records	[Insert name of individual or staff position]
[Insert other requirements applicable to document control and information management]	

1.5 Procurement and Subcontractors

Maintenance Work activities that will be subcontracted are shown in Table 1.8 below.

Table 1.8: Details of Subcontractors Performing Maintenance Work

Name of Subcontractor and start date	Key contact details	Work responsibility

[Add details of each subcontractor within the time periods permitted in the DBA.]

1.6 Offices and Equipment

Refer to the following procedure in Appendix 13:

MMP-004 – Maintenance of Facilities, Vehicles and Equipment Plan

The physical location and layout of the Maintenance Facility is shown in Appendix 10.

[Provide location and map (if different than the Roadway Maintenance office) of the maintenance facility for equipment maintenance and storage and for the de-icing material storage, if applicable.]

[Provide spare parts, special tools and equipment list including an auditable parts and spares inventory adequate to address the maintenance obligations and compatible with the Maintenance Management System and a list of vendors for equipment and maintenance services.]

[Provide current versions and procedures, functionality, software maintenance requirements and access protocols for all specialist software employed by DB Contractor in connection with the Maintenance Services.]

The physical address is [insert address]

The 24-hour contact number is [insert number].

2. EMERGENCY RESPONSE

2.1 Incident and Emergency Management Plan

The Incident and Emergency Management Plan (IEMP) contains the approach to Incident or Emergency management consistent with *Section 27.4.1 of the DB Specifications*, training requirements and staffing requirements for response to Incidents and Emergencies, and includes protocols, processes, and guidelines to mitigate the impacts, respond to and recover from all such events. The IEMP has been prepared in coordination with and including input from the following organizations:

[Insert Project-specific list of consultees, dates of consultation and evidence of actively seeking input and feedback, to include TxDOT, Emergency Services, owners of Related Transportation Facilities and applicable Governmental Entities.]

The command structure for Incident Management is shown in Figure 2.1.

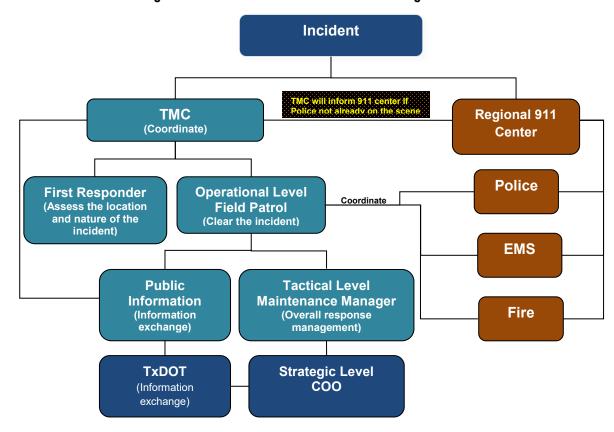


Figure 2.1: Command Structure for Incident Management

[Replace example Command Structure by Project-specific chart of equivalent detail that includes Project-specific details of Emergency Services and TxDOT contacts]

The following procedures in Appendix 13 are part of the IEMP:

- MMP-005 –Emergency and Incident Management.
- MMP-006 Incident Damage Reports, Third Party Claims and Repairs
- MMP-007 Complaint Review and Response
- MMP-008 Customer Satisfaction Data Collection System

[Include within the IEMP, processes and responsibilities for:

- (i) Identification of Incidents of differing categories (minor, major, critical) and notification of Emergency Services providers
- (ii) Rapid and reliable establishment of traffic control for Incident management
- (iii) Removal by towing and recovery of stalled, broken down, wrecked or otherwise incapacitated vehicles from the travel lane, including coordination with Emergency Services/law enforcement
- (iv) Clearance of Incident and return affected lanes to normal use within the specified period of arriving at the Incident site
- (v) Cleanup of debris, oil, broken glass and other such objects foreign to the roadway surface
- (v) Notification of the public of traffic issues related to Incidents
- (vi) Seeking feedback from TxDOT, emergency services and law enforcement and improving processes to improve response times.
- (vii) contact methods, personnel available, and response times for any Emergency condition requiring attention during off-hours
- (viii) identification and containment of all Hazardous Material spills and appropriate disposal of such materials.]

2.2 Snow and Ice Control Plan

The Snow and Ice Control Plan (SICP) contains operational processes for performing snow and ice control work. The SICP complies with all applicable Law, codes, and regulations governing the operation of equipment on public highways. The SICP will be updated at least annually to incorporate any changes in strategy and equipment levels designed to rectify any noncompliances in snow and ice removal operations during the preceding winter season.

The following procedure contained in Appendix 13 is part of the Snow and Ice Control Plan (SICP).

MMP-009 – Snow and Ice Control / Clean-up Plan.

[Include within the SICP processes and responsibilities for:

- (i) Receiving weather forecasts and making decisions for snow and ice control and pretreatment based upon analysis of data received
- (ii) Advance preparation and call-out
- (iii) Training in connection with snow and ice control
- (iv) Record keeping/reporting including maintaining records of compliance with the Performance Requirements
- (v) Environmental management and processes for using preventative measures, involving use of anti-icing and de-icing chemicals such as salt and alternative substances, including storage and application

(vi) A list of the equipment and materials available for snow and ice control including its current location and methods to guarantee its availability for use.]

2.3 Severe Weather Evacuation Plan

The Severe Weather Evacuation Plan (SWEP) contains operational processes for evacuation. The SWEP complies with all applicable Law, codes, and regulations governing the operation of equipment on public highways. The SWEP will be updated at least annually to incorporate any changes in strategy and evacuation routes during the previous year.

The following procedure in Appendix 13 is part of the SWEP:

MMP-010 – Severe Weather Evacuation Plan.

[Include within the SWEP a process and the individual responsible for each of the following:

- Receiving weather forecasts and making decisions for evacuation based upon analysis of data received
- (ii) Advance preparation and call-out
- (iii) Training in connection with evacuation processes
- (iv) Record keeping / reporting including maintaining records of compliance with the Performance Requirements
- (v) Develop evacuations zones and evacuation guides with routes.]

3. ENVIRONMENTAL COMPLIANCE

3.1 Governmental Approvals and Permits

The required permits for government agencies and third parties as part of the Maintenance Work are included in Appendix 4.

3.2 Hazardous Material Management Plan

The Hazardous Materials Management Plan (HMMP) governs the safe handling, storage, treatment and/or disposal of Hazardous Materials, whether encountered at or brought onto the Project by the DB Contractor, encountered or brought onto the Project by a third party, or otherwise.

The following designated individuals are responsible for management of Hazardous Materials, including development of processes compliant with all applicable Environmental Laws:

[Include names, contact details and applicable certifications and licenses of designated individuals]

The following designated individual is responsible to ensure that:

- All personnel delivering the Maintenance Work who may be expected to handle Hazardous Materials have been trained and certified at least to the minimum requirements established under the guidelines of OSHA 1910.120 (HAZWOPER Training)
- All applicable certifications, licenses, authorizations and Governmental Approvals for DB Contractor personnel handling Hazardous Materials are current and valid.

[Include name, contact details and applicable certifications and licenses of designated individual]

The following procedure in Appendix 13 is part of the HMPP.

MMP-011 – Hazardous Material Management Plan.

The HMPP is at [Chapter X, Section X] of the PMP.

3.3 SW3P Implementation

Maintenance Work will be undertaken in compliance with the TCEQ Texas Pollutant Discharge Elimination System (TPDES) Construction General Permit in accordance with the TxDOT Storm Water Management and Guidelines for Construction Activities Manual.

Refer to the following procedure in Appendix 13:

MMP-012 Implementation of SW3P After Final Acceptance

The SW3P is at [Chapter X, Section X] of the PMP.

3.4 Spill Prevention and Countermeasures Plan

The following procedure is part of the Spill Prevention and Countermeasures Plan:

MMP-013: Implementation of Spill Prevention and Countermeasures Plan

The Spill Prevention and Countermeasures Plan (SPCP) is at [Chapter X, Section X] of the PMP.

3.5 Pollution Prevention Plan (P2), Recycling Plan, and Waste Management

The Pollution Prevention (P2) Plan is prepared in accordance with the Texas Waste Reduction Policy Act. Refer to the following procedures in Appendix 13:

- MMP-014 Implementation of Pollution Prevention Plan
- MMP-015 Implementation of Waste Management
- MMP-016 Implementation of Recycling Plan

The Pollution Prevention Plan is at [Chapter X, Section X] of the PMP.

3.6 Truck Routes, Hazardous Material Routes and related Approvals

Truck Routes, Haz-Mat Routes and associated approvals are at [Chapter X, Section X] of the PMP.

3.7 Environmental Compliance and Mitigation Plan

Refer to the following procedures in Appendix 13:

- MMP-017 Implementation of Environmental Procedures and Training
- MMP-018 Mitigation Procedures for Impacts to Neighboring Facilities

The Environmental Compliance and Mitigation Plan (ECMP) includes compliance strategies and processes to be employed in accordance with the requirements of applicable Environmental Laws and Environmental Approvals. Maintenance Work will be undertaken in compliance with the ECMP and the Environmental Commitments.

Refer to section 1.1.3 for education and training requirements for all project personnel. The ECMP is at [Chapter X, Section X] of the PMP.

Include processes and responsibilities for:

- (i) Conveying a commitment to the Project's environmental quality to all employees;
- (ii) Conveying a commitment to zero tolerance for violations; and
- (iii) Ensuring that environmental requirements are reflected in maintenance processes.]

MAINTENANCE STANDARDS AND MAINTENANCE LIMITS

4.1 Maintenance Limits, Layout and Limits of Performance Sections

Schematic Drawings showing the Maintenance Limits and the extents of the Performance Sections are included in Appendix 6, consistent with the requirements of Section 27.1 of the DB Specifications.

[Include processes and responsibilities for:

- (i) Periodically validating that the Maintenance Limits are correctly and clearly identified in the field
- (ii) Liaison with TxDOT and Governmental Entities at least annually to review the Maintenance Limits, identify any jurisdictional gaps or inefficiencies and recommend solutions]

COMPLIANCE WITH PERFORMANCE REQUIREMENTS

5.1 Performance and Measurement Tables

Appendix 9 to the MMP contains the most recent approved versions of the Performance and Measurement Tables.

5.2 Maintenance Management System (MMS)

Refer to the following procedure in Appendix 13:

MMP-020 – Establishing Maintenance Management System

5.2.1 Software

The software for the MMS is [Insert the name of the software]. The individual responsible for maintaining the system and ensuring required access for TxDOT is [Insert name of individual] Appendix 12 includes a link to the MMS software user guide including:

- Customization undertaken in connection with the Project
- Sample reports of the MMS software that provides evidence of compliance.
- Links to MMS training including a record of the most recent MMS demonstration provided to TxDOT.

5.2.2 Software Updates and Compatibility with TxDOT's MMS

Version [...] of the software will be initially used. Software updates will be noted under this section and update details will be available at the software's manual in Appendix 12.

The MMS software is fully compatible with TxDOT's MMS as demonstrated at the software's manual (pages [...]) and at the data transferability process and reports that can be found in Appendix 12.

5.2.3 Documentation and Forms

Documentation and Forms needed to verify and enter the field gathered data to the MMS software can be found in Appendix 12.

5.3 Defects and Inspections

Refer to the following procedures in Appendix 13:

- MMP-021 Defect Categorization and Repair
- MMP-022 Maintenance Inspection Plan
- MMP-023 Maintenance Repair Submittal Plan

[Include within the above processes and responsibilities for:

- (i) Training of responsible personnel to identify and to categorize Defects discovered during inspection. This shall include training specific to the identification and recording of Category 1 Defects.
- (ii) Tracking and reporting of Defects including fault detection logs, software output
- (iii) Generation of corrective action work orders through the MMS including how backlog of corrective maintenance and repair activities will be populated and monitored in the MMS
- (iv) Action by Defect category type, to include a description of how the actions are carried out stating the responsible individuals and the processes for specific Defect types with examples
- (v) How Defects will be remedied, with examples provided for all common Defects, stating necessary notification and the individuals to be notified for such Defect remedy.
- (vi) Documentation including how Defects will be entered, updated and closed in the Maintenance Management System.
- (vii) Verification of the satisfactory completion of Maintenance Services and restoration of asset condition
- (viii) Discovery of maintenance trends to determine the need for adjustments in the weekly, monthly and annual maintenance plan to address changing project conditions
- (ix) Inspection and testing of Project items and the identification and classification of Defects and inspection failures.
- (x) Monitoring instrumentation according to applicable specification
- (xi) Field inspections of completed Maintenance Services and for preparing daily reports to document all inspections performed
- (xii) Identification of inspection agencies and organizations, including information on each agency's capability to provide the specific services required, certifications held, and equipment
- (xiii) Preparation and submittal of the Baseline Element Condition Report (BECR)
- (xiv) Hazard mitigation for any Category 1 Defect in a Maintained Element of which the DB Contractor is aware through its own inspections, from a third party or through notification by TxDOT

6. MAINTENANCE SAFETY PLAN

Refer to the following procedure in Appendix 13:

MMP-026 – Implementation of Safety Plan

The Maintenance Safety Plan describes the DB Contractor's policies, plans, training programs, and work site controls to ensure the health and safety of personnel involved in the Project and the general public affected by the Project during the Maintenance Period. The Maintenance Safety Plan is designed to preserve the safety of Users, adjacent communities, transportation workers and Emergency Services. Coordination with applicable Traffic Management Centers (TMCs) will occur as described in section 1.2 of the MMP.

7. TRAFFIC MANAGEMENT PLAN

Refer to the following procedure in Appendix 13:

MMP-027 –Traffic Collection and Reporting

7.1 Descriptions, Qualifications, Duties and Responsibilities of Traffic Personnel

The qualifications and duties of the traffic engineering manager, traffic control coordinator, traffic safety officer, and other personnel with traffic control responsibilities are shown in Table 7.1.

Table 7.1: Qualifications and Duties of Traffic Personnel for Maintenance Work

Traffic Personnel Title	Required Qualifications	Description of Duties

Refer to Chapter 1 of the MMP for Personnel Training and Certification of patrol staff in health and safety, traffic control, incident management, and identification of Defects.

7.2 Processes for Lane Closures and Traffic Control Plans

The Traffic Management Plan is at [Chapter X, Section X] of the PMP.

Refer to the following procedure in Appendix 13:

MMP-028 - Lane Closures and Traffic Control

7.3 Public Information and Communications Plan

Refer to the following procedure in Appendix 13:

• MMP-029 – Implementation of Public Information and Communications Plan

The Public Information and Communications Plan is in [Chapter X, Section X] of the PMP.

APPENDIX 1: STAFF REQUIREMENTS TABLE

[Insert personnel details for Maintenance Work]

Key personnel or other personnel position	Number of employees in category	Dates required in connection with Project	% of time to be allocated to Project	Corresponding TxDOT person
		-		

APPENDIX 2: STAFF NAMES CONTACT DETAILS AND QUALIFICATIONS

[Insert contact details, qualifications and training record for Maintenance Work]

Key Personnel or other personnel position	Staff name and start date	Contact details	Education, qualifications and experience	Link to training record in connection with Project
			[Insert details or link to resume]	

APPENDIX 3: CONTACT DETAILS FOR TXDOT AND THIRD PARTIES

[Insert contact details for Maintenance Work]

Organization	Contact name, e-mail and address	Business Phone
TxDOT [List all TxDOT contacts in connection with Project]		
Governmental Entities [list all Governmental Entities]		
Traffic Management Centers (TMC)		
Utilities [list all utilities]		
[Other third parties]		

APPENDIX 4: PERMITS FOR GOVERNMENT AGENCIES AND THIRD PARTIES

Permit Name	Agency/Reason for	Description of Permit	Date of expiry /
	Permit		revision

[List all Permits Required in connection with		
Project]		

APPENDIX 5: [NOT USED]

APPENDIX 6: MAINTENANCE LIMITS AND LIMITS OF PERFORMANCE SECTIONS

[Include Schematic drawings that show the Maintenance Limits and the limits of the Performance Sections before Final Acceptance in accordance with Section 27.1 of the DB Specifications

APPENDIX 7: [NOT USED]

APPENDIX 8: [NOT USED]

APPENDIX 9: PERFORMANCE AND MEASUREMENT TABLES

[Insert the latest version of the Performance and Measurement Tables]

APPENDIX 10: MAINTENANCE FACILITY LOCATION

[Insert a map showing the location of the Maintenance Facility]

APPENDIX 11: [NOT USED]

APPENDIX 12: MAINTENANCE MANAGEMENT SYSTEM DETAILS

[Insert the required details of the MMS]

APPENDIX 13: MMP PROCEDURES

MMP procedures are shown below. [Add additional procedures as necessary and provide cross references to the applicable section of the MMP]

MMP Procedure Number	MMP Procedure Name	
MMP-001	Submittals and Coordination with TxDOT, Other Agencies and Third Parties	
MMP-002	Agency Coordination for Oversize Loads	
MMP-003	Not Used	
MMP-004	Maintenance of Facilities, Vehicles, and Equipment Plan	
MMP-005	Emergency and Incident Management	
MMP-006	Incident Damage Reports, Third Party Claims and Repairs	
MMP-007	Complaint Review and Response	
MMP-008	Customer Satisfaction Data Collection System	
MMP-009	Snow and Ice Control Plan	
MMP-010	Severe Weather Evacuation Plan	
MMP-011	Hazardous Materials Management Plan	
MMP-012	Implementation of SW3P after Substantial Completion	
MMP-013	Implementation of Spill Prevention and Countermeasures Plan	
MMP-014	Implementation of Pollution Prevention Plan	
MMP-015	Implementation of Waste Management	
MMP-016	Implementation of Recycling Plan	
MMP-017	Implementation of Environmental Procedures and Training	
MMP-018	Mitigation Procedures for Impacts to Neighboring Facilities	
MMP-019	Not Used	
MMP-020	Establishing Maintenance Management System	
MMP-021	Defect Categorization and Repair	
MMP-022	Maintenance Inspection Plan	
MMP-023	Maintenance Repair Submittal Plan	
MMP-024	Not Used	
MMP-025	Not Used	
MMP-026	Implementation of Safety Plan	
MMP-027	Traffic Collection and Reporting	
MMP-028	Lane Closures and Traffic Control	
MMP-029	Implementation of Public Information & Communications Plan	
MMP-030	Not Used	
MMP-031	Not Used	
MMP-032	Updating MMP Plan	

APPENDIX 14: TEMPLATE FOR TYPICAL PROCEDURE

1. PURPOSE AND NEED

[List the reason for the procedure's implementation.]

1.1 Methodologies

[List the methodologies to be defined as part of the procedure.]

2. SCOPE

[Define the limits of the procedure. Define individuals or workgroups to whom the procedure applies.]

- 3. DEFINED TERMS
 - [List the terms defined as part of the procedure]
- 4. STEPS IN PROCEDURE

[Describe the procedure, in detail. List all steps. Assign individual responsibility for implementing the procedure]

[Include tables, flowcharts and figures as applicable.]

5. DOCUMENT CONTROL

[List the methods by which the procedure will be documented and archived. Define the location at which the procedure's records will be filed.]

REFERENCES

[Reference applicable documents within the contract with specific section and page locations.]

Approved By:		
First Name Maintenance Manager (MM)	Last Name	
First Name Procedure Owner	Last Name	Date

RECORD OF REVISIONS

Rev.	Date Issued	Pages Affected	Comments
0	XX/XX/XXXX	All	Initial Issue
1	XX/XX/XXXX	XX-XX	Add brief comment regarding revision

APPENDIX 15: FORMS FOR MAINTENANCE PROCEDURES

[Where maintenance procedures listed in Appendix 13 require separate forms, include on table below. The form number shall directly relate to the procedure number. Change and complete as needed and provide references to Section of the MMP.]

MMP Form Number	MMP Form Name
	Trip Inspection Form
	Equipment Inspection Form
	Purchase Order Form
	Daily Roadway Inspection Form
	Monthly Roadway Inspection Form
	Lighting Inspection form
	Repair Log for Inspections
	Incident Report Form
	Incident Call Log
	Training Attendance Form
	[Add additional forms as required]

APPENDIX 16: QUALITY POLICIES AND PROCEDURES

[Insert here the quality policies and procedures applicable to the Maintenance Work]



Texas Department of Transportation

DESIGN-BUILD SPECIFICATIONS

Items 10-28

Attachment 27-5

Function Codes and Description

CODE	TITLE	MAINTENANCE ACTIVITY
CODE	TITLE	MAINTENANCE ACTIVITY
BASE AND	SUBGRADE (TRAVEL LANE AND SHOULDERS)	
DAGE AND	CODOTABL (TRAVEL LAND AND CHOOLDERG)	
110-	+ Base Removal and Replacement (UM = CY)	The removal of base and/or subgrade materials from distressed or failed areas and
		replacement with suitable material. (Includes resurfacing.)
120-	+ In Place Repair (UM = CY)	In place repair of existing base and/or subgrade material (Includes resurfacing, may or
		may not include additional stabilizing material).
	+ Install and/or Maintain Under-drains (UM=EA)	Installation, repair and maintenance of all types of under-drains.
	+ Unpaved Road Maintenance (UM = SY)	Repair of gravel or dirt roads, including blading, addition of base, etc.
	C SURFACES (Travel Lane and Shoulders)	
211	+ Leveling or Overlay with Laydown Machine (UM = SY)	The application of asphaltic tack coat and placing asphaltic concrete material to improve
		the ride qualities or level up low spots.
	+ Leveling or Overlay with Maintainer (UM = SY)	The application of asphaltic tack coat and placing layers of asphaltic concrete material
213	+ Leveling by Hand (UM = SY)	The application of asphaltic tack coat and placing layers of asphaltic concrete material.
		This includes repair of pavement areas greater than one square yard.
214	+ Leveling or Overlay with Dragbox (UM=SY)	The application of asphaltic tack coat and placing layers of asphaltic concrete material.
225	+ Sealing Cracks (UM = LM)	Cleaning, filling and sealing cracks in the pavement using asphaltic rubber or other
004	0.10.1/111.000	sealants.
231	+ Seal Coat (UM = SY)	Application of a single layer of asphaltic material followed by the application of a single
		layer of aggregate over the full width of the travel lane or shoulder (greater than 6' in
000	Otalia and Const Const (LIM = CV)	width) for a minimum of 1000 continuous feet.
232	+ Strip or Spot Seal Coat (UM = SY)	Application of a single layer of asphaltic material followed by the application of a single
		layer of aggregate over areas that are not full width of the travel lane or shoulder (6' or
		less in width), or the full width of the lane or shoulder but less than 1000 feet in length.
233	+ Fog Seal (UM = SY)	Retain aggregate, enliven surface and/or seal hairline cracks by the application of a thin
255	+ 1 0g 3ear (01vi = 31)	layer of asphaltic material.
235.	+ Microsurfacing (UM = SY)	The application of a polymer modified high performance emulsion coupled with fine
200	ivinorosuriading (OW = OT)	graded aggregate, mineral fillers and special additives in a slurry, to fill ruts or to provide
		a new wearing surface. (Caution: Should not be used to seal cracked pavements.)
		a new wearing surface. (Caution: Should not be used to sear cracked pavements.)
241-	+ Pothole Repair (UM = EA)	The repair of holes with a area less than or equal to one square yard. Charge to
	Tourist Hopain (Sim 251)	Function 213 if greater than one square yard.
245	+ Adding or Widening Pavement (UM = SY)	Widening travel lanes up to two (2) feet or adding shoulders up to four (4) feet to correct
	interning a manning of the state of the stat	a maintenance problem (includes subgrade, base and surfacing, or adding turn lanes to
		improve safety).
252	+ Milling or Planing (UM = SY)	The removal of the pavement surface by planing or milling.
	+ Spot Milling (UM=SY)	The removal of pavement surface by milling using a small milling machine (drum width is
	3 (/	4 feet or less).
265·	+ Treat Bleeding Pavement (UM = SY)	
	+ Edge Repair (UM = LF)	
	E PAVEMENT (Travel Lanes and Shoulders)	
	5 Slab Stabilization/Jacking (UM=SY)	Leveling concrete pavement through the use of hydraulically placed material.
	+ Cleaning and Sealing Joints and Cracks (UM = LF)	Cleaning, filling and sealing of joints in concrete pavement.
	0 Blowouts and Stress Relief (UM=SY)	Repair of blowouts and cutting pavement for stress relief.
	+ Repair Spalling (UM = SY)	Clean and fill spalled areas (not full depth of concrete slab).
	+ Full Depth Removal and Replacement (UM = SY)	The removal and replacement of failed areas for the full depth of the concrete slab.

ODE	TITLE	MAINTENANCE ACTIVITY
	ES AND MISCELLANEOUS SHOULDER MAINTENANCE	
	Reshaping unpaved shoulders. (UM = LF)	Destars and or flevible base aboutdors to original continue. Includes rephaning frontales
		Restore sod or flexible base shoulders to original sections. Includes reshaping frontslop to eliminate low pavement edges along a paved shoulder.
480+	Side Road Approaches, Crossover and Turnouts (UM = SY)	The installation or maintenance of side road approaches, crossovers, historical markers mailbox and litter barrel turnouts, etc.
	Concrete Appurtenance Installation and Maintenance (UM=SY)	The maintenance, installation, or removal of concrete appurtenances which include curbs and/or gutters, raised medians, sidewalks and sound barriers.
495+	Parking Area Maintenance (UM = SY)	Repair of subgrade, base or surface of areas including parking lots, park and ride lots and camping pads.
DADSIDE A	AND OTHER	
511+	Mowing (UM = AC)	Mowing of the right-of-way
	Spot Mowing (UM = HR)	Spot mowing of the right-of-way.
	Illegal Dumpsite Removal and Disposal (UM=CY)	Removal and disposal of debris discarded or deposited in an unauthorized area in the right of way, such as under a bridge, overpass, culvert, etc.
521+	Litter (UM = AC)	Removal and disposal of litter from the entire right-of-way, excluding paved areas, picnic and rest areas.
522+	Street Sweeping (UM = MI)	Routine street sweeping. Units are the actual miles swept regardless of the centerline miles.
523+	Debris (UM=MI)	Routine patrolling to remove and dispose of debris, including dead animals.
	Spot Litter (UM = AC)	Spot removal and disposal of litter, including dead animals, from the right-of-way.
	Adopt-A-Highway (UM = HR)	Installation of posts and signs, materials furnished to groups, personnel and equipment used to assist in removal and disposal of collected litter.
527	Hand Sweeping (UM=SY)	Hand sweeping of riprap, islands, medians, curb & gutter, bullpens, driveways, etc.
	Removal of Graffiti (UM= SF)	Removal of graffiti from fixtures, wingwalls, bridge structures, etc. Not to be used in lieu
330+	Ivernoval of Graniu (OWI- St.)	of Function 733, Maintain Vandalized Signs, Function 731 or 732, Sign Maintenance
531+	Picnic Area Maintenance (Without Restrooms) (UM = HR)	Work performed in maintaining picnic areas, including mowing, litter pickup, emptying litter barrels, paved areas, maintenance of plantings, graffiti removal, etc.
532+	Rest Area Facility Maintenance (UM = HR)	Work performed in janitorial and grounds maintenance, including mowing, litter pickup, emptying litter barrels, maintenance of plantings, cleaning restrooms, cleaning arbors, graffiti removal, minor painting, etc. This item shall also include special maintenance required to repair buildings, repair/replace arbors, picnic tables, fixtures, litter barrels, paved areas, etc. (including maintenance of treatment plants and dump stations).
533+	Rest Area Facility Maintenance through Regional Contracts (UM = HR)	(Maintenance Division Use Only)
535	Maintenance of Specialty Facilities (UM = HR)	All maintenance costs to speciality facilities including border safety inspection facilities (BSIFs), toll booths, service plazas, fences and associated appurtenances. The highway class code will determine the type of facility.
536	Toll Road System Operations	All operating costs for all system toll roads. Maintenance costs should be charged to the appropriate segment 78 function.
538	Pest Control (UM=AC)	Activities related to the use of predatory animal and insect control whether in turf and ornamental sites or on the ROW.
540	Hand Vegetation Control (UM = HR)	Hand cleaning vegetation out of islands, medians, riprap, drainage channels, etc. by chemical, manual or mechanical means.
541+	Chemical Vegetation Control, Edges (UM = AC)	Complete control of vegetation encroaching in pavement edges, shoulders, medians, islands and curbs with herbicides.
542+	Chemical Vegetation Control, Overspray (UM = AC)	Control of undesirable vegetation growth by overspraying the right-of-way including fixtures (i.e. signs, delineator, guardrails, culverts, etc) with herbicides.
544+	Chemical Vegetation Control, Ropewick (UM = AC)	Control of tall vegetation (i.e. Johnson grass) in the right of way with wick applicator.
	Chemical Vegetation Control, Ropewick (Civi – AC) Chemical Vegetation Control, Basal Application (UM = HR)	Control of undesirable brush species in the right of way with a low volume basal bark application.
548+	Seeding, Sodding, Hydromulching and Blanketing (UM = SY)	Seeding, sodding, hydromulching and/or placing soil retention blankets.
551	Landscaping (UM=AC)	The installation or maintenance of landscape plantings and their facilities including
552	Tree and Brush Control (UM=CL)	planter walls, border, sprinkler systems, etc. (excluding picnic and rest areas). The trimming, pruning and disposal of shrubs, vines, and trees (excluding picnic and rest areas).
558	Storm Water Pollution Protection (UM=LF)	Maintenance or Installation of storm water pollution protection plan (SW3P) in accordance with EPA regulation on projects designated by Area Engineers.

	TITLE	MAINTENANCE ACTIVITY
560+	Riprap Installation and Maintenance (UM=SY)	Installation and maintenance of ditch liners, retards, down drains, riprap, flumes, concrete mowing strips, gabions, retaining walls and other erosion protection.
561+	Ditch Maintenance (UM = CY)	Removal and hauling of silt, drift and/or filling eroded areas. Not to be used for work at culverts or bridges. (See Functions 570 and 620.)
562+	Reshaping Ditches (UM = LF)	Reshaping ditches using maintainer and/or gradall, etc. Not to be used for work at culverts and bridges. (See Functions 570 and 620.)
563+	Slope Repair/Stabilization (UM = SY)	Slope repair and/or stabilization. Not to be used for work at culverts and bridges. (See Functions 570 or 620)
570	Culvert and Storm Drain Maintenance (UM=EA)	The repair and maintenance of culverts up to bridge classification (twenty feet measure along centerline of roadway). This work includes silt and debris removal from inlet, storr drains, retention ponds and culverts (except those costs associated with Function 571).
571	Storm Water Pump Station Maintenance (UM=EA)	Repair and maintenance of motors, pumps, generators, wet wells, dry wells, debris screening baskets, buildings, etc., including costs of utility services.
580+	Removal of Illegal Signs on ROW (Temporary, no special handling required.) (UM =EA)	Removal of illegal signs on right-of-way, including disposal and written notices to owners.
581+	Removal of Illegal Signs on ROW (Permanent, special handling required.) (UM = EA)	Removal of illegal signs on right-of-way, including disposal and written notices to owners.
582	Removal of Encroachments, Other than Signs (UM = HR)	Removal of illegal encroachments (other than signs) on the ROW, including disposal ar written notice to owners.
585+	Driveway Installation / Removal and Maintenance (UM = SY)	See access management policy.
591	Utilities and Driveway Inspection (UM = HR)	
593+	Cable Median Barrier (UM=LF)	Installation and maintenance of high tension cable median barrier systems, including the cable, posts and other end treatments.
594+	Concrete Barrier (UM = LF)	Installation, removal and maintenance of concrete barrier, including attached headlight barrier fence.
595+	Guard Fence (UM = LF)	Installation and maintenance of guard fence, M.B.G.F. turn down ends, median barrier and attached headlight barrier fence, including posts, metal beams, etc. (End treatment other than turn down ends see Function 596)
596+	Guardrail End Treatment Systems (UM=EA)	Installation and maintenance of guardrail end treatments systems. (For attenuators other than GETS, see function 725)
597+	Mailboxes, Installation and Maintenance (UM = EA)	
598	Boat Ramp Maintenance (UM = HR)	Work performed in maintaining boat ramps including mowing, litter pick, emptying litter barrels, maintenance of paved and unpaved areas, etc.

DDE	TITLE	IMAINTENANCE ACTIVITY
	ND BRIDGE CHANNELS	
	Bridges, Movable Span (UM = HR)	Operation, routine maintenance and inspection of movable span bridges, (Swing barge,
0101	Diluges, Movable Spail (OM - Till)	lift or turn). Restricted use: Beaumont, Houston, Pharr, and Yoakum District only.
611+	Bridges, Portable (UM=HR)	Installation, removal, maintenance and inspection of portable bridges.
	Bridge Channel Maintenance (UM=CY)	Removing of silt and drift, filling eroded areas, maintenance and repair of fenders, jetties
	,	dikes, riprap and channel maintenance (including easements) except under bridges.
	Bridges, Rail (UM = LF)	Maintenance of bridge rail, posts and post connections to deck, including painting.
645+	Bridges, Joint Maintenance (UM =LF)	Repair of bridge joints including cleaning and sealing.
	Bridges, Joint Replacement (UM =LF)	Replacement of bridge joints.
650+	Bridges, Deck (UM = SF)	Repair to bridge decks.
660+	Bridges, Superstructure, Concrete (UM=SF)	Routine maintenance of concrete components of the bridge superstructure.
665+	Bridges, Superstructure, Steel (UM=SF)	Routine maintenance of the steel components of the bridge superstructure, including bearings, concrete diapraghm and beams.
670+	Bridges, Substructure, Concrete (UM=SF)	Routine maintenance of the concrete components of the bridge substructure including caps, columns, abutments, wingwalls, piling, etc.
675+	Bridges, Substructure, Steel and Timber (UM=SF)	Routine maintenance of the steel or timber components of the bridge substructure including caps, abutments, pile extensions, etc.
680+	Bridges, Painting (UM=SF)	Cleaning and painting of steel superstructure or steel substructure.
	Bridges, Mechanical and Electrical (UM = HR)	Maintenance and repair of the electrical and mechanical components of a bridge.
	Fender Systems (UM=HR)	Installation and maintenance of fender systems.
	PERATIONS	installation and maintenance of female dystems.
	Paint and Bead Striping (UM=LF)	Striping or re-striping lane lines, center lines and edge lines using paint and beads.
	High Performance Striping (UM=LF)	Striping or re-striping lanes lines, centerlines and edge lines using thermoplastic or other high performance materials.
713	Specialty Markings (UM=EA)	Medians, islands and other pavement markings not covered under functions 711 or 712
113	opedaty warkings (ow-L/)	(Including make-ready operations for all stripe alignment, such as spotting, tabs, temporary tape, etc.)
715	Removing Pavement Striping (UM=LF)	Function 715 should be used for all activities associated with the removal or obliteration
	Nemoving Favement Striping (OWI-LI)	of pavement stripes when the stripe is not going to be replaced. Work items could
		include grinding, burning, scraping or covering existing pavement stripes by applying ar asphaltic material.
716	Performance-Based Contract Distribution (UM=LM)	These contracts are set up to pay the contractor a fixed price on a periodic basis regardless of the type of work performed and/or the amount of work performed.
724	Delineators (UM = EA)	Installation, maintenance and/or replacement of damaged or missing delineators and/or
	Domicators (OW - E/I)	posts. This function shall include straightening of posts. Measured by each post and
		each reflector replaced.
	Roadway Access Control (UM=LF)	Installation and maintenance of barriers other than those covered by Functions 594 and
	Roadway Access Contion (OWI-LF)	· ·
		595, designed to control access on highways, including post and cable fences, ROW
	Vehicle Attenuators (UM=EA)	fences and cattle guards. Installation and maintenance of vehicle attenuator, crash cushions, etc. (Includes end
	Verlicle Attenuators (OWI-EA)	treatment devices on guard fence).
7 21 ±	Install or Reinstall Small Signs (UM=EA)	The installation of signs (less than 4' x 4'). Includes the installation of an old sign on a
701.	Install of Relistal official orgins (OWI-EA)	new post or the installation of a new sign on an existing post. Not to be used in lieu of
		Function 733, Maintain Vandalized Signs, Installation of Large Signs Function 732, or
700	Install or Reinstall Large Signs (UM=EA)	Adopt-A-Highway Function 525. The installation of signs (equal to or greater than 4' x 4'). Includes the installation of an
132+	Inistali di Reliistali Large Sigris (UNI-EA)	old sign on a new post or the installation of a new sign on an existing post. Not to be
		used in lieu of Function 733, Maintain Vandalized Signs, Installation of Small Signs
700	Vandalized Ciana (LIM = EA)	Function 731, or Adopt-A-Highway Function 525.
	Vandalized Signs (UM = EA)	Replacement or repair of signs damaged by vandalism.
	Installation and Maintenance of Flashing Beacons (UM=EA)	Installation and maintenance of overhead flashing beacons, pedestal or sign mounted flashing beacons, etc.
742	Illumination (UM=EA)	Installation, maintenance and operation of illumination systems including continuous lighting, safety lighting, and sign illumination
7/10	Installation and Maintenance of Isolated Traffic Signals	Maintenance and operation of isolated traffic signals, diamond interchange signals, etc.
143	(UM=EA)	invaling and operation of isolated traine signals, diamond interchange signals, etc.

CODE	TITLE	MAINTENANCE ACTIVITY
74:	Traffic Management System (UM=CM)	Maintenance and operation of traffic management systems on freeways or non-
		freeways, entrance/exit ramps, motorist information (e.g. changeable message signs,
		highway advisory radio, etc.), surveillance and related communications equipment. (ITS
		Control Center personnel should charge to Segment 70, Detail 0570).
750-	Installation & Removal of Pavement Markers (UM=EA)	Installation and/or removal of traffic buttons or reflective pavement markers.
790	Miscellaneous Traffic Services (UM = HR)	All traffic surveys (including all motor vehicle and pedestrian counts at intersections) and
		directly related locations and other traffic services not covered elsewhere.
799	Traffic Control Plan (UM = HR)	The placement, maintenance and removal of barricades, signs, cones, lights and other
		such devices needed to handle traffic during the maintenance operation.
EXTRAORE	INARY MAINTENANCE	
811	Assistance to Traffic (Snow and Ice) (UM = HR)	Provide assistance to traffic caused by snow and ice conditions on all highways.
		(includes sanding, deicing, clearing, removal, etc.)
830	Hazardous Material Cleanup, Spill or Leaking Storage Tanks	Investigation, testing, cleanup, removal, disposal, and restoration work associated with a
	(UM = HR)	spill or leaking storage tank.
	Hazardous Material Cleanup (Abandoned Materials) (UM =	Investigation, testing, cleanup, removal, disposal, and restoration work associated with
	HR)	abandoned hazardous materials of unknown ownership.